

Filing Receipt

Received - 2023-03-13 11:10:56 AM Control Number - 53456 ItemNumber - 45

DOCKET NO. 53456

APPLICATION OF CSWR-TEXAS	§
UTILITY OPERATING COMPANY, LLC	§ PUBLIC UTILITY COMMISSION
AND LAKE LIMESTONE COVES	§
WATER SYSTEM, INC. FOR SALE,	§ OF TEXAS
TRANSFER, OR MERGER OF	§
FACILITIES AND CERTIFICATE	§
RIGHTS IN LIMESTONE AND	§
ROBERTSON COUNTIES	§

CSWR-TEXAS UTILITY OPERATING COMPANY, LLC'S EVIDENCE OF REAL PROPERTY RECORDING

CSWR-Texas Utility Operating Company, LLC ("CSWR-Texas") hereby files its real property recording pursuant to the Notice of Approval, which was issued in this proceeding on March 7, 2023.

Attached to this pleading as Exhibit A are CSWR-Texas's documents in compliance with the recording requirements of TWC § 13.257(r) and (s) for the areas in Limestone and Robertson Counties affected by the application.

Respectfully submitted,

L. Russell Mitten General Counsel CSWR-Texas Utility Operation Company, LLC 1630 Des Peres Rd., Suite 140 Des Peres, Missouri 63131 (314) 380-8595 (314) 763-4743 (Fax) Vielne & Finke Evan D. Johnson

State Bar No. 24065498

Sidne E. Finke

State Bar No. 24131870

Coffin Renner LLP

1011 W. 31st Street

Austin, Texas 78705

(512) 879-0900

(512) 879-0912 (fax)

evan.johnson@crtxlaw.com

sidne.finke@crtxlaw.com

ATTORNEYS FOR CSWR-TEXAS UTILITY OPERATING COMPANY, LLC

CERTIFICATE OF SERVICE

I hereby certify that on this 13th day of March 2023, a true and correct copy of the foregoing document was served on all parties of record via electronic mail in accordance with the Order Suspending Rules issued in Project No. 50664.

Sidne E. Finke

LIMESTONE COUNTY Kerrie Cobb

200 West State Street Suite 102

Groesbeck, TX 76642 Phone: (254)729-5504

DOCUMENT #: 2023-0000856 RECORDED DATE: 03/10/2023 09:23:35 AM

ERECORDING

OFFICIAL RECORDING COVER PAGE Document Type: AFFIDAVIT Transaction #: 944146 - 1 Doc(s)

Transaction Reference: eSecureFile: 15816656 **Document Reference:** Operator Id: Lede

RETURN TO: (Simplifile) Coffin Renner LLP 1011 W 31st St Austin, TX 78705-2099 (512) 879-0900

Document Page Count: 4

Page 1 of 5

SUBMITTED BY: Coffin Renner LLP 1011 W 31ST ST AUSTIN, TX 78705-2099 (512) 879-0900

DOCUMENT # : 2023-0000856 RECORDED DATE: 03/10/2023 09:23:35 AM

I hereby certify that this document was filed on the date and time stamped hereon by me and was duly recorded in the Official Public Records of Limestone County.



Herie Cobb Kerrie Cobb

Limestone County Clerk

PLEASE DO NOT DETACH

THIS PAGE IS NOW PART OF THIS LEGAL DOCUMENT

NOTE: If document data differs from cover sheet, document data always controls.
*COVER PAGE DOES NOT INCLUDE ALL DATA, PLEASE SEE INDEX AND DOCUMENT AFTER RECORDING FOR ADDITIONAL INFORMATION.

Exhibit A Page 1 of 10

REQUIRED CCN BOUNDARY DESCRIPTION

CSWR-Texas Utility Operating Company, LLC
Water CCN No. 13290
PUC Docket No. 53456

Pursuant to Texas Water Code § 13.257(r) and (s), CSWR-Texas Utility Operating Company, LLC (CSWR-Texas), holder of water Certificate of Convenience and Necessity (CCN) No. 13290, hereby files this Boundary Description for the CSWR-Texas water system, which is located in Limestone and Robertson Counties, Texas.

In accordance with the aforementioned statute, CSWR-Texas affirmatively states that its water service area included in the aforementioned CCN is as follows:

The requested area is located approximately 14 miles southeast of downtown Thornton, Texas, and is generally bounded on the north by Lake Limestone; on the east by Lake Limestone; on the south by Lake Limestone; and on the west by the intersection of County Road 740 and County Road 742.

The requested area includes approximately 576 acres and 424 current customers.

The service area is further depicted in the attached PUC certified map.

Recorded: 03/10/2023 09:23:35 AM

The Boundary Description is being filed on behalf of and at the request and instruction of CSWR-Texas based upon information and belief. CSWR-Texas specifically authorizes the filing of this Boundary Description to comply with Texas Water Code § 13.257(r) and (s) and its associated rules and regulations.

ATTORNEY FOR CSWR-TEXAS
UTILITY OPERATING COMPANY, LLC

By:

Sidne E. Finke

Coffin Renner LLP 1011 W. 31st Street

Austin, Texas 78705

(512) 879-0900

(512) 879-0912 (fax)

LIMESTONE COUNTY, TX

Recorded: 03/10/2023 09:23:35 AM

Document #: 2023-0000856 Exhibit A

Page 3 of 10

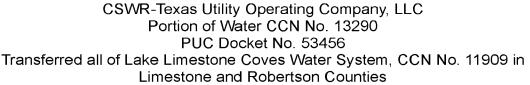
STATE OF TEXAS §
COUNTY OF TRAVIS §

BEFORE ME, the undersigned authority, on this day personally appeared Sidne Finke, attorney for CSWR-Texas Utility Operating Company, LLC known to me to be the person whose name is subscribed to the Required CCN Boundary Description in Docket No. 53456, and acknowledged that he executed the same for the purposes therein described.

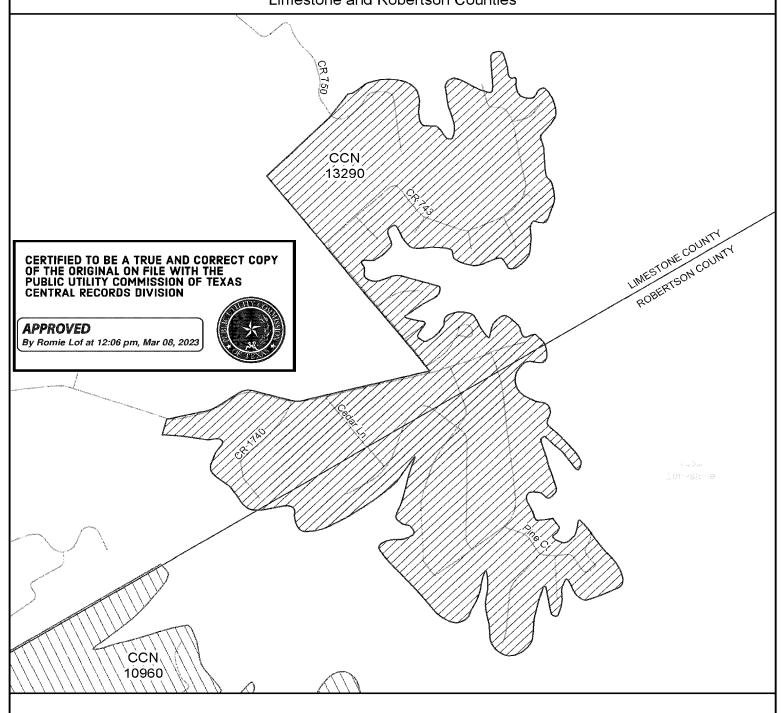
SUBSCRIBED AND SWORN to before me on this 9 day of Murch 2023

Notary Public in and for the State of Texas





Recorded: 03/10/2023 09:23:35 AM



Water CCN

13290 - CSWR-Texas Utility Operating Company LLC



10960 - Robertson County WSC

Public Utility Commission of Texas 1701 N. Congress Ave Austin, TX 78701

700 1,400

> Map by: Komal Patel Date: January 27, 2023 Project: 53456CSWR.mxd



Recorded: 03/10/2023 09:23:35 AM

Public Utility Commission of Texas

By These Presents Be It Known To All That

CSWR-Texas Utility Operating Company, LLC

having obtained certification to provide water utility service for the convenience and necessity of the public, and it having been determined by this Commission that the public convenience and necessity would in fact be advanced by the provision of such service, CSWR-Texas Utility Operating Company, LLC is entitled to this

Certificate of Convenience and Necessity No. 13290

to provide continuous and adequate water utility service to that service area or those service areas in Angelina, Aransas, Austin, Burleson, Burnet, Calhoun, Camp, Denton, Ellis, Erath, Guadalupe, Harris, Hays, Hidalgo, Hood, Jackson, Kerr, Limestone, Llano, Lubbock, McCulloch, Montague, Montgomery, Navarro, Orange, Parker, Polk, Robertson, Sabine, San Augustine, Victoria, Wilson, and Wood counties as by final Order or Orders duly entered by this Commission, which Order or Orders resulting from Docket No. 53456 are on file at the Commission offices in Austin, Texas; and are matters of official record available for public inspection; and be it known further that these presents do evidence the authority and the duty of the CSWR-Texas Utility Operating Company, LLC to provide such utility service in accordance with the laws of this State and Rules of this Commission, subject only to any power and responsibility of this Commission to revoke or amend this Certificate in whole or in part upon a subsequent showing that the public convenience and necessity would be better served thereby.

CERTIFIED TO BE A TRUE AND CORRECT COPY
OF THE ORIGINAL ON FILE WITH THE
PUBLIC UTILITY COMMISSION OF TEXAS
CENTRAL RECORDS DIVISION

APPROVED

By Romie Lof at 12:07 pm, Mar 08, 2023



Exhibit A Page 6 of 10

Robertson County

Stephanie M. Sanders Robertson County Clerk Franklin, Texas

Document Number: 2023-20230854

Recorded As : EREC-RECORDINGS

Recorded On: March 10, 2023 Recorded At: 08:21:04 am

Number of Pages: 5

Book-VI/Pg: Bk-OR VI-1523 Pg-57

Recording Fee: \$38.00

Parties:

Direct-Indirect-

Receipt Number: 141392

Processed By: Maxine Lattimore

THIS PAGE IS PART OF THE INSTRUMENT



STATE OF TEXAS

COUNTY OF ROBERTSON

I hereby certify that this instrument was filed on the date and time stamped hereon by me and was duly recorded in the volume and page of the Official Public records of Robertson County, Texas

REQUIRED CCN BOUNDARY DESCRIPTION

CSWR-Texas Utility Operating Company, LLC Water CCN No. 13290 PUC Docket No. 53456

Pursuant to Texas Water Code § 13.257(r) and (s), CSWR-Texas Utility Operating Company, LLC (CSWR-Texas), holder of water Certificate of Convenience and Necessity (CCN) No. 13290, hereby files this Boundary Description for the CSWR-Texas water system, which is located in Limestone and Robertson Counties, Texas.

In accordance with the aforementioned statute, CSWR-Texas affirmatively states that its water service area included in the aforementioned CCN is as follows:

The requested area is located approximately 14 miles southeast of downtown Thornton, Texas, and is generally bounded on the north by Lake Limestone; on the east by Lake Limestone; on the south by Lake Limestone; and on the west by the intersection of County Road 740 and County Road 742.

The requested area includes approximately 576 acres and 424 current customers.

The service area is further depicted in the attached PUC certified map.

The Boundary Description is being filed on behalf of and at the request and instruction of CSWR-Texas based upon information and belief. CSWR-Texas specifically authorizes the filing of this Boundary Description to comply with Texas Water Code § 13.257(r) and (s) and its associated rules and regulations.

ATTORNEY FOR CSWR-TEXAS
UTILITY OPERATING COMPANY, LLC

By:

Sidne E. Finke

Coffin Renner LLP 1011 W. 31st Street

Austin, Texas 78705

(512) 879-0900

(512) 879-0912 (fax)

STATE OF TEXAS
COUNTY OF TRAVIS

BEFORE ME, the undersigned authority, on this day personally appeared Sidne Finke, attorney for CSWR-Texas Utility Operating Company, LLC known to me to be the person whose name is subscribed to the Required CCN Boundary Description in Docket No. 53456, and acknowledged that he executed the same for the purposes therein described.

SUBSCRIBED AND SWORN to before me on this 9 day of March 20

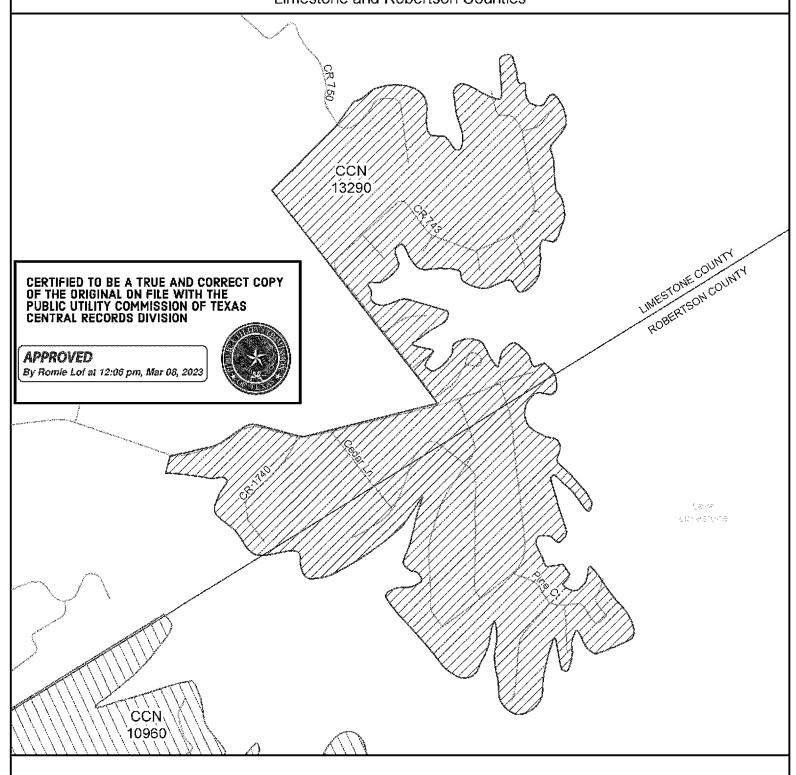
Notary Public in and for the State of Texas



Exhibit A Page 9 of 10

CSWR-Texas Utility Operating Company, LLC Portion of Water CCN No. 13290 PUC Docket No. 53456

Transferred all of Lake Limestone Coves Water System, CCN No. 11909 in Limestone and Robertson Counties



Water CCN

13290 - CSWR-Texas Utility Operating Company LLC



10960 - Robertson County WSC



Map by: Komal Patel Date: January 27, 2023 Project: 53456CSWR.mxd

1,400



Public Utility Commission of Texas

By These Presents Be It Known To All That

CSWR-Texas Utility Operating Company, LLC

having obtained certification to provide water utility service for the convenience and necessity of the public, and it having been determined by this Commission that the public convenience and necessity would in fact be advanced by the provision of such service, CSWR-Texas Utility Operating Company, LLC is entitled to this

Certificate of Convenience and Necessity No. 13290

to provide continuous and adequate water utility service to that service area or those service areas in Angelina, Aransas, Austin, Burleson, Burnet, Calhoun, Camp, Denton, Ellis, Erath, Guadalupe, Harris, Hays, Hidalgo, Hood, Jackson, Kerr, Limestone, Llano, Lubbock, McCulloch, Montague, Montgomery, Navarro, Orange, Parker, Polk, Robertson, Sabine, San Augustine, Victoria, Wilson, and Wood counties as by final Order or Orders duly entered by this Commission, which Order or Orders resulting from Docket No. 53456 are on file at the Commission offices in Austin, Texas; and are matters of official record available for public inspection; and be it known further that these presents do evidence the authority and the duty of the CSWR-Texas Utility Operating Company, LLC to provide such utility service in accordance with the laws of this State and Rules of this Commission, subject only to any power and responsibility of this Commission to revoke or amend this Certificate in whole or in part upon a subsequent showing that the public convenience and necessity would be better served thereby.

CERTIFIED TO BE A TRUE AND CORRECT COPY OF THE ORIGINAL ON FILE WITH THE PUBLIC UTILITY COMMISSION OF TEXAS CENTRAL RECORDS DIVISION

APPROVED

By Romie Lof at 12:07 pm, Mar 08, 2023

