

City of Celina, Texas Tax & Waterworks & Sewer System (Ltd Pledge) Rev Certificates of Obligation, Series 2016 (W&S) Callable on 9/1/2026 @ par WATER & SEWER PORTION

Ne	Total			Period
Debt Service	Debt Service	Interest	Principal	Ending
181,881.20	181,881.20	181,881.20		09/30/2017
181,856.26	181,856.26	171,856.26	10,000	09/30/2018
186,556.26	186,556.26	171,556.26	15,000	09/30/2019
186,106.26	186,106.26	171,106.26	15,000	09/30/2020
180,656.26	180,656.26	170,656.26	10,000	09/30/2021
185,256.26	185,256.26	170,256.26	15,000	09/30/2022
184,656.20	184,656.26	169,656.26	15,000	09/30/2023
399,056.26	399,056.26	169,056.26	230,000	09/30/2024
564,856.26	564,856.26	159,856.26	405,000	09/30/2025
563,656.26	563,656.26	143,656.26	420,000	09/30/2026
566,856.26	566,856.26	126,856.26	440,000	09/30/2027
568,056.26	568,056.26	118,056.26	450,000	09/30/2028
568,493.70	568,493.76	108,493.76	460,000	09/30/2029
563,143.70	563,143.76	98,143.76	465,000	09/30/2030
567,100.00	567,100.00	87,100.00	480,000	09/30/2031
565,100.00	565,100.00	75,100.00	490,000	09/30/2032
562,850.00	562,850.00	62,850.00	500,000	09/30/2033
562,850.00	562,850.00	47,850.00	515,000	09/30/2034
567,400.00	567,400.00	32,400.00	535,000	09/30/2035
561,350.00	561,350.00	16,350.00	545,000	09/30/2036
8,467,737.58	8,467,737.58	2,452,737.58	6,015,000	a managangangan an apampunan mananan mananan panjungan a mananan manan mananan manan manan manan manan manan mananan manan manan manan manan manan manan manan manan m



City of Celina, Texas Tax & Waterworks & Sewer System (Ltd Pledge) Rev Certificates of Obligation, Series 2016 (W&S) Callable on 9/1/2026 @ par WATER & SEWER PORTION

m			Total	Net	Annua
Date	Principal	Interest	Debt Service	Debt Service	Net D/9
03/01/2017		95,953.07	95,953.07	95,953.07	
09/01/2017		85,928.13	85,928.13	85,928.13	
09/30/2017					181,881.20
03/01/2018		85,928.13	85,928.13	85,928.13	
09/01/2018	10,000	85,928.13	95,928.13	95,928.13	
09/30/2018					181,856.20
03/01/2019		85,778.13	85,778.13	85,778.13	
09/01/2019	15,000	85,778.13	100,778.13	100,778.13	
09/30/2019					186,556.26
03/01/2020		85,553.13	85,553.13	85,553.13	
09/01/2020	15,000	85,553.13	100,553.13	100,553.13	
09/30/2020					186,106.26
03/01/2021		85,328.13	85,328.13	85,328.13	
09/01/2021	10,000	85,328.13	95,328.13	95,328.13	
09/30/2021		•	•	,	180,656.26
03/01/2022		85,128.13	85,128.13	85,128.13	·
09/01/2022	15,000	85,128.13	100,128.13	100,128.13	
09/30/2022			,	,	185,256.20
03/01/2023		84,828.13	84,828.13	84,828.13	
09/01/2023	15,000	84,828.13	99,828.13	99,828.13	
09/30/2023	,	,	,	55,0110.00	184,656.20
03/01/2024		84,528.13	84,528.13	84,528.13	20 1,030.21
09/01/2024	230,000	84,528.13	314,528.13	314,528.13	
09/30/2024	200,000	0-1,52-0.25	014,020.20	014,520.25	399,056.20
03/01/2025		79,928.13	79,928.13	79,928.13	333,030.2
09/01/2025	405,000	79,928.13	484,928.13	484,928.13	
09/30/2025	403,000	15,520.15	707,520.15	404,320.13	564,856.20
03/01/2026		71,828.13	71,828.13	71,828.13	50-,050.2.
09/01/2026	420,000	71,828.13	491,828.13	491,828.13	
09/30/2026	420,000	71,020.13	431,020.13	431,0E0.13	563,656.20
03/01/2027		63,428.13	63,428.13	63,428.13	303,030.20
09/01/2027	440,000	63,428.13	503,428.13	503,428.13	
09/30/2027	440,000	03,420.13	303,428.13	303,420.13	566,856.20
03/01/2028		59,028.13	59,028.13	59,028.13	300,030.20
09/01/2028	450,000	59,028.13	509,028.13	509,028.13	
09/30/2028	430,000	39,020.13	309,020.13	303,028.13	569 DEC 24
• •		E4 346 88	F4 345 88	F4 345 44	568,056.20
03/01/2029 09/01/2029	460.000	54,246.88	54,246.88	54,246.88	
09/30/2029	460,000	54,246.88	514,246.88	514,246.88	CC0 402 7
03/01/2030		40.071.00	40.071.00	40 071 48	568,493.70
09/01/2030	46E 000	49,071.88	49,071.88	49,071.88	
09/30/2030	465,000	49,071.88	514,071.88	514,071.88	563,143.70
03/01/2031		43,550.00	43,550.00	43,550.00	303,143.7
09/01/2031	480,000	•		-	
09/30/2031 09/30/2031	480,000	43,550.00	523,550.00	523,550.00	F 67 100 0
03/01/2032		27 550 00	37,550.00	27 550 00	567,100.0
	400.000	37,550.00		37,550.00	
09/01/2032	490,000	37,550.00	527,550.00	527,550.00	CET 100 0
09/30/2032		21 425 00	21 425 00	31 495 00	565,100.0
03/01/2033	E00 000	31,425.00	31,425.00	31,425.00	
09/01/2033	500,000	31,425.00	531,425.00	531,425.00	563 BED 00
09/30/2033		33 035 00	22 025 00	22 645 64	562,850.0
03/01/2034	F4F 444	23,925.00	23,925.00	23,925.00	
09/01/2034	515,000	23,925.00	538,925.00	538,925.00	
09/30/2034			4.0		562,850.0
03/01/2035		16,200.00	16,200.00	16,200.00	
09/01/2035	535,000	16,200.00	551,200.00	551,200.00	



City of Celina, Texas Tax & Waterworks & Sewer System (Ltd Pledge) Rev Certificates of Obligation, Series 2016 (W&S) Callable on 9/1/2026 @ par WATER & SEWER PORTION

Annual Net D/S	Net Debt Service	Total Debt Service	Interest	Principal	Date
567,400.00			· · · · · · · · · · · · · · · · · · ·		09/30/2035
	8,175.00	8,175.00	8,175.00		03/01/2036
	553,175.00	553,175.00	8,175.00	545,000	09/01/2036
561,350.00					09/30/2036
8,467,737.58	8,467,737.58	8,467,737.58	2,452,737.58	6,015,000	



City of Celina, Texas Tax & Waterworks & Sewer System (Ltd Pledge) Rev Certificates of Obligation, Series 2017 (W&S) Callable on 9/1/2027 @ par WATER & SEWER PORTION

Period Ending	Principal	Interest	Total Debt Service	Net Debt Service
09/30/2018	180,000	150,013.65	330,013.65	330,013.65
09/30/2019	190,000	146,706.26	336,706.26	336,706.26
09/30/2020	200,000	140,531.26	340,531.26	340,531.26
09/30/2021	205,000	134,031.26	339,031.26	339,031.26
09/30/2022	210,000	127,368.76	337,368.76	337,368.76
09/30/2023	215,000	121,068.76	336,068.76	336,068.76
09/30/2024	225,000	114,618.76	339,618.76	339,618.76
09/30/2025	230,000	107,868.76	337,868.76	337,868.76
09/30/2026	240,000	100,968.76	340,968.76	340,968.76
09/30/2027	245,000	93,768.76	338,768.76	338,768.76
09/30/2028	255,000	88,256.26	343,256.26	343,256.26
09/30/2029	265,000	81,881.26	346,881.26	346,881.26
09/30/2030	270,000	73,931.26	343,931.26	343,931.26
09/30/2031	280,000	65,831.26	345,831.26	345,831.26
09/30/2032	290,000	57,431.26	347,431.26	347,431.26
09/30/2033	300,000	48,731.26	348,731.26	348,731.26
09/30/2034	310,000	39,731.26	349,731.26	349,731.26
09/30/2035	320,000	30,431.26	350,431.26	350,431.26
09/30/2036	335,000	20,831.26	355,831.26	355,831.26
09/30/2037	345,000	10,781.26	355,781.26	355,781.26
	5,110,000	1,754,782.59	6,864,782.59	6,864,782.59



City of Celina, Texas Tax & Waterworks & Sewer System (Ltd Pledge) Rev Certificates of Obligation, Series 2017 (W&S) Callable on 9/1/2027 @ par WATER & SEWER PORTION

Annua	Net	Total	ter :		
Net D/	Debt Service	Debt Service	Interest	Principal	Date
	73,735.52	73,735.52	73,735,52		03/01/2018
	256,278.13	256,278.13	76,278.13	180,000	09/01/2018
330,013.6	•	,			09/30/2018
	73,353.13	73,353.13	73,353.13		03/01/2019
	263,353.13	263,353.13	73,353.13	190,000	09/01/2019
336,706.2	,			,	09/30/2019
,	70,265.63	70,265.63	70,265.63		03/01/2020
	270,265.63	270,265.63	70,265.63	200,000	09/01/2020
340,531.2	•				09/30/2020
	67,015.63	67,015.63	67,015.63		03/01/2021
	272,015.63	272,015.63	67,015.63	205,000	09/01/2021
339,031.2	•	•	•	•	09/30/2021
	63,684.38	63,684.38	63,684.38		03/01/2022
	273,684.38	273,684.38	63,684.38	210,000	09/01/2022
337,368.7	,		,	,	09/30/2022
	60,534.38	60,534.38	60,534.38		03/01/2023
	275,534.38	275,534.38	60,534.38	215,000	09/01/2023
336,068.7	2,0,20,1100		33,5555		09/30/2023
555,555	57,309.38	57,309.38	57,309.38		03/01/2024
	282,309.38	282,309.38	57,309.38	225,000	09/01/2024
339,618.7	,	,	01,000.00		09/30/2024
555,555	53,934.38	53,934.38	53,934.38		03/01/2025
	283,934.38	283,934.38	53,934.38	230,000	09/01/2025
337,868.7	200,00	200,00	30,30		09/30/2025
20.,000	50,484.38	50,484.38	50,484,38		03/01/2026
	290,484.38	290,484.38	50,484.38	240,000	09/01/2026
340,968.7	300,101100		50,101100	_ 10,000	09/30/2026
- 10,2 - 21.	46,884.38	46,884.38	46,884.38		03/01/2027
	291,884.38	291,884.38	46,884.38	245,000	09/01/2027
338,768.7	,		,,,,,,,,,,,,,,,,,,,,,,,,,,,,,,,,,,,,,,,	2.0,000	09/30/2027
,	44,128.13	44,128.13	44,128.13		03/01/2028
	299,128.13	299,128.13	44,128.13	255,000	09/01/2028
343,256.2	-55,1-0.15	233,220.23	**/120/23	200,000	09/30/2028
0.0,200.2	40,940.63	40,940.63	40,940.63		03/01/2029
	305,940.63	305,940.63	40,940.63	265,000	09/01/2029
346,881.2	555,5 15155	555,5 15.65	10,5 10.05	203,000	09/30/2029
0.0,00=	36,965.63	36,965.63	36,965.63		03/01/2030
	306,965.63	306,965.63	36,965.63	270,000	09/01/2030
343,931.2	300,303.03	300,303.03	30,303.03	2,0,000	09/30/2030
2-3,322	32,915.63	32,915.63	32,915.63		03/01/2031
	312,915.63	312,915.63	32,915.63	280,000	09/01/2031
345,831.2	514,515,55	511,5121.00	02,723,03	200,000	09/30/2031
545,552.12	28,715.63	28,715.63	28,715.63		03/01/2032
	318,715.63	318,715.63	28,715.63	290,000	09/01/2032
347,431.2	310,7 13.00	310,713.03	20,715.05	2.50,000	09/30/2032
547,45212	24,365.63	24,365.63	24,365.63		03/01/2033
	324,365.63	324,365.63	24,365.63	300,000	09/01/2033
348,731.2	324,303.03	324,303.03	24,303.03	300,000	09/30/2033
3-0,131.6	19,865.63	19,865.63	19,865.63		03/01/2034
	329,865.63	329,865.63	19,865.63	310,000	03/01/2034 09/01/2034
349,731.2	363,803.03	323,003.03	13,003.03	310,000	09/30/2034 09/30/2034
373,131.4	15,215.63	15 215 62	15 215 62		
	335,215.63	15,215.63 335,215.63	15,215.63 15,215.63	320,000	03/01/2035 09/01/2035
250 421 3	333,613.03	333,213.03	15,215.63	320,000	• •
350,431.2	10 415 62	10 415 62	10.415.63		09/30/2035
	10,415.63	10,415.63	10,415.63	325 000	03/01/2036
	345,415.63	345,415.63	10,415.63	335,000	09/01/2036



City of Celina, Texas Tax & Waterworks & Sewer System (Ltd Pledge) Rev Certificates of Obligation, Series 2017 (W&S) Callable on 9/1/2027 @ par WATER & SEWER PORTION

Date	Principal	Interest	Total Debt Service	Net Debt Service	Annual Net D/S
09/30/2036	and the second s		Wildfill Wile is unrecommended distribution properties on the C	and the second s	355,831.26
03/01/2037		5,390.63	5,390.63	5,390.63	-
09/01/2037	345,000	5,390.63	350,390.63	350,390.63	
09/30/2037					355,781.26
**************************************	5,110,000	1,754,782.59	6,864,782.59	6,864,782.59	6,864,782.59



Total


Description				
Tax and Weterworks and		5	4,740,614	•
Sewer Sytem Revenue, Certificates		•	4,740,814	
of Obligation, ' · · · · '				
Use of Funds				
+1 100 140 100 100			**30 =	Water
City Hall Purchase		\$	1,339 614	
United Methodist Church Purchase		5	1,450,000	
County Roads RoW Parchases		5	500,049	Streets
Common Boundary - B Maintenack	٠	4	gge non	Streets
Fire Department Apparatus		\$	331,000 4,740,614	
	Total	,	4,740,614	
Cast of Issuance		5	107,255	
cost by isodance		-	101,133	
General Obligation Refunding Bond		5	4,295,221	•
v 44 Mg		•	.,,	
2,4102.0		5	1 16,52	
Series St. Ser			12) 25;	
Other Projects		\$	108,339	
	Total	\$	2,894,709	
Cost of Issuance			11 651	
Cost of Issuance		\$	2,194	
	_			
Tax and Waterworks and		5	5,397,749	
Sewer Sytem Revenue, Certificates		,	3,337,749	
of Obligation, 5 / 3				
or congadon,				
Att So, mr 15 1 Min.			2000171	Water
Soft Scote - 1 complete in agricultur	15		***	Sewer
Esterio , dona		\$	\$1,019	Water
Fire Station		\$	1,134,886	
Police, Parks, Streets Equipment		\$	504,686	
Ash Stepet		\$	1,425 000	Streets
	Total	\$	5,397,749	
		s		
Tax and Waterworks and		\$	1,600,000	
Sewer Sytem Revenue, Certificates of Obligation,				
or congenous,				
6 14 & Seyenr (run			116313	Sewer
F*17 85 + 11		5	1,597)	Water
	Total	\$	1,600,000	
Cost of Issuance		s	45,000	
Tax and Waterworks and		\$	17,000,000	
Sewer Sytem Revenue, Certificates				
of Obligation, ** **				
in Ass. 1 w		s	10,273,590	Sawer
Physical Company		\$	4,226,410	
Public Works Building Purchase		Š	1,800,000	
Soad Rehab W Back Halls			700 000	Streets
	Total	\$	17,000,000	-
Cost of Issuance		\$	215,97\$	
				•
Tax and Waterworks and		\$	9,584,000	
Sewer Sytem Revenue, Certificates				
of Obligation, ' '				
c. Stretche as no record of any		;	1.1.51	Water
hydrogia, and it against. I must be specified to		΄.	garigir Teorita	water Sever
Other projects not W/S		\$		No Street
Other projects not 1473	Total	\$	9,584,000	
Cost of Issuance		Ş	415,000	
		*	,,,,,,	

CO and GO Bond Issues

Description	Total Issue Amount		
Tax and Waterworks and Sewer Sytem Revenue, Certificates	\$	401,588 78	
of Obligation,			
C/ 3/1			
***		•	
Tax and Waterworks and	\$	986,702 50	
Sewer Sytem Revenue, Certificates			
of Obligation, Pr. 45 25 1			
	\$	651,223 65	
4	s	325.611 83	

2011 no water or sewer projects

		Total	
Description	Issue Amount		
Tax and Waterworks and	\$	9,425,000	
Sewer Sytem Revenue, Certificates			
of Obligation,			
· 6			
Kataron 1,1	e	25,9%	
is true s		1 4 , 15	
7317 Street Improvments		1,350 990	Street
Postgra CR83/Ownshy		340 650	Streets
GIS Database Support		70,000	
Fire Equipment and Fire Station Desig	n	\$35,000	
Buildings & Structures		583,000	
Vehicles and Large Equipment	\$	1,037,000	
Park Design		400,000	_
	Total \$	9,425,000	
Projected Issuance	Costs	400,000	



AMENDED AND RESTATED DEVELOPMENT AGREEMENT

This Amended and Restated Development Agreement (this "Agreement") is by and between (i) the CITY OF CELINA, TEXAS, a general law city located in Collin County, Texas (the "City"), (ii) Forestar/RPG Land Company LLC ("RPG"), (iii) Lucas Celina 209, Ltd., A Texas limited partnership (the "East Commercial Property Owner"), and (iv) Central Frisco, Ltd., A Texas limited partnership (the "West Commercial Property Owner") and is made and entered into effective as of the date signed by the Mayor of the City (the "Effective Date"). The parties are sometimes individually referred to as a "Party" and collectively as the "Parties."

RECITALS

WHEREAS, RPG holds fee simple title to approximately 769 acres of land described by metes and bounds on the attached Exhibit A and depicted on the attached Exhibit A-1 (the "RPG Property"); and

WHEREAS, the RPG Property is located within the extraterritorial jurisdiction ("ETJ") of the City and not within the ETJ or corporate limits of any other city or town, and

WHEREAS, the East Commercial Property Owner holds fee simple title to approximately 209 acres of land described by metes and bounds on the attached Exhibit B and depicted on the attached Exhibit B-1 (the "East Commercial Property"); and

WHEREAS, the West Commercial Property Owner holds fee simple title to approximately 103 acres of land described by metes and bounds on the attached Exhibit C and depicted on the attached Exhibit C-1 (the "West Commercial Property", collectively, the East Commercial Property and the West Commercial Property being referred to as the "Commercial Property"; and collectively, the Commercial Property and the RPG Property being referred to as the "Property"); and

WHEREAS, the Commercial Property is located within the ETJ of the City and not within the ETJ or corporate limits of any other city or town; and

WHEREAS, the Light family trust holds fee simple title to approximately 66 acres of land described by metes and bounds on the attached Exhibit D and depicted on the attached Exhibit D-1 (the "Trust Property"); and

WHEREAS, the Trust Property is located within the ETJ of the City and not within the ETJ or corporate limits of any other city or town; and

WHEREAS, the City has entered into that certain "City-County Plat Approval Agreement (Exclusive City Control)" with Collin County, Texas dated March 25, 2002 (the "Interlocal Agreement"); and

WHEREAS, the Interlocal Agreement has not been amended; and

WHEREAS, the Interlocal Agreement provides that the City is granted exclusive jurisdiction to regulate all subdivision plats and approve all related permits in the City's ETJ in accordance with Chapter 212, Texas Local Government Code, the City's adopted Subdivision Regulations, or other applicable codes and ordinances of the City and that Collin County shall not exercise any of such functions within the City's ETJ; and

WHEREAS, the Interlocal Agreement provides that the Subdivision Regulations of the City are established as a consolidated and consistent set of regulations related to plats and subdivisions of land as authorized by Chapter 212 and Chapter 232, Texas Local Government Code, and will be enforced by the City within its ETJ; and

WHEREAS, on April 1, 2003, 14875 PARTNERS, LTD. ("14875"), a predecessor in interest to RPG, petitioned the Texas Commission on Environmental Quality (the "TCEQ") for the creation of Collin County Municipal Utility District No. 1 ("MUD 1") and the City opposed the petition; and

WHEREAS, 14875 obtained approval of a preliminary plat covering 511.2 acres of the RPG Property from the Commissioner Court of Collin County, Texas, on May 10, 2004 because at the time the preliminary plat was filed, the 511.2 acres was located outside of the City's ETJ; and

WHEREAS, the City agreed to (i) drop its opposition to the creation of MUD 1 and consent to the creation of MUD 1, and (ii) consent to the inclusion of the remainder of the Residential Property into MUD 1 in return for certain agreements of 14875 relative to the Property; and

WHEREAS, as part of the settlement of the dispute between the City and 14875, the City and 14875 entered into that certain Development Agreement effective August 23, 2004 that included the Property, which Development Agreement was recorded in the deed records of Collin County, Texas on April 25, 2005, under file number 2005-0053154 (the "2004 Development Agreement"); and

WHEREAS, by Order dated February 24, 2005, the TCEQ created MUD 1 encompassing a portion of the RPG Property; and

WHEREAS, by Order dated March 18, 2005, the Board of Directors of MUD 1 annexed into the boundaries of MUD 1 the remainder of the RPG Property; and

WHEREAS, the City has consented to the creation of MUD 1 by the TCEQ and to the annexation into MUD 1 of the remainder of the RPG Property; and

WHEREAS, the RPG Property is located wholly within the boundaries of MUD 1; and

WHEREAS, no portion of the Commercial Property is located within or will be annexed into the boundaries of MUD 1; and

WHEREAS, no portion of the Trust Property is located within the boundaries of MUD 1; and

Page 2

March 12, 2007 Execution Final 016231.00010-1014072.015

WHEREAS, the City and RPG will not oppose the efforts of MUD 1, either through the Texas Legislature or through petitioning the TCEQ, to acquire powers granted to the district for the construction and maintenance of roads; and

WHEREAS, the Property and the Trust Property are all located within the City's water and wastewater service area, as shown by Certificates of Convenience and Necessity Nos. 12667 and 20764 (collectively, the "CCNs"); and

WHEREAS, the City and Upper Trinity Regional Water District ("Upper Trinity") entered into that certain Regional Wastewater Treatment Services Contract dated December 7, 2006 (the "Upper Trinity Contract"); and

WHEREAS, pursuant to the terms of the Upper Trinity Contract, Upper Trinity shall provide to the City wholesale wastewater treatment services for wastewater collected by the City within the City's wastewater service area; and

WHEREAS, 14875, The Carolina Development Company, Inc. ("Carolina"), and the City entered into that certain "Memorandum of Understanding" effective as of May 1, 2006 (the "Memorandum") wherein the parties to the Memorandum resolved their dispute with respect to the then-pending application by 14875 with the TCEQ of a Texas Pollutant Discharge Elimination System Permit (the "TPDES Permit") to discharge treated wastewater at a location within Collin County, Texas and at a point within the service area of the City based on the City's wastewater Certificate of Convenience and Necessity referenced above; and

WHEREAS, pursuant to the terms of the Memorandum, 14875, Carolina, and the City entered into that certain First Amendment to Development Agreement effective August 24, 2006 (as amended, the "Amended 2004 Development Agreement"); and

WHEREAS, the TPDES Permit was issued to 14875 by the TCEQ on October 27, 2006, and assigned TPDES Permit Number WQ0014516001; and

WHEREAS, the TPDES Permit expires at midnight, October 1, 2011; and

WHEREAS, 14875 will assign the TPDES Permit to RPG; and

WHEREAS, pursuant to the terms of each document, MUD 1 executed written consents to the 2004 Development Agreement, the Memorandum, and the Amended 2004 Development Agreement; and

WHEREAS, the Parties desire to replace, in their entirety, the 2004 Development Agreement, the Memorandum, and the Amended 2004 Development Agreement with this Agreement.

NOW THEREFORE, for and in consideration of these premises and of the mutual promises, obligations, covenants and benefits herein contained, the Parties contract and agree as follows:



- 1.1 <u>Definitions</u>. The following capitalized words and phrases when used in this Agreement shall have the following meanings:
 - (a) "Assets" shall mean all assets of MUD 1, including but not limited to: (i) all rights, title and interests of MUD 1 in and to the Facilities, (ii) any Bonds of MUD 1 which are authorized but have not been issued by MUD 1, (iii) all rights and powers of MUD 1 under any agreements or commitments with any persons or entities pertaining to the financing, construction or operation of all or any portion of the Facilities and/or the operations of MUD 1, and (iv) all books, records, files, documents, permits, funds and other materials or property of MUD 1.
 - (b) "Bonds" shall mean MUD 1's bonds, notes or other evidences of indebtedness issued from time to time for the purpose of financing the costs of acquiring, constructing, purchasing, operating, repairing, improving or extending the Facilities, whether payable from ad valorem taxes, cash flow from operations, the proceeds of one or more future bond issues or otherwise, and including any bonds, notes or similar obligations issued to refund such bonds.

(c)

- "Construction Costs" shall mean all costs related to the development and construction of the Facilities that are eligible to be financed by MUD 1 pursuant to the laws of the State of Texas and the then current Rules, including any impact fees paid to receive water and sanitary sewer service.
- (d) "Critical Development Date" shall mean the date on which a "notice to proceed" has been given under any contract for the construction of water, sanitary sewer, roads, or drainage Facilities for the first residential subdivision within the RPG Property. The Critical Development Date shall not occur prior to the later to occur of (1) the first anniversary of Effective Date of this Agreement or (2) the time that the City has approved construction plans for all of the water, sanitary sewer, roads, and drainage to serve the first residential subdivision within MUD 1 (which approval date for purposes of calculating the Critical Development Date shall not be more than 60 days after the construction plans are submitted to the City).
- (e) "Facilities" shall mean and include those portions of any water supply and distribution system, any sanitary sewer collection and treatment system, any storm water and drainage facilities, and any road, street, or transportation system designed and constructed either inside or outside of MUD 1 by RPG or MUD 1 to serve property within MUD 1.
- (f) "Land Plan" shall mean the land plan of approximately 769 acres within MUD 1 attached hereto as Exhibit E. If MUD 1 annexes additional property into MUD 1, the Land Plan will be updated which update shall include a proportional increase in the residential lots permitted within MUD 1. The updated Land Plan shall be

- substituted for the Land Plan contained on Exhibit E, and this Agreement shall be deemed amended by such substitution.
- (g) "Obligations" shall mean: (i) all outstanding Bonds of MUD 1, (ii) all other debts, liabilities and obligations of MUD 1 (including, but not limited to, contractual agreements between MUD 1 and RPG and/or future owners of portions of property within MUD 1) to or for the benefit of any persons or entities relating to the financing, construction or operation of all or any portion of the Facilities or the operations of MUD 1, and (iii) all functions performed and services rendered by MUD 1, for and to the owners of property within MUD 1 and the customers of the Facilities.
- (h) "Rules" shall mean the applicable rules and regulations of the TCEQ.
- (i) "Sewer Facilities" shall mean those sewer Facilities and other sewer facilities designed and constructed to serve property other than the RPG Property described and depicted on Exhibit F.
- (j) "TCEO" shall mean the Texas Commission on Environmental Quality or its successors.
- (k) "Water Facilities" shall mean those water Facilities and other water facilities designed and constructed to serve property other than the RPG Property which Water Facilities include the Phase One Water Facilities and the Phase Two Water Facilities described and depicted on Exhibit G.
- Recitals. The Recitals set forth in this Agreement are true and correct, are binding upon the Parties, and form the basis upon which the Parties entered into this Agreement.

OBLIGATIONS/ACTIONS OF PROPERTY OWNERS

- Applicable Regulations. Unless otherwise approved in writing by the owner of any portion of the Property being developed under this Agreement, the Property shall be developed in accordance with the regulations set forth in this section (the "Applicable Regulations"). In the event of any conflict or inconsistency between this Agreement and the Applicable Regulations, the provisions and intent of this Agreement shall control. No ordinances, resolutions, codes, rules, regulations, standards, policies, guidelines, or other requirements of any kind adopted, enacted, or otherwise enforced by the City shall apply to the development of the Property other than the Applicable Regulations. The Applicable Regulations shall continue to apply during the term of this Agreement and shall not be affected by the fact that later phases of development may vary significantly from earlier phases or from the Land Plan. The Applicable Regulations consist exclusively of the following:
 - (a) The City's Water Distribution Master Plan prepared by Birkhoff, Hendricks & Conway and dated May 2003 as modified by the RPG Property water distribution

- plan attached as Exhibit G (collectively, the improvements described and depicted on Exhibit G are the "Water Facilities").
- (b) The City's Wastewater Master Plan prepared by Birkhoff, Hendricks & Conway and dated August 2003 as modified by the RPG Property wastewater distribution plan attached as Exhibit F (collectively, the improvements described and depicted on Exhibit F are the "Sewer Facilities").
- (c) The City's Master Thoroughfare Plan prepared by Dunkin, Sefko & Associates, Inc. and dated December 2001 (the "Thoroughfare Plan") as modified by the Land Plan.
- (d) The International Building Code, International Residential Code, International Mechanical Code, International Plumbing Code, International Fire Code, International Energy Conservation Code, National Life and Safety Code, National Electrical Code (all of the foregoing codes as amended, including local amendments adopted by the North Central Texas Council of Governments but excluding any other local amendments to such codes and excluding any other City-adopted building codes) that are applicable to buildings and other structures (including, but not limited to, single-family homes), that are adopted by ordinance, and that are uniformly applied and enforced throughout the corporate limits of the City (the "Building Codes").
- (e) The uniform engineering and construction design standards of the City, as amended, that are applicable to water, sanitary sewer, streets, and drainage Facilities, that are adopted by ordinance, and that are uniformly applied and enforced throughout the ETJ and corporate limits of the City (the "Engineering Design Standards").
- (f) The water and sanitary sewer rules, regulations, and policies of the City, as amended, that are related to providing retail water and sanitary sewer service to individual platted lots, that are adopted by ordinance, and that are uniformly applied and enforced throughout the ETJ and corporate limits of the City and the area for which the City holds the CCNs (the "Retail Utility Policies").
- In addition to the regulations described in subsections (a) through (f) above, the RPG Property shall be developed in accordance with the Land Plan (with densities no greater than, and lot sizes no smaller than, those shown on the Land Plan) and with Collin County Subdivision Ordinance dated November 24, 2003 (including the interpretations and utility placement depiction set forth on the attached Exhibit H). In the event of any conflict between the Land Plan and any of the regulations described in subsections (a) through (f) above, the Land Plan shall control. In the event of any conflict between the Engineering Design Standards and the same or similar design standards contained in the referenced county Subdivision Ordinance, the Engineering Design Standards shall not be applied or interpreted to adversely impact the street layouts or widths, lot layouts, lot

dimensions, or lot sizes as shown on the Land Plan. The City will review and approve any revisions to the Land Plan as well as all plats for any portion of the RPG Property (such review and approvals to be governed by the Applicable Regulations).

- (h) In addition to the regulations described in subsections (a) through (f) above, the Commercial Property shall be developed in accordance with Celina Subdivision Ordinance No. 97-9, as amended by Ordinance No. 02-38 (including the interpretations of such ordinances set forth on the attached Exhibit 1).
- (i) In addition to the regulations described in subsections (a) through (g) above, RPG shall have the right to develop any portion of the RPG Property to include lot layouts, lot dimensions, setbacks and lot sizes that are the same as or comparable to those shown on the Land Plan.
- (j) In addition to the regulations described in subsections (a) through (f) and (h) above, the East Commercial Property Owner and the West Commercial Property Owner shall each have the right to develop any portion of the Commercial Property respectively owned for any retail, office, and other commercial uses including, but not limited to, "big box" retail and regional retail (such as a regional mall). The Commercial Property shall otherwise be subject to the City's development standards (such as the contemplated "Poll Road Overlay Corridor Commercial Zoning and Development Standards"), as amended, that are applicable at the time the Commercial Property, of any portion thereof, is annexed into the City.
- (k) In addition to the regulations described above, the RPG Property shall be subject to the City's sign regulations, as amended, that are adopted by ordinance and that are uniformly applied and enforced throughout the ETJ and corporate limits of the City as modified by the sign standards attached as Exhibit J.
- (1) In addition to the regulations described above, the Property shall be subject to the City's regulations, as amended, that are adopted by ordinance, that are uniformly applied and enforced throughout the ETJ and corporate limits of the City, and that are intended to prevent the imminent destruction of property or injury to persons.
- 2.2 Development Rees and Charges. Development of the Property shall be subject to the payment of the following fees and charges (collectively, the "Development Fees"): (a) for each connection, a water impact fee in the amount provided on Exhibit K (subject to rebate as provided in Section 5.5(d) of this Agreement); (b) for each connection, a sanitary sewer impact fee in the amount provided on Exhibit K (subject to rebate as provided in Section 5.6(d) of this Agreement); (c) for each connection, a sewer capacity reservation fee of \$500; (d) building permit fees as provided by Section 2.3 of this Agreement; (e) park dedication fees as provided by Section 2.6 of this Agreement; (f) Plan Review Fees as provided by Section 4.7 of this Agreement; (g) charges for labor and materials (such as meter costs and meter set fees) as set forth in the Retail Utility Policies; (h) the costs to design and construct the Water Facilities and Sewer Facilities;

- (i) the costs to design and construct the water distribution lines and appurtenances and sanitary sewer collection lines and appurtenances necessary to serve individual lots or connections within the Property; (j) the City's standard plat application fees (as adopted by the City's Master Fee Schedule, as amended); and (k) the City's standard professional fees for plat review (as adopted by the City's Professional Review Fee Ordinance, as amended). Sewer capacity reservation fees and water and sanitary sewer impact fees applicable to individual lots will be due and payable by the applicants at the time building permits are issued for homes or other structures to be built on such lots. In the event of any conflict or inconsistency between the Development Fees and any development fees or charges otherwise referenced in the Applicable Regulations, the Development Fees shall control. No development fees, impact fees, front foot fees, prorata charges, capital recovery charges, or charges of any kind shall apply to the development of the Property other than the Development Fees. The Development Fees are charged pursuant to the authority of Texas Local Government Code Section 212.172(b) and are not Texas Local Government Code Chapter 395 impact fees.
- Building Permits. Except for the temporary manufactured housing permitted by Section 2.4, all single-family homes and other buildings constructed within the Property shall comply with the Building Codes. The City shall review construction plans, issue building permits, inspect construction (including call-backs, if applicable), and issue certificates of occupancy or completion (collectively, the "Permit Services"). The Permit Services will be performed by Graham-Marcus employees or by another qualified and certified independent contractor selected by the City; however, the City reserves the right to perform the Permit Services using a full-time City employee who is qualified and certified to the same standards as Graham Marcus. The City agrees that the Permit Services shall be performed in a timely manner and without undue delay. The fees for the Permit Services shall be charged at the time of construction plan submission and shall be competitive with similar fees charged within the north Texas area (but shall not exceed the fee charged by the City for Permit Services anywhere else within the City's corporate limits or ETJ).
- 2.4 Temporary Manufactured Housing. A maximum of five (5) HUD-certified manufactured homes ("Manufactured Housing") within MUD 1 are permitted at any given time as necessary for the creation and administration of MUD 1. RPG will notify the City at least 45 days prior to the installation of each unit of Manufactured Housing. RPG agrees that the location of Manufactured Housing on the RPG Property will be temporary and removed from MUD 1 within sixty (60) days from the date of the election confirming the creation of MUD 1. The Applicable Regulations (including the plat approval process) do not apply to the Manufactured Housing authorized by this section.
- 2.5 <u>Dedication of Road Right-of-Way.</u> RPG, the East Commercial Property Owner and the West Commercial Property Owner, as applicable, shall transfer (with a reservation of all outstanding mineral interests) to MUD 1 (or otherwise as may be necessary to facilitate private maintenance), at no cost to the City or Collin County, all right-of-way within the Property that is necessary for the construction or maintenance of thoroughfare roads within the Property. The location of all roads within the Property, shall be determined by RPG, the East Commercial Property Owner,

respectively, each in its sole discretion; however, unless otherwise approved by the City, all roads within the Property shall be (a) consistent with the Land Plan, and (b) except as otherwise shown on the Land Plan, shall align with the Thoroughfare Plan at the perimeter boundaries of the Property. In the event of any conflict between the Land Plan and the Thoroughfare Plan, the Land Plan shall control for the RPG Property.

2.6 Park Dedication Fees. In lieu of any requirement to dedicate land for parks, playgrounds, trails, open space, green space, recreational area, or any other similar purposes, development of the RPG Property shall require the payment of park fees in the amount of \$1,000.00 per single-family lot. The fee for each lot shall be payable at the time a building permit is issued for the home or other structure to be built on the lot. Seventy percent (70%) of the park fees so paid shall be used by the City for the acquisition, operation, maintenance, or construction of any public park, recreation facility, or public trail located within the City (or, if approved by the City, within the RPG Property) or for any other lawful purpose. The remaining thirty percent (30%) shall be rebated by the City to RPG who shall use such funds for the acquisition, operation, maintenance, or construction of any park, recreation facility, or trail located within the RPG Property. The City shall allocate and pay to RPG thirty percent (30%) of any such park fees collected within 30 days following receipt thereof by the City.

2.7 <u>Sanitary Sewer and Trail Easements</u>.

- (a) RPG, the East Commercial Property Owner and the West Commercial Property Owner, agree that whichever one or more of them own or control the real estate to be subject to the following described easements, to dedicate to the City, at no cost or expense to the City, (1) a non-exclusive 30-foot wide sanitary sewer easement along Doe Branch proper, (2) a non-exclusive 30-foot wide sanitary sewer easement along the southern, innamed tributary of Doe Branch, (3) temporary construction easements of not more than 50 feet in width adjacent to the two sanitary sewer easements; and (4) a fifteen (15) foot wide trail easement located along Doe Branch proper; provided, however, such trail easement shall not be located within the floodway except as permitted by the City in its sole discretion.
- (b) The exact locations of the sanitary sewer and temporary construction easements described above will be approved by the City (which approval shall not unreasonably be withheld) prior to the City's approval (and as a condition to the City's approval) of the first final plat of property within the Land Plan. The exact locations of such easements shall be selected to facilitate construction and maintenance of the City's future sanitary sewer system with a minimum impact on (1) the natural features of the Property (such as creek beds, creek banks, and wooded areas), (2) existing or future development of the Property, and (3) the loss of developable land (although the City, RPG, the East Commercial Property Owner and the West Commercial Property Owner recognize that the loss of some natural features and developable land may not be avoided). The City and RPG acknowledge that the Land Plan does not include the easements described above; however, RPG agrees to find suitable locations for such easements (based on the criteria set forth in this subsection) during the final plat process for the first phase

of the RPG Property. For those portions of the RPG Property not covered by the first final plat, such easements will be dedicated by plat unless the City needs the easement at an earlier time; in which case the City shall give notice to RPG of the date the easement is needed; whereupon, RPG shall cause the easement to be dedicated by separate instrument within 60 days after receiving such notice from the City. Such easement shall retain grantor's right to construct, dedicate, operate and maintain on, over, under and across the easement such fences, pavement, sidewalks, roads, parking areas, utility lines, landscaping, signs, lighting and related improvements in any manner that does not damage the sewer line or significantly increase the cost of repair or maintenance of the sewer line. The City shall have the right to remove or damage such crossing in order to repair or maintain the sewer line; however, the City shall replace or restore such crossing to the same condition in which it existed before the removal or damage:

- (c) The exact location of the trail easement described above will be determined during the final plat process for each phase of the RPG Property. If the City needs the trails at an earlier time, the City shall give notice to RPG of the date the trail is needed; whereupon, RPG shall cause the trail to be dedicated by separate easement instrument within 60 days after receiving such notice from the City. The exact location of the trail shall be within the green space corridors shown on the Land Plan.
- Site For Elevated Water Storage Tank. The East Commercial Property Owner agrees to 2.8 dedicate to the City one (1) acre within the East Commercial Property in either of the two locations shown in the attached Exhibit L for the sole purpose of constructing, using, operating, maintaining, and repairing an elevated water storage tank and related Water Facilities. The East Commercial Property Owner also agrees to dedicate to the City nonexclusive reasonably necessary for access, power, utilities. easements telecommunications, and pipelines to such site (including temporary construction easements as reasonably required). The dedication will occur at the earlier of such time as the land surrounding the site receives final plat approval or at such time as the City gives the East Commercial Property Owner written notice that the City is ready to proceed with the development of the site for the elevated water storage tank. Such dedication shall include a restriction and reverter clause which provides that the City may use such site solely for an elevated water storage tank and related Water Facilities. Title to the site shall automatically revert to the East Commercial Property Owner if construction of the elevated water storage tank has not begun within three years after the later to occur of (a) the date the site is dedicated or (b) the date the City receives funds from RPG to construct the tank pursuant to Section 5.5(b) of this Agreement. RPG, the East Commercial Property Owner and the West Commercial Property Owner shall agree on which of the two locations shown in the attached Exhibit L shall be dedicated to the City.
- 2.9 <u>Site For Public Safety Facility</u>. The East Commercial Property Owner agrees to dedicate to the City three (3) acres within the East Commercial Property adjacent to the site that is selected for the elevated water storage tank for the sole purpose of constructing, using, operating, maintaining, and repairing police, fire, and EMS facilities that will serve the

20240

Property and the remainder of the City. The East Commercial Property Owner also agrees to dedicate to the City non-exclusive easements reasonably necessary for access, power, utilities, and telecommunications to such site (including temporary construction easements as reasonably required). The location of the site must be approved by the City, which approval shall not be unreasonably withheld or delayed. The dedication will occur at the earlier of such time as the land surrounding the site receives final plat approval or at such time as the City gives the East Commercial Property Owner written notice that it is ready to proceed with the development of the site for police, fire, and EMS facilities and has funding for such use approved by the City Council and available. Such conveyance shall include a restriction and reverter clause which provides that the City may use such site solely for construction of police, fire, and EMS facilities. If no such facilities have been constructed on the site within twenty years (20) after the site is dedicated, title to the site shall automatically revert to the East Commercial Property Owner.

Waiver. RPG, the East Commercial Property Owner and the West Commercial Property Owner (a) waive any and all claims against the City regarding validity of enforceability of the Development Fees and easement and site donations described in this Agreement, and (b) release any claims that RPG, the East Commercial Property Owner and the West Commercial Property Owner may have against the City regarding such fees and donations (whether such claim exists on the Effective Date or arises in the future). In addition, RPG, the East Commercial Property Owner and the West Commercial Property Owner on behalf of themselves and their respective assigns and successors in interest, including subsequent owners of the Property (a) waive any and all claims against the City regarding validity or enforceability of the Park Fee, Water Impact Fee, and Sewer Impact Fee, and water rates described in this Agreement, and (b) release any claims that RPG, the East Commercial Property Owner and the West Commercial Property Owner, and their respective assigns and successors in interest may have against the City regarding the collection of such fees and the payment of all or part of such fees to RPG.

ARTICLE III AGREEMENTS/CONSENTS

- 3.1 MUD 1 Bonds. Before MUD 1 sells or offers to sell any Bonds of MUD 1, or incurs any Obligation, the Board of Directors of MUD 1 will approve, ratify, execute, and deliver to the City the Aeknowledgement of Agreement attached hereto as Exhibit M. In addition, MUD 1 will not offer any Bonds for sale or sell any Bonds or incur Obligations unless:
 - (a) The terms of such Bonds expressly provide that MUD 1 shall have the right to redeem the Bonds on any interest payment date subsequent to the 10th anniversary of the issuance date of the Bonds, without premium or penalty.
 - (b) The Bonds, other than refunding Bonds, are sold after the taking of public bids in accordance with applicable laws.
 - (c) No series of the Bonds, other than refunding Bonds, are sold for less than 95% of the par value of said series of Bonds.

- (d) The Bonds are payable from, and secured by, a pledge of the proceeds from ad valorem taxes within MUD 1 and that the Bonds will not be secured by a pledge of the revenue from the water, wastewater, or drainage Facilities within MUD 1.
- (e) Unless and until MUD 1 is annexed and dissolved by the City or by operation of law, and the City assumes the Assets and Obligations of MUD 1, the Bonds and Obligations of MUD 1, as to both principal and interest, shall be and remain obligations solely of MUD 1 and shall never be deemed or construed to be obligations or indebtedness of the City.
- (f) MUD 1 will not issue any Bonds or Obligations to finance or construct any fire protection equipment or facilities, or police or public safety equipment or facilities absent consent by the City, which consent may be withheld for any reason.
- (g) MUD 1 shall submit to the City Manager a copy of each application to the TCEQ for authorization to issue Bonds or Obligations, together with a copy of MUD 1's official statement, annual audit, annual budget and amendments, and reimbursement report. The copy of each such application should be delivered to the City Manager concurrently with the filing with the TCEQ, and the copies of the other documents shall be delivered to the City immediately after being approved by MUD 1.
- (h) MUD 1 will not annex or add any territory without the prior consent of the City, which the City may withhold for any reason, except for that portion of the land shown on the attached <u>Exhibit N</u> that excludes the Commercial Property and the Ownsby property which the City agrees MUD 1 may annex.
- (i) MUD 1 will not provide or offer to provide retail or wholesale water or wastewater service either within or outside its boundaries except as provided in Section 3.3 of this Agreement.
- (j) Facilities constructed or financed by MUD 1 shall be constructed in accordance with plans and specifications approved by the City pursuant to the Applicable Regulations and the City shall have the right to inspect all such Facilities, all in accordance with the terms of this Agreement.
- (k) If any land within MUD 1 is proposed to be developed for retail purposes, then prior to approval of the final plat for such land, RPG and MUD 1 shall prepare, execute and deliver to the City a Strategic Partnership Agreement (complying with Texas Local Government Code §43.0751), which agreement shall provide for the limited purpose annexation of such commercial retail land by the City so that the City may collect sales and use tax on receipts from retail sales occurring within such retail land. The City shall not be obligated under this Agreement to provide water or sanitary sewer service to any land to be developed for retail purposes within MUD 1 until the Strategic Partnership Agreement is signed by MUD 1 and delivered to the City. RPG and MUD 1 agree not to enforce any

statutory obligation that the City may have to provide water or sanitary sewer service to any such retail establishment until such Strategic Partnership Agreement is signed by MUD 1 and delivered to the City. The conditions set forth in this subsection shall not, however, apply: (1) unless the land proposed to be developed for retail purposes is contiguous to the corporate limits of the City, or (2) if the City fails or refuses to perform its obligations under said §43.0751 that are required to accomplish the limited purpose annexation.

- (1) Certain of the contracts described in Section 8.2 of this Agreement shall be subject to termination by the City upon dissolution of MUD 1 in accordance with Article VIII of this Agreement or by operation of law.
- (m) The City consents to MUD 1 acquiring powers granted to districts to construct and maintain roads, and the City acknowledges that such powers may be acquired by converting MUD 1 to another type of district under the Yexas Constitution, article 16, section 59 or by petitioning either the Texas Legislature or the TCEQ; provided, however, if such converted district shall only hold or exercise the powers granted to municipal utility districts as of the Effective Date of this Agreement, plus the power to construct and maintain roads.
- 3.2 RPG Property PID Creation. The City acknowledges its support for the creation of one or more public improvement districts pursuant to Chapter 372, Texas Local Government Code (individually, a "PID"), which PIDs may include all or any portion of the RPG Property as well as other property. The City will use all reasonable efforts to assist RPG in the creation of one or more PIDs including, but not limited to, assistance in the preparation and processing of the PID petitions, the calling and conducting of public hearings, and the adoption of resolutions and ordinances to create the PIDs and levy special assessments to fund public improvement projects (other than public improvement projects financed by MUD-1) including, but not limited to, services relating to public safety and security (e.g., police, fire and emergency medical services) and operation and maintenance of parks and park improvements for the benefit of the RPG Property. When levying special assessments for the public improvements, the City shall take into consideration (a) the City's actual cost of providing police, fire and EMS services within its corporate boundaries both on a per capita and per residential unit basis; and (b) a budget prepared by a third party consultant outlining the costs of operating and maintaining parks within the RPG Property. Upon RPG's request, the City may use proceeds from PiD assessments to contract with either MUD 1 or the Property's owners association to provide the authorized services. Nothing in this Section 3.2 is intended to warve the requirements of Chapter 372 for the creation of a PID or to otherwise bind or impair the exercise by the City of its legislative authority and discretion with respect to such creation. The Parties acknowledge that the City shall not be obligated to provide any funds to finance PID creation and administration costs as such costs shall be paid from PID assessments.
- 3.3 <u>Commercial Property PID/TIRZ Creation</u>. The City acknowledges its support for the creation of one or more PIDs and one or more tax increment finance reinvestment zones pursuant to Chapter 311, Texas Tax Code (individually, a "<u>TIRZ</u>") to finance the

construction of improvements authorized by Chapter 372 and Chapter 311, which PIDs and TIRZs may include all or any portion of the Commercial Property. The City will use all reasonable efforts to assist the East Commercial Property Owner and West Commercial Property Owner in the creation of one or more PIDs and TIRZs including, but not limited to, assistance in the preparation and processing of petitions and preliminary project and finance plans, the calling and conducting of public hearings, the adoption of resolutions and ordinances to create the PIDs and TIRZS, the adoption of assessment plans and final project and finance plans, and the levy of special assessments. Nothing in this section is intended to waive the requirements of Chapter 372 or Chapter 311 for the creation of a PID and TIRZ or to otherwise bind or impair the exercise by the City of its legislative authority and discretion with respect to such creation. The Parties acknowledge that the City shall not be obligated to provide any funds to finance PID or TIRZ creation and administration costs.

- Water Wells. Water wells may be drilled within the RPG Property for the sole purpose 3.4 of providing irrigation water and maintaining lake levels; subject, however, to all applicable rules and regulations of the County and the TCEQ. Water wells may not be used to provide potable water without the consent of the City, which consent may be denied in the sole discretion of the City. In the event the water wells provide insufficient water for the stated purpose the City shall sell to RPG or its designee sufficient water for that purpose at a rate equal to the City's "effective" volume water rate then in effect as stated in its then current contract with the regional provider of wholesale water plus a surcharge (not to exceed 2% of the City's volume wholesale water rate) to recover the City's cost of receiving and transmitting the water. The City's obligation to deliver potable water for irrigation or pond use shall cease if, as, and when the city imposes any stage of its drought contingency plan, even though such plan may not be listed as an Applicable Regulation. The City shall limit the delivery of such wholesale water to a two-inch meter and through an air gap and RPG or its designee must satisfy state requirements before discharge of such wholesale water into any surface water. The Developer and the City recognize that the City's duty to supply water for domestic purposes within its service area has a higher priority than the City's obligation under this Section 3.3.
- 3.5 Water Storage Tank Naming Rights. RPG may, from the time the elevated water storage tank is constructed until the second anniversary of the first sale to an end-buyer of a fully developed and improved lot within the RPG Property, use the elevated water storage tank surface as a sign which sign content will be limited to advertising development and/or sale of the RPG Property. After such period, the City may use the elevated water storage tank surface as a sign and may control the contents of any sign. RPG shall pay the City's costs to resurface the elevated water storage tank one time, replacing the RPG sign with the City sign. All signs are governed by the Applicable Regulations.
- 3.6 <u>Property Advertising</u>. The City will allow advertising of the RPG Property development within the corporate limits of the City. In the event of any conflict or inconsistency between this Section 3.5 and the Applicable Regulations, the provisions and intent of this Section 3.5 shall control.

3.7 <u>Settlement</u>. The City's consent to the creation of MUD 1 and the annexation of the territory into MUD 1 as described in this Agreement, is part of a negotiated settlement to resolve the dispute regarding the creation of MUD 1.

ARTICLE IV DESIGN AND CONSTRUCTION OF FACILITIES

- 4.1 <u>General</u>. RPG and/or MUD 1 shall have the right to design and construct all or any portion of the Facilities in such phases or stages as RPG and/or MUD 1, in their sole discretion, may determine, subject to the limitations contained in Section 5.11 below.
- 4.2 <u>Design Standards</u>. All Facilities will be designed and constructed in compliance with the Applicable Regulations.
- Approval of Plans and Specifications. Prior to commencing construction of any Facilities, RPG and/or MUD 1 shall submit to the City complete and accurate copies of all plans and specifications. Construction shall not commence until such plans and specifications have been approved in writing by the City; provided, however, if the City fails to approve or disapprove the plans and specifications within 30 days after receipt, such plans and specifications shall be deemed to be approved. In the event the City disapproves such plans and specifications, the disapproval shall contain a detailed explanation for the reason for disapproval, which basis for disapproval shall be limited solely to the failure of such plans and specifications to meet the Applicable Regulations. Any re-submittal of plans and specifications, the disapproval shall contain a detailed explanation for the reason for disapproval, which basis for disapproval shall be limited solely to the failure of such plans and specifications to meet the Applicable Regulations.
- Additional Requirements. Contracts awarded by MUD 1, or by RPG on behalf of MUD 1, for the construction of Facilities must be advertised and awarded in accordance with state law applicable to municipal utility districts. Each of such contracts shall require a two (2) year maintenance bond following completion, which bond shall be for 100% of the cost of the completed Facilities and shall run in favor of the party responsible for maintenance of the completed Facilities. The Facilities will be installed within the public right-of-way or in easements granted to the City, Collin County, or MUD 1, as applicable, or dedicated as easements on the applicable final plat; provided, however, streets within MUD 1 shall be located within right-of-way dedicated to the public.
- 4.5 Conveyance/Lease of The City Facilities. Upon completion of construction of water and sanitary sever facilities, or portions thereof, located within MUD 1, title thereto shall be conveyed to the City, together with the warranty that the same are free and clear of all liens and excumbrances, subject, however to the obligation of the City to utilize such Facilities, including any capacities created therein, to serve property within MUD 1 throughout the useful life of such Facilities (unless the City, at its sole cost and expense, has provided alternative water and sanitary sewer Facilities capable of providing

comparable water and sanitary sewer service). Notwithstanding the preceding, in the event the Rules or the Public Finance Division of the Office of the Attorney General, or the opinion of nationally recognized bond counsel, or the Internal Revenue Code require MUD 1 to retain legal title to or an operating interest in any of such Facilities as a condition to MUD 1 issuing its tax-exempt Bonds to finance such Facilities, then MUD 1 shall retain legal title or such operating interest thereto and the City shall be entitled to utilize such Facilities at no cost for the purposes provided in this Agreement or if the City must pay compensation to the MUD, an amount equal to ten dollars per year.

- 4.6 Construction by Third Parties. From time to time RPG may enter into contracts with MUD 1 whereby RPG will undertake, on behalf of MUD 1, to pre-finance or preconstruct, in one or more phases, all or any portion of the Facilities. Such contracts shall be subject to the terms and conditions of this Agreement applicable to contracts by MUD 1.
- 4.7 Facility Plan Review and Plan Review Fee. RPG or MUD 1 shall pay or cause to be paid to the City a fee (the "Plan Review Fee") to compensate the City for reviewing construction plans for the Facilities (the "Review Services"). It is contemplated that the Review Services will be performed by a qualified and certified independent contractor selected by the City; however, the City reserves the right to perform the Review Services using a full-time City employee who is qualified and certified to the same standards as the independent contractor. The amount of the Plan Review Fee shall be 1% of the cost to construct such Facilities and shall be paid as follows: an amount equal to one-half (1/2) of the Plan Review Fee, based upon the estimated construction cost, shall be paid at the time the construction plans are submitted, and the balance, based upon the actual construction cost, shall be paid on final acceptance of such Facilities by the City. The Review Services (including any certificates of completion) shall be performed (and the certificates of completion prepared) in accordance with any requirements of the TCEQ; provided, however, if the TCBQ requirements cause the cost of the Review Services to exceed the Plan Review Fee, RPG shall pay the excess or cause the excess to be paid to the City. If TCEQ requires laboratory testing or inspections in addition to the Review Services, such work shall be performed by a qualified and certified independent contractor selected and paid for by RPG or MUD 1.

ARTICLE V

WATER SUPPLY AND WASTEWATER TREATMENT AND CR 5 IMPROVEMENTS

Application for Service. By its execution of this Agreement, RPG is requesting retail water and sanitary sewer service to serve full development of the RPG Property, not to exceed 2,700 residential units ("Full Development") in accordance with the Demand Projections described in Section 5.3, below. By its execution of this Agreement, the City is agreeing to provide retail water and sanitary sewer service for Full Development in accordance with Demand Projections and subject to the condition that RPG and MUD 1 fully comply with their respective obligations under this Agreement and the additional conditions listed in Section 5.2 of this Agreement. This obligation is limited only to the RPG Property and is not assignable to the Commercial Property or the Trust Property.

- 5.2 Service Conditions. The agreement of the City to provide retail water and sanitary sewer service for Full Development in accordance with Demand Projections is subject to the following specific limitations and requirements: (a) the design and construction of all Facilities to provide water and sanitary sewer service must comply with the Applicable Regulations; (b) only the City shall provide retail water and sanitary sewer service within the RPG Property; (c) RPG will pay all funds described in Section 5.5 and Section 5.6 of this Agreement and, if necessary, construct the wastewater treatment plant in accordance with Section 5.6(a) of this Agreement; and (d) RPG will construct all other Facilities to provide water and sanitary sewer service necessary to provide water and sanitary sewer service and located within the RPG Property. The City, at its sole cost and expense (including, but not limited to, water and sanitary sewer impact fees collected by the City) will construct such additional water and sanitary sewer Facilities, if any, that are located outside of the RPG Property and that are required to provide the capacity for service to the remaining connections required for Full Development in accordance with Demand Projections, up to a maximum of 2700 residential units. In no case, however, shall the City be responsible for or fund or construct water distribution lines and appurtenances or sanitary sewer collection lines and appurtenances necessary to serve individual lots or connections within the RPG Property. The City agrees that upon the payment to the City of the applicable impact fees (as provided in Section 2.2 of this Agreement) by RPG, MUD 1, or any other owner of land within MUD 1 (other than a person requesting temporary water service for construction purposes or a person requesting water service to a home or business), the customers within the property for which such impact fees were paid shall be entitled to the capacity or volume of service for which the impact fees were paid for the useful life of the City's water system (i.e., if a water impact fee is paid for a single-family lot, the home constructed on such lot will be entitled to receive water service for one equivalent single-family connection for the life of the City's water system). The City will initiate retail service, whether for temporary water service for construction purposes or for water service to a home or business, upon submittal of the standard application for service and compliance with the requirements for such service, including but not limited to payment of inspection fees, service initiation fees, and deposit as set forth in the Retail Utility Policies.
- 5.3 Demand Projections. Attached hereto as Exhibit O is RPG's current schedule of demands for water and sanitary sewer service for Full Development (the "Demand Projections"). The Demand Projections, together with the Applicable Regulations, shall be used to size the Facilities for water and sanitary sewer service and to limit the City's obligation to provide service to the RPG Property based upon projected build-out. From time to time RPG may revise the Demand Projections; in which case a copy of the revisions shall be immediately provided to the City, and the City will use all reasonable efforts to meet the revised Demand Projections; provided, however, if the City incurs any additional costs whatsoever in satisfying or attempting to satisfy any change in the Demand Projections that increases the service demand sooner than depicted on the initial Demand Projections, RPG shall pay all such costs to the City and there shall be no credit or rebate on impact fees for such costs paid by RPG. If MUD 1 annexes additional property into MUD 1, the Demand Projections will be updated, which update shall include a proportional increase in the 2,700 residential units allowed for Full Development. The updated Demand Projections shall be substituted for the Demand

Projections contained on Exhibit O, and this Agreement shall be deemed amended by such substitution, subject to the Developer's obligation to pay additional costs associated with the change as stated in this section.

Regional Wholesale Water and Wastewater Service. The City will negotiate to obtain wholesale water and sanitary sewer service from one or more regional providers that, in the aggregate, will provide water and sanitary sewer service for Full Development in accordance with the Demand Projections. The City has represented to and agreed with RPG that the financial obligations of the City to such regional providers will be passed through to RPG solely in the form of the retail water and sanitary sewer rates charged to future customers within the RPG Property or impact fees which impact fees are limited to the amount provided on Exhibit K in accordance with Section 2.2 of this Agreement. Based on such representation and agreement, RPG has withstrawn its request to participate in such negotiations.

5.5 Water Facilities.

- (a) Obligation to Construct. RPG or MUD 1 shall design and construct the Water Facilities.
- (b) Obligation to Fund. RPG and MUD 1 shall fund all costs associated with the design and construction of the Phase One Water Facilities, including all cost overruns, which costs are currently estimated to be \$5,467,285. Notwithstanding the foregoing, if the cost of right-of-way acquisition required for construction of the Phase One Water Facilities exceeds \$298,439, such right-of-way acquisition cost overruns shall be the responsibility of the City, subject to availability of the City funds for such purpose. In addition, the City shall fund all costs associated with the design and construction of the Phase Two Water Facilities in a manner that causes such facilities to be completed on a schedule that permits the City to satisfy the Demand Projections.
- Right-of-Way. RPG, the East Commercial Property Owner, and the West (c) Commercial Property Owner shall dedicate, at no cost to the City, all easements within their respective properties or within any other property owned by RPG, the East Commercial Property Owner or the West Commercial Property Owner that is required for the Water Facilities. All other right-of-way required for the Water Facilities shall be acquired by the City. Neither RPG nor MUD 1 is obliged to construct any portion of the Facilities that requires the acquisition of land, rightsof-way or easements outside the RPG Property until the City causes or completes the needed acquisition; provided, however, before the City files a condemnation petition, RPG will deposit in escrow with the City the appraised value of the interest to be acquired, and damages to the remainder, plus 15%. Within ten days of notice of the amount of the award of the special commissioners, RPG will deposit into the registry of the court, the balance between the amount of the special commissioners award, plus expense, and the amount previously deposited with the City. In the event any appeal of an award of by the special commissioners results in a judgment in excess of the award of the special

commissioners, then within ten days after notice of that fact, RPG will deposit the additional amount into the registry of the court. RPG will advance to the City the projected costs of acquiring easements and rights of way by negotiation or condemnation based upon budgets presented by the City and will pay any additional costs within twenty days after receiving notice from the City. RPG's obligation to pay costs under this Section 5.5(c) is limited to \$298,439.

- Water Impact Fee Rebate. In partial consideration for RPG's agreement to pay funds under Section 5.5(b) of this Agreement, RPG shall be entitled to a rebate of the water impact fees described in Section 2.2(a) of this Agreement applicable to the development of the RPG Property to be paid from the first water impact fees due in connection with the development of the RPG Property; which rebate shall equal the lesser of \$230,000 or the actual total amount paid by RPG for the design and construction of that portion of the Water Facilities oversized to serve property other than the RPG Property. Such rebate amount may be assigned, in whole or in part, to any future owner or developer of land within the Property. Rebates shall be given within 30 days following receipt thereof by the City. The City will give the rebate only to the person who RPG designates in writing, and such designation shall be binding upon RPG, the City, and all other persons; and the City shall not be responsible for determining who is eligible for the rebate.
- (e) <u>Compliance with Laws</u>. RPG, MUD 1 and the City will comply with all applicable laws and Rules in connection with the design and construction of the Water Facilities.
- (f) Facilities. Subject to the right-of-way acquisition cap contained in Section 5.5(b), and reimbursement from MUD 1 in accordance with applicable law, RPG will be responsible for installing, at no cost to the City, all water Facilities located within or outside the RPG Property which are sized solely to serve customers within the RPG Property, except for those portions of the Water Facilities described in Section 5.5(b) above which shall be located within the RPG Property and sized to serve customers located outside of the RPG Property.
- (g) <u>Performance by MUD 1</u>. To the extent allowed by law, and subject to reimbursement from MUD 1 in accordance with applicable law, RPG may choose to perform its obligation under this Section 5.5 by advancing funds to MUD 1, in which case, MUD 1 will perform the obligations of RPG with respect to the design and construction of the Water Facilities.

5.6 Sewer Facilities.

- (a) Obligation to Construct. RPG or MUD 1 shall design and construct the Sewer Facilities.
- (b) Obligation to Fund. RPG and MUD 1 shall fund all costs associated with the design and construction of the Sewer Facilities, including all cost overruns, which costs are currently estimated to be \$5,728,795. Notwithstanding the foregoing, if

the cost of right-of-way acquisition required for construction of the Sewer Facilities exceeds \$195,225 such right-of-way acquisition cost overruns shall be the responsibility of the City, subject to availability of the City funds for such purpose.

- (c) Right-of-Way. RPG, the East Commercial Property Owner and the West Commercial Property Owner shall dedicate, at no cost to the City, the sanitary sewer easements required by this Agreement. All other right-of-way required for the Sewer Facilities shall be acquired by the City, at its sole cost and expense. Neither RPG nor MUD 1 is obliged to construct any portion of the Facilities that requires the acquisition of land, rights-of-way or easements outside the RPG Property until the City causes or completes the needed acquisition; provided, however, before the City files a condemnation petition, RPG will deposit in escrow with the City the appraised value of the interest to be acquired, and damages to the remainder, plus 15%. Within ten days of notice of the amount of the award of the special commissioners, RPG will deposit into the registry of the court, the balance between the amount of the special commissioners award, plus expense, and the amount previously deposited with the City. In the event any appeal of an award of by the special commissioners results in a judgment in excess of the award of the special commissioners, then within ten days after notice of that fact, RPG will deposit the additional amount into the registry of the court. RPG will advance to the City the projected costs of acquiring easements and rights of way by negotiation or condemnation based upon budgets presented by the City and will pay any additional costs within twenty days after receiving notice from the City. RPG's obligations to pay costs under this Section 5.5(c) is limited to \$195,225.
- (d) Sewer Impact Fee Rebates. In partial consideration for RPG's agreement to pay funds under Section 5.6(b) of this Agreement, RPG shall be entitled to a rebate of the sewer impact fees described in Section 2.2(b) of this Agreement applicable to the development of the RPG Property to be paid from the first sewer impact fees due in connection with the development of the RPG Property; which rebate shall equal the lesser of \$270,00% or the actual total amount paid by RPG for the design and construction of that portion of the Sewer Facilities oversized to serve property other than the RPG Property. Such rebate amount may be assigned, in whole or in part, to any future owner or developer of land within the Property. Rebates shall be given within 30 days following receipt thereof by the City. The City will give the rebate only to the person who RPG designates in writing, and such designation shall be binding upon RPG, the City, and all other persons; and the City shall not be responsible for determining who is eligible for the rebate.
- (e) Interim STP. RPG and the City acknowledge that the Sewer Facilities may not be constructed and operational by the Critical Development Date. If the Sewer Facilities are not constructed and operational by the Critical Development Date, RPG shall have the right to design and construct the first phase (the capacity of which phase shall be determined by RPG) of a temporary sanitary sewer treatment plant (the "Interim STP") that will serve the RPG Property until the Sewer

Facilities are constructed and operational. The design of the Interim STP shall be determined by RPG (consistent with the requirements of the TPDES Permit and with the approval of the City, which approval shall not be unreasonably withheld or delayed) to provide the needed treatment capacity at the most economical cost considering both construction and operation costs. All costs and expenses related to the engineering design, permitting, and construction of the Interim STP (and subsequent expansions thereof if needed) shall be paid by RPG. When the first phase of the Interim STP has been constructed and is operational, but prior to the time the Interim STP is actually placed in service, RPG shall (1) lease to the City the site for the Interim STP and all improvements on the site for a rental of one dollar per year for so long as the Interim STP operates on said site, (2) assign, on a non-exclusive basis, to the City all easements required to operate the Interim STP and (3) assign or transfer to the City the TPDES Permit. The City may, if it so chooses, assign or transfer the TPDES Permit to Upper Trivity Regional Water District or to any other regional provider. The City shall operate and maintain the Interim STP and provide sanitary sewer service for the RPG Property; and should the City refuse or fail to operate and maintain the interim STP, then MUD 1 shall have the right to operate and maintain the Interim STP. Other than allowing the rebate described in Section 5.6(d) of this Agreement (provided the conditions precedent to such rebate have been satisfied), the City is not obligated under this Agreement to pay any portion of the cost of acquiring the TPDES Permit or constructing or installing the Interim STP.

- (f) Interim STP Expansions. If at any time the City fails or refuses to timely provide the sanitary sewer treatment service to meet the Demand Projections, then RPG shall have the right, at its sole cost and expense, to expand the capacity of the Interim STP to provide such service (including the right to secure any amendments required to the PPDES Permit).
- Interim STP Abandonment. Within 12 months after the Interim STP is no longer needed to serve Full Development of the RPG Property, the Interim STP shall be closed and abandoned. Upon such closure and abandonment, (1) the Interim STP site shall be returned to RPG; (2) the salvageable components of the Interim STP (or the value thereof) shall belong to the City and RPG in proportion to the total amounts paid by each of them in connection with the acquisition or operation of the Interim STP; (3) terminate the lease; and (4) reassign the easements; provided, however, any portion of the Interim STP site that is necessary to convey, store, or treat wastewater shall remain operational as long as needed.
- (h) Alternative to Interim STP. If RPG, at its option, concludes that the Interim STP is not the most economical alternative to provide the needed treatment capacity, RPG may elect to fund alternative sewer treatment options, including, but not limited to, trucking sewage to a sewer treatment facility.

- (i) <u>Compliance with Laws</u>. RPG, MUD 1 and the City will comply with all applicable laws and Rules in connection with the design and construction of the Sewer Facilities.
- (j) Facilities. Subject to the right-of-way acquisition cap contained in Section 5.6(b), and reimbursement from MUD 1 in accordance with applicable law, RPG will be responsible for installing, at no cost to the City or Collin County, all sanitary sewer Facilities located within or outside the RPG Property which are sized solely to serve customers within the RPG Property, except for those portions of the Sewer Facilities described in Section 5.6(b) above which may be located within the Property and sized to serve customers located outside of the Property.
- (k) Performance by MUD 1. To the extent allowed by haw, and subject to reimbursement from MUD 1 in accordance with applicable law, RPG may choose to perform its obligation under this Section 5.6 by advancing funds to MUD 1, in which case, MUD 1 will perform the obligations of RPG with respect to the design and construction of the Sewer Facilities.
- 5.7 Water Facilities or Sewer Facilities. Upon completion of construction of the water and sanitary sewer Facilities, or portions thereof, located within the RPG Property, title thereto shall be conveyed to the City, together with (a) the warranty that the same are free and clear of all liens and encumbrances and (b) access to public rights-of-way owned and operated by MUD 1 sufficient to permit the City to operate and maintain such Facilities, subject, however to the obligation of the City to utilize such Facilities, including any capacities created therein, to serve the RPG Property throughout the useful life of such Facilities (unless the City, at its sole cost and expense, has provided alternative water and sanitary sewer Facilities capable of providing comparable water and sanitary sewer service). Notwithstanding the preceding, in the event the Rules or the Public Finance Division of the Office of the Attorney General, or the opinion of nationally recognized bond counsel, or the Internal Revenue Code require MUD 1 to retain legal title to or an operating interest in any of such Facilities as a condition to MUD 1 issuing its tax-exempt Bonds to finance such Facilities, then MUD 1 shall retain legal title or such operating interest thereto and the City shall be entitled to utilize such Facilities at no cost for the purposes provided in this Agreement or if the City must pay compensation to MUD 1, an amount equal to ten dollars per year. The conveyance of water and sewer facilities, and land and easements therefor, by MUD 1 to the City as required by this Agreement shall be in consideration of the City's agreement to continue to use and maintain such facilities for the public purposes of serving the residents and commercial users within MUD 1.
- 5.8 No Ownership of Facilities. No provision in this Agreement is intended, nor should be construed, to create any ownership interest by RPG or MUD 1 in the Water Facilities or Sewer Facilities. Notwithstanding the preceding, in the event the Rules or the Public Finance Division of the Office of the Attorney General, or the opinion of nationally recognized bond counsel, or the Internal Revenue Code require MUD 1 to retain legal title to or an operating interest in any of such Facilities as a condition to MUD 1 issuing its tax-exempt Bonds to finance such Facilities, then MUD 1 shall retain legal title or such operating interest thereto and the City shall be entitled to utilize such Facilities at no

- cost for the purposes provided in this Agreement or if the City must pay compensation to the MUD, an amount equal to ten dollars per year.
- Water and Sewer Commitment. The Parties acknowledge that RPG has been granted a service commitment sufficient to satisfy the Demand Projections. Such service commitment may be assigned and transferred to successor owners of any portion of the RPG Property without the consent of the City so long as such portion of the RPG Property is being developed in accordance with this Agreement; however, any party desiring to effect such an assignment or transfer shall give at least ten (10) days' prior written notice to the City, which notice shall identify the assignee or transfere and the extent of capacity being assigned and transferred. RPG may not assign or transfer capacity for the development of property outside the RPG Property without the prior written consent of the City.
- 5.10 County Road Improvements. RPG shall fund \$1,000,000 in costs for certain CR 5 improvements. RPG and the City shall agree upon the scope of and construction schedule for such CR 5 improvements. In addition RPG shall realign and improve CR 51 within the RPG Property to a four-lane road as shown on the Land Plan.
- Other Developments. While this Agreement provides the RPG with the control over the timing of construction of water, wastewater, and road improvements, RPG acknowledges that the City may need or want to extend service to other property and in order to do so, certain improvements that are RPG's responsibility under this Agreement may need to be designed and/or constructed prior to the time that RPG was planning to design or construct a particular improvement. If this contingency occurs, the City and RPG will fully cooperate with each other and the other persons needing or wanting service from the City, so that the improvements are constructed timely and the cost responsibilities are borne by the appropriate person.

ARTICLE VI OPERATION AND MAINTENANCE OF FACILITIES/CITY SERVICES

- Acceptance and Operation of Road and Drainage Facilities. As acquisition and/or construction of each phase of the road and drainage Facilities to serve the RPG Property is completed. MUD 1 shall accept a certification from Huitt Zollars or another licensed engineer acceptable to RPG, MUD 1, and the City that such road and drainage Facilities have been completed in accordance with the final plans and specifications approved by the City. After obtaining such certification, MUD 1 will accept the construction of such road and drainage Facilities. Upon MUD 1 acceptance of construction of the road and drainage Facilities to serve the RPG Property, MUD 1 will also accept same for operation by MUD 1, whereupon such portion of such road and drainage Facilities shall be owned, operated and maintained by MUD 1 at its sole expense.
- 6.2 Acceptance and Operation of Water and Wastewater Facilities.
 - (a) Acceptance. As acquisition and/or construction of each phase of the water and wastewater Facilities to serve the RPG Property is completed, representatives of

the City shall accept from MUD 1 a certification from Huitt Zollars or others acceptable to RPG, MUD 1, and the City that such water and wastewater Facilities have been completed in accordance with the final plans and specifications approved by the City. After obtaining and confirming such certification, the City will accept the construction of such water and wastewater Facilities. Upon the City's acceptance of construction of the water and wastewater Facilities to serve the RPG Property, the City will also accept same for operation by the City, whereupon such portion of such water and wastewater Facilities shall be owned, operated and maintained by the City at its sole expense, provided, however, if the conditions described in Section 4.5 exist, then otherwise available for use by the City. In the event that such water and wastewater Facilities have not been completed in accordance with the final plans and specifications approved by the City, the City will immediately advise RPG and MUD 1 in what manner said water and wastewater Facilities do not comply, and RPG or MUD 1 shall cause same to be corrected; whereupon the City shall inspect the water and wastewater Facilities and accept the same if the defects have been corrected.

- The City will operate the water and wastewater Facilities for the capacities (b) thereof) serving the RPG Property that it has accepted and will use such water and wastewater Facilities to provide service to all customers within the RPG Property without discrimination. The City shall at all times maintain such water and wastewater Facilities, or cause the same to be maintained, in good condition and working order in compliance with all applicable laws and all applicable regulations, rules, and orders of any governmental entity with jurisdiction over same, and will operate the same, or cause the same to be operated, in an efficient and economical manner at a reasonable cost and in accordance with sound business principles, and the City will comply with all contractual provisions and agreements entered into by it and with all valid rules, regulations, directions or orders by any governmental administrative or judicial body promulgating the same. The supply of water to the City's customers within the RPG Property may be reasonably limited by the City on the same basis and to the same extent as the supply of water to other similarly situated customers within the City.
- Rates. The retail water rates charged to customers located within the RPG Property shall not exceed 150% of those rates duly adopted and uniformly charged by the City for "incity" service. The retail wastewater rates charged to customers located within the RPG Property shall be the same as those duly adopted and uniformly charged by the City for "in-city" services. Each end-buyer (as defined in Section 12.14(a) below) takes title to its portion of the Property, subject to these rates, and acknowledges that such rates are reasonable.
- 6.4 <u>Water Conservation</u>. Retail customers within the RPG Property shall be subject to the City's Water Conservation Program and Drought Contingency Plan as amended from time to time and as adopted by the City Council and uniformly applied throughout the City's service area. RPG agrees to encourage water conservation and compliance with such program and plan.

- 6.5 Industrial Waste. Industrial waste, if any, received by the City from the RPG Property shall be subject to the provisions of the City's Industrial Waste Ordinance, as amended from time to time and as adopted by the City Council and uniformly applied throughout the City's service area. RPG further agrees to cooperate with the City to enforce any industrial waste pre-treatment requirements with respect to the RPG Property imposed on the City by the TCEQ or the United States Environmental Protection Agency.
- 6.6 Service. The City is not obligated to provide retail water or wastewater service to any lot unless a subdivision plat for such lot has been filed in the real property records of Collin County and all fees required pursuant to this Agreement have been paid or credited with respect to such lot. Interim or temporary water or wastewater service for construction purposes only maybe provided during construction.
- Solid Waste/Trash Collection. To the extent allowed by law, the City shall provide solid waste/trash collection services to each customer located within the RPG Property. The City shall charge the same rates to such customers as it charges similarly situated customers located within the City. Upon request by the City, MUD 1 will exercise its powers under Texas Water Code, Section 54.203 to establish a solid waste collection system within its boundaries under which the City provides the solid waste collection service, require use of the solid waste collection established by MUD 1, and contract with the City to be the exclusive provider of the solid waste collection service under the provisions of this Agreement and Texas Government Code, Chapter 791.
- 6.8 Police, Fire and Emergency Services.
 - (a) Fire and Emergency Services. In order for MUD 1 to contract for fire protection and emergency services, TCEQ approval of such contract must be obtained in accordance with the Texas Water Code, Section 49.351. RPG and the City agree to use their good faith efforts to negotiate and enter into such a contract pursuant to which the City will provide such services and MUD 1 will collect a tax or assessment to pay for such services (including, to the extent permitted by law, a provision allowing the City to discontinue water service to any customer who does not pay such taxes or assessment). If MUD 1 and the City are successful in negotiating such a contract (upon the condition that the City can provide the services on terms and conditions that are competitive with other sources of such services that are available to MUD 1), upon approval of TCEQ, MUD 1 shall place the required proposition on the ballot at the confirmation election for MUD 1, and shall encourage voters to approve such proposition. Thereafter, if approved by the voters, the Board of Directors of MUD 1 will enter into a contract with the City under which the City will provide firefighting and emergency services in accordance with the agreed upon terms and conditions. If MUD 1 does not contract with the City for fire protection and emergency services, the City shall have no obligation to provide such services within the boundaries of MUD 1. Neither MUD 1 nor RPG shall look to the County to provide fire protection and emergency services unless the County should otherwise agree in writing. In the event the TCEQ or voters of MUD 1 fail to approve the contract or proposition, respectively, the Parties agree to proceed with the creation of a PID or PIDs as

- provided in Section 3.2 hereof to enter into such contract with the City and levy and collect special assessments in support thereof.
- Police Services. RPG, MUD 1, and the City will use their good faith efforts to **(b)** negotiate and enter into a contract pursuant to which the City will provide police protection services (upon the condition that the City can provide such services on terms and conditions that are competitive with other sources of such services that are available to MUD 1). For purposes of this section, "other sources" shall not include the provision of services by the Collin County's sheriff's office to the RPG Property absent an interlocal agreement for such services acceptable to Collin County for sheriff's department service to the RPG Property at a service level, and at a fee, acceptable to MUD 1 and Collin County. If the City can provide police protection services on competitive terms and conditions, then RPG, MUD 1, and the City shall investigate alternatives to fund such services (including one or more homeowners associations organized within the RPG Property with mandatory fee authority). If MUD-1 does not contract with the City for police protection services, the City shall have no obligation to provide such services within the boundaries of MUD 1. Neither MUD 1 nor RPG shall look to the County to provide police protection services unless the County should otherwise agree in writing. In the event the TCEQ or voters of MUD 1 fail to approve the contract or proposition, respectively, the Parties agree to proceed with the creation of a PID or PIDs as provided in Section 3.2 hereof to enter into such contract with the City and levy and collect special assessments in support thereof.

ARTICLE VII TAXES AND ORDINANCES

MUD 1 is authorized to assess, levy and collect ad valorem taxes upon all taxable properties within its boundaries to provide for (i) the payment in full of the Obligations, including principal, redemption premium, if any, or interest on the Bonds and to establish and maintain any interest and sinking fund, debt service fund or reserve fund, (ii) for operation and maintenance purposes, and (iii) to make payments under contracts, all in accordance with applicable law. The Parties agree that nothing herein shall be deemed or construed to prohibit, limit, restrict or otherwise inhibit the district's authority to levy ad valorem taxes as the Board of Directors of MUD 1 from time to time may determine to be necessary. The City recognizes and agrees that all ad valorem tax receipts and revenues collected by MUD 1 shall become the property of MUD 1 and may be applied by MUD 1 to the payment of all proper debts, obligations, costs and expenses of MUD 1 and may be pledged or assigned to the payment of all or any designated portion of the principal or redemption premium, if any, or interest on the Bonds of otherwise in accordance with applicable law.

ARTICLE VIII DISSOLUTION OF THE DISTRICT

8.1 <u>Dissolution Prior to Retirement of Bonded Indebtedness.</u> The City and RPG recognize that, as provided in the laws of the State of Texas and this Agreement, the City has the right, by annexation of MUD 1 to abolish and dissolve MUD 1 and to acquire the Assets

and assume the Obligations. MUD 1 will continue to exist until the City decides to dissolve it; however, the City hereby agrees that it will not annex any of the territory within MUD 1, except for the limited purpose annexations contemplated by Section 3.1(k) of this Agreement, until the earlier of fifteen (15) years or until all of the Facilities required to serve at least one hundred percent (100%) of the usable land within MUD 1 are constructed and operational. By execution of this Agreement, RPG and MUD 1 request and petition the City to annex the territory within MUD 1, and any land added to MUD 1, subject to the condition that annexation will not occur or be effective until the date provided by this Section 8.1, and such request shall be irrevocable and coupled with an interest and binding upon RPG and its successor and assigns, including the ultimate consumer of the lots within MUD 1.

- 8.2 Contracts. All contracts, agreements, or other undertakings for personal or professional services or supplies entered into by MUD 1 that could extend beyond the term of this Agreement, excluding any reimbursement agreements, shall provide that in the event MUD 1 is dissolved by the City or by operation of law, the City shall have the unilateral right to terminate such contracts, agreements, or other undertakings, save and except for reimbursement agreements, effective on or after the date of dissolution without penalty or other payments. MUD 1 shall not enter into any contract, save and except for reimbursement agreements, which contain any provision other than the one described in the first sentence of this section, which is or becomes effective upon the dissolution of MUD 1 by the City.
- 8.3 Transition upon Dissolution. Upon dissolution of MUD 1, the City shall acquire the Assets and shall assume the Obligations. In the event all required findings and procedures for the dissolution of MUD 1 have been duly, properly and finally made and satisfied by the City, and unless otherwise mutually agreed by the City and MUD 1 pursuant to then existing law, MUD 1 agrees that its officers, agents and representatives shall be directed to cooperate with the City in any and all respects reasonably necessary to facilitate the dissolution of MUD 1 and the transfer of the Assets to, and the assumption of the Obligations by the City.

ARTICLE IX TERM OF AGREEMENT

9.1 Term and Effect. This Agreement shall remain in effect until the earlier of (i) the annexation of the RPG Property into the City, or (ii) fifteen (15) years from the Effective Date, provided that the Parties hereto may renew or extend this Agreement for successive fifteen (15) year periods, upon mutual agreement, so long as the total duration of the Agreement does not exceed forty-five (45) years.

ARTICLE X THIRD PARTY BENEFICIARIES

Except for (a) the successors and assigns of RPG, the East Commercial Property Owner and the West Commercial Property Owner as provided by Article XI and (b) Collin County solely with respect to the next to the last sentence of Section 6.8(a) and the next to the last

Page 27

March 12, 2007 Execution Final 016231.00010:1014072.015

sentence of Section 6.8(b) above, this Agreement is for the benefit of the Parties and MUD 1 and shall not be construed to confer any benefit on any other party except as expressly provided herein.

ARTICLE XI ASSIGNMENT OF AGREEMENT

The obligations of RPG, the East Commercial Property Owner and the West Commercial Property Owner under this Agreement are binding upon RPG, the East Commercial Property Owner and the West Commercial Property Owner and their successors and assigns as permitted by this Article, and any lien holder who forecloses a lien on the Property in whole or in part or who receives a deed in lieu of foreclosure to all or any part of the Property. RPG, the East Commercial Property Owner and the West Commercial Property Owner, and their successors and assigns ("Assignor"), shall have the right, from time to time, to sell, transfer, convey, donate, assign, pledge, mortgage, or encumber all or any part of Assignor's rights and obligations under this Agreement to any person or entity ("Assignee"), provided Assignor is not in breach of this Agreement at the time of such sale, transfer, etc. Upon approval by the City of such Assignee, which approval shall not be unreasonably withheld, conditioned or delayed (provided such Assignee assumes in writing the liabilities, responsibilities and obligations of Assignor under this Agreement to the extent so assigned, conveyed or transferred), Assigner shall be released from the liabilities, responsibilities and obligations hereof to the extent of the land involved in such sale, transfer, etc. or to the greater extent otherwise approved by the City. Notwithstanding the preceding, Assignor may, from time to time, sell, transfer, convey, donate, assign, pledge, mortgage, or encumber all or any part of Assignor's rights and obligations under this Agreement without the consent of the City provided the Assignee is an owner of land within MUD 1 and provided the Assignee agrees in writing to be bound by the terms and conditions of this Agreement (whereupon the Assignor shall be released from all liabilities, responsibilities, and obligations under this Agreement to the extent of the land conveyed to the Assignee).

ARTICLE XII MISCELLANEOUS PROVISIONS

Default: Remedies. No Party shall be in default under this Agreement until written notice 12.1 of such Party's alleged failure to perform has been given to all Parties to this Agreement and to MUD 1-(including a detailed description of the alleged failure) and until such Party has had a reasonable opportunity to cure the alleged failure (taking into consideration the nature and extent of the alleged failure, but in no event less than 30 days after the notice is given). Except as otherwise expressly provided by this Agreement, if a Party is in default under this Agreement, the exclusive remedies of the non-defaulting Parties shall be injunctive relief, mandamus, or specific performance specifying the actions to be taken by or prohibited of the defaulting Party and the actions, if any, permitted to be taken by the non-defaulting Party to remedy the default. Such relief shall be directed solely to the failed obligation and shall not address or include any activity or actions not directly related to the failed obligation. No default by any Party to this Agreement shall affect, in any way: (a) the validity of the creation of MUD 1 or any inclusions of land into MUD 1 that the City has consented to in this Agreement; or (b) the ability of MUD 1 to issue and sell its Bonds and distribute the proceeds thereof unless

MUD 1 is in default with respect to the "Consent Conditions" set forth Section 3.1 of this Agreement. If RPG is in default of its obligations to pay funds for the Water Facilities and Sewer Facilities (as set forth in Section 5.5(b) and Section 5.6(b) of this Agreement) or pay the park fees (as set forth in Section 2.6 of this Agreement), MUD 1 agrees that any Bond proceeds to which RPG is otherwise entitled in connection with the development of the RPG Property shall used by MUD 1 to first pay the amounts that RPG wrongfully failed to pay for the Water Facilities, Sewer Facilities, or park fees, and all lien holders of the RPG Property agree to such payment; provided, however, the City's right to such payment by MUD 1 is in addition to the other remedies available to the City under this Agreement.

- 12.2 Failure to Provide Water and/or Sanitary Sewer Service. Notwithstanding anything to the contrary herein, if the City is unable, despite its good faith, best efforts, to (a) enter into wholesale water and sanitary sewer contracts (with one or more regional providers of such services) capable of providing water and sanitary sewer service for Full Development in accordance with the Demand Projections, (b) provide water and sanitary sewer service for Full Development with the Demand Projections, or (c) perform any other obligation under this Agreement that is necessary to provide water and wastewater service for Full Development in accordance with the Demand Projections, RPG and/or MUD 1 shall have the right to obtain and provide such services from any available source or sources (upon such terms and conditions as RPG and/or MUD 1 shall determine, in their sole discretion) on a temporary basis until the City is capable of providing water and sanitary sewer services in accordance with this Agreement. Should it become necessary for RPG and/or MUD 1 to obtain or provide such temporary services, the City will use its good faith, best efforts to support RPG and/or MUD 1 including, but not limited to, the City's consent to the expansion of the TPDES Parmit and Interim STP and such other City consents as are reasonably required for RPG and/or MUD 1 to provide water and sanitary sewer service for Full Development in accordance with the Demand Projections. Nothing in this Section 12.2 is intended to constitute a relinquishment by the City of its CCNs covering the RPG Property.
- Force Majeure In the event any Party is rendered unable, wholly or in part, by force 12.3 majeure to carry out any of its obligations under this Agreement, other than any Party's obligations to pay funds to any other Party, then the obligations of such Party, to the extent affected by such force majeure and to the extent that due diligence is being used to resume performance at the earliest practicable time, shall be suspended during the continuance of any inability so caused, to the extent provided, but for no longer period. As soon as reasonably possible after the occurrence of the force majeure relied upon, the Party whose contractual obligations are affected thereby shall give notice and the full particulars of such force majeure to the other Parties. Such cause, as far as possible, shall be remedied with all reasonable diligence. The term "force majeure", as used herein, shall include without limitation of the generality thereof, acts of God, strikes, lockouts, or other industrial disturbances, acts of the public enemy, orders of any kind of the government of the United States or the State of Texas, or any civil or military authority, insurrections, riots, epidemics, landslides, lightning, earthquakes, fires, hurricanes, storms, floods, washouts, drought, arrests, restraint of government and people, civil disturbances, explosions, breakage or accidents to machinery, pipelines or canals, partial

or entire failure of water supply, and inability to provide water necessary for operation of the water and sanitary sewer systems hereunder, or of the City to receive wastewater, and any other inabilities of any Party, whether similar to those enumerated or otherwise, which are not within the control of the Party claiming such inability, which such Party could not have avoided by the exercise of due diligence and care and which the Party is proceeding promptly to cure. It is understood and agreed that the settlement of strikes and lockouts shall be entirely within the discretion of the Party having the difficulty, and that the above requirement that any force majeure shall be remedied with all reasonable dispatch shall not require the settlement of strikes and lockouts by acceding to the demands of the opposing party or parties when such settlement is unfavorable to it in the judgment of the Party having the difficulty; provided, however, the term "force majeure" does not include a down turn in the real estate market, an increase in interest rates, or the inability of RPG to obtain financing.

- 12.4 Approvals and Consents. Approvals or consents required or permitted to be given under this Agreement shall be evidenced by an ordinance, resolution or order adopted by the governing body of the appropriate Party or by a certificate executed by a person, firm or entity previously authorized to give such approval or consent on behalf of the Party. Approvals and consents shall be effective without regard to whether given before or after the time required for giving such approvals or consents.
- 12.5 Notices. Any notice or other communication required by this Agreement to be given, provided, or delivered to a Party shall be in writing addressed to the Parties as set forth below. Notices shall be considered "given" for purposes of this Agreement: (a) if by Certified Mail, five business days after deposited with the U.S. Postal Service, Certified Mail, return Receipt Requested; (b) if by private delivery service (e.g., FedEx or UPS), on the date delivered to the notice address as evidenced by a receipt signed by any person at the notice address; or (c) if by any other means (including, but not limited to, FAX and E-mail), when actually received by the Part at the notice address.

If to the City, to:

City of Celina, Texas c/o City Administrator 302 West Walnut Celina, Texas 75009 FAX: 972-382-4041

If to MUD 1, to:

Cøllin County Municipal Utility District No. 1 Co Coats, Rose, Yale, Ryman & Lee, P.C. 2 Lincoln Plaza, Suite 1300 Dallas, Texas 75242 FAX: 713-890-3924

If to RPG, to:

Republic Property Group c/o Mark Wagner 8401 N. Central Expressway, Suite 350 Dallas, Texas 75225 FAX: 214-292-3411

with copy to:

Forestar (USA) Real Estate Group Inc. c/o Tom Burleson 14755 Preston Road, Suite 710 Dallas, Texas 75254 FAX: 972-702-8372

If to the East Commercial Property Owner:

Lucas Celina 209, Ltd., A Texas limited partnership c/o Rex Glendenning 2828 East Trinity Mills Road, Suite 100 Carrollton, Texas 75006 FAX: 972-250-1020

If to the West Commercial Property Owner:

Central Frisco, Ltd., A Texas limited partnership c/o Rex Glendenning 9400 North Central Expressway, Suite 1616 Dallas, Texas 75231 FAX: 972-250-1020

Each Party has the right to change, from time to time, its notice addresses by giving at least 10 days written notice to the other Parties. If any time period provided in this Agreement ends on a Saturday, Sunday, or legal holiday, the period shall be extended to the first Business day following such Saturday, Sunday, or legal holiday.

- 12.6 No Additional Waiver Implied. The failure of any Party to insist upon strict performance of any provision of this Agreement shall not be construed as a waiver of the future performance of such provision by the other Parties.
- 12.7 <u>Reservation of Rights</u>. All rights, powers, privileges and authority of the Parties hereto not restricted or affected by the express terms and provisions hereof are reserved by the Parties and, from time to time, may be exercised and enforced by the Parties.
- 12.8 Merger. Except to the extent of other written agreements entered into by RPG contemporaneous with or subsequent to this Agreement, this Agreement embodies the

Page 3 l

March 12, 2007 Execution Final 016231.00010:1014072.015

entire understanding between the Parties and there are no other representations, warranties or agreements between the Parties covering the subject matter of this Agreement.

- 12.9 <u>Captions</u>. The captions of each section of this Agreement are inserted solely for convenience and shall never be given effect in construing the duties, obligations or liabilities of the Parties hereto or any provisions hereof, or in ascertaining the intent of any Party, with respect to the provisions hereof.
- 12.10 <u>Interpretations</u>. This Agreement and the terms and provisions hereof shall be liberally construed to effectuate the purposes set forth herein and to sustain the validity of this Agreement.
- 12.11 Severability. If any provision of this Agreement or the application thereof to any person or circumstances is ever judicially declared invalid, such provision shall be deemed severed from this Agreement and the remaining portions of this Agreement shall remain in effect. In the event that the TCEQ or any court of competent jurisdiction determines that any provision of this Agreement is beyond the scope of the Texas Water Code, the City, RPG, the East Commercial Property Owner, the West Commercial Property Owner and MUD 1 agree to immediately amend this Agreement to conform to such ruling or decision.
- Amendments. This Agreement may only be amended by a resolution or ordinance of the City and a written agreement signed by RPG, the East Commercial Property Owner, and the West Commercial Property Owner and, upon execution of the MUD 1 acknowledgment, MUD 1, and no City officer or official is authorized or empowered to vary or waive the terms of this Agreement absent such amendment. This Agreement, as it applies to the RPG Property, may be amended without the consent of the East Commercial Property Owner or the West Commercial Property Owner so long as such amendment does not affect the rights and obligations of the East Commercial Property Owner or the West Commercial Property Owner under this Agreement. This Agreement, as it applies to the Commercial Property, may be amended without the consent of RPG so long as such amendment does not affect the rights and obligations of RPG under this Agreement.
- Expenses in Gonsenting to Creation of MUD 1. The Parties acknowledge that the predecessors in interest to RPG reimbursed the City \$175,000 for actual third-party costs and expenses paid or incurred by the City in connection with the petition for consent to create MUD 1 as filed with the City and dated August 19, 2004, and all actions relating to MUD 1 occurring after that date; and reimbursed Collin County \$35,000 for similar expenses. RPG agrees to reimburse the City up to \$15,000 for actual third party costs and expenses paid or incurred by the City since December 1, 2006 relating to RPG's request to amend this Agreement and proposal to change the law applicable to MUD 1 and RPG shall pay such amounts within twenty days after receipt of an invoice or statement from the City showing such costs and expenses.

12.14 Binding Obligation; Releases; Estoppel.

- (a) Binding Obligation. This Agreement shall bind and inure to the benefit of the Parties hereto, and their permitted successors and assigns. Subject to the limitations contained in Section 12.14(b) below, upon recordation of this Agreement (but not the memorandum thereof described below) in accordance with this subsection, this Agreement shall bind and constitute a covenant running with the Property. This Agreement shall be recorded in the Deed Records of Collin Country, Texas within 10 days after the Effective Date. As required by HB 1197 and Section 212.172(f) of the Texas Local Government Code, this Agreement is binding on the City, RPG, the East Commercial Property Owner, the West Commercial Property Owner and MUD 1 and on their respective successors and assigns for the term of this Agreement; however, pursuant to the same statutory authority, this Agreement is not binding on, and does not create any encumbrance to title as to, any end-buyer of a fully developed and improved lot within the RPG Property or the Commercial Property except for regulations that apply to specific lots and the consent to annexation. For purposes of this Agreement, the Parties agree as follows: (1) that the term "end-buyer" or "ultimate consumer" means any owner, lessee, or occupant; (2) that term "fully developed and improved lot" means any lot, regardless of proposed use, for which the City has approved a final plat; and (3) that the regulations that apply to specific lots" include the following sections of this Agreement: Section 2.1, Applicable Regulations; Section 2.5, Dedication of Road Right-of-Way; Section 2.6, Park Dedication Fees; Section 2.8, Site for Elevated Water Storage Tank; Section 2.10, Waiver; Section 6.3, Rates; Section 6.4, Water Conservation; Section 6.5, Industrial Waste; Section 6.7, Solid Waste/Trash Collection; Section 6.8; Police, Fire, and Emergency Services; and Section 12.14, Binding Obligation; Releases; Estoppel,
- (b) Commercial Property. Except as provided by this section, this Agreement shall not be binding upon or constitute a covenant running with the Commercial Property. The following, and only the following, sections of this Agreement apply to are binding upon, and constitute a covenant running with the Commercial Property: the Recitals; Section 1.1, Definitions; Section 2.1, Applicable Regulations; Section 2.2, Development Fees and Charges; Section 2.3, Building Permits; Section 2.5, Dedication of Road Right-of-Way; Section 2.7, Sanitary Sewer and Trail Easements; Section 2.8, Site for Elevated Water Storage Tank, Section 2.9, Site for Public Safety Facility; Section 2.10, Waiver, Section 5.5(c), Water Facilities, Right of Way; Section 5.6(c), Sewer Facilities, Right of Way; Article IX, Term of Agreement; Article X, Third Party Beneficiaries; Article XI, Assignment of Agreement; Section 12.1, Default; Remedies; Section 12.3, Force Majeure; Section 12.4, Approvals and Consents; Section 12.5, Notices; Section 12.6, No Additional Waiver Implied; Section 12.7, Reservation of Rights; Section 12.8, Merger; Section 12.9, Captions; Section 12.10, Interpretations; Section 12.11, Severability; Section 12.12, Amendments; Section 12.14, Binding Obligation; Releases; Estoppel; Section 12.15, Authority; and Section 12.17, Waiver of Governmental Immunity.

- (c) Releases. From time to time the applicant for any final plat (or the owner of the land covered by any final plat) may request, in writing, that the City execute, in recordable form, a release of this Agreement with respect to any portion of the Property covered by an approved final plat (subject, however, to the continuing applicability of the "regulations that apply to specific lots" as identified above); and if the final plat has been approved, the City shall evidence such release by a statement included on the face of the approved final plat (provided; however, the failure of the approved final plat to include such an express release shall not adversely affect the automatic release provided by this Agreement).
- (d) <u>Estoppel Certificates</u>. From time to time upon written request by any seller or purchaser of property within the Property the City shall execute a written estoppel certificate to such seller or purchaser stating, if true that the City has not given or received any written notices alleging any events of default under this Agreement, provided, however, the City may charge up to \$200 per estoppel certificate.
- 12.15 <u>Authority</u>. By executing below, the Parties agree that they have all necessary authority to enter into this Agreement, including any necessary approval by partners, directors or council members.
- 12.16 <u>Interlocal Agreement</u>. Upon MUD 1 acknowledging this Agreement pursuant to the provisions of Section 3.1(a) hereof, this Agreement shall constitute an Interlocal Agreement entered into between MUD and the City pursuant to Chapter 791, Texas Government Code, as amended.
- 12.17 Waiver of Government Immunity. By executing this Agreement, the City and MUD 1 waive sovereign immunity from suit for the purpose of enforcing this Agreement.
- 12.18 Construction and Venue. This Agreement is a contract made under and shall be construed in accordance with and governed by the laws of the United States of America and the State of Texas, as such laws are now in effect and venue for any action shall lie only in Collin County, Texas.
- Service to the Light Pamily Property. The Trust Property is located within an area for which the City has a certificate of convenience and necessity to provide retail water and sanitary sewer service. If and when the owners of the Trust Property desire water and sanitary sewer service for the Trust Property, the owner should file an application for service with the City. If, however, upon the filing of such application it is determined that the City is unable to provide the requested service as and when requested, and if upon the filing of such application MUD 1 has the ability to provide such service, then MUD 1 shall be allowed to provide such service, on a temporary basis, until such time as the City is able to do so. Nothing in this Section 12.19 is intended to constitute a relinquishment by the City of its CCNs covering the Trust Property. If necessary or convenient for the City to provide retail water or sewer service to the Trust Property, RPG, the East Commercial Property Owner, the West Commercial Property Owner and MUD 1 consent to using Water Facilities and Sewer Facilities easements and streets located within the Property.

12.20 Exhibits. The exhibits attached to this Agreement are incorporated as part of this Agreement for all purposes as if set forth in full in the body of this Agreement

[REMAINDER OF PAGE INTENTIONALLY LEFT BLANK]



Page 35

March 12, 2007 Execution Final 016231.00010:1014072.015

IN WITNESS WHEREOF, the Parties hereto have executed this agreement in multiple copies, each of equal dignity.

Accepted and executed as of the 12th day of March, 2007.

City of Celina, Texas

Corbett Howard, Mayor

STATE OF TEXAS COUNTY OF COLLIN

§ §

HEATHER PIMM

Notary Public, State of Texas My Commission Expires August 31, 2008

This instrument was acknowledged before me on this 12th day of March, 2007, by Corbett Howard, Mayor, City of Celina, Texas, on behalf of said city.

Notary Rublic in and for the State of

Accepted and executed as of the 12th day of March, 2007.

Forestar/RPG Land Company LLC,

a Texas limited liability company

By: RJM/CELINA, L.P., a Texas limited partnership, Manager

> By: RJM/CELINA GP, INC., a Texas corporation, General Partner

> > stauss

STATE OF TEXAS COUNTY OF COLLIN

This instrument was acknowledged before me this 12th day of March, 2007, by __ Pichard C. Strauss, Chairman ISES of RJM/Celina GP, Inc., a Texas corporation, general partner of RJM/Celina, L.P., a Texas limited partnership, manager of Forestar/RPG Land Company LLC, a Texas limited liability company, on behalf of said limited liability company.

Notary Public in and for the State of

Texas

HEATHER PERKINS Notary Public State of Texas Comm. Expires 03-02-2008

Accepted and executed as of the $\cancel{\cancel{5}}$ day of May, 2007. Lucas Celina 209, Ltd., A Texas limited partnership Title: STATE OF TEXAS **COUNTY OF DALLAS** This instrument was acknowledged before me this for Lucas Celini partnership, on behalf of said limited partnership day of May, 2007, by for Lucas Celina 209, Ltd., A Texas limited Pablic in and for the State of Texas HEATHER PIMM Notary Public, State of Texas My Commission Expires August 31, 2008

> March 12, 2007 Execution Final 016231.00010:1014072.015

Accepted and executed as of the	12 day of March, 2007.
	Central Frisco, Ltd., A Texas limited partnership By A-LR General, LC, general pairher By: Name: Green Attlen Title: Co-Hanager
STATE OF TEXAS SCOUNTY OF COLLIN Dallas. §	
This instrument was acknowledge Allen, Co-Manne partnership, on behalf of said limited partnersh	for Central Frisco, Ltd., A Texas limited

CITY OF CELINA, TEXAS ORDINANCE 2011-45

AN ORDINANCE OF THE CITY COUNCIL OF CELINA, TEXAS, AMENDING THE CITY'S CODE OF ORDINANCES, APPENDIX A: FEE SCHEDULE: ARTICLE A5.000 UTILITY RATES AND CHARGES, SECTION A5.002 WATER RATES AND SECTION A5.003 SEWER RATES; PROVIDING FOR INCORPORATION OF PREMISES; PROVIDING FINDINGS; PROVIDING FOR AMENDMENT TO THE CODE OF ORDINANCES; PROVIDING FOR A CUMULATIVE REPEALER CLAUSE; PROVIDING FOR SAVINGS; PROVIDING FOR SEVERABILITY; PROVIDING FOR PUBLICATION; PROVIDING FOR ENGROSSMENT AND ENROLLMENT; AND PROVIDING AN EFFECTIVE DATE.

WHEREAS, the City of Celina is a Home Rule Municipality located in Collin County and Denton County, Texas, created in accordance with the provisions of the Texas Local Government Code and operating pursuant to the enabling legislation of the State of Texas and the Celina City Charter; and

WHEREAS, the City Council, in the exercise of its legislative discretion has concluded that adoption of the revised construction fees and miscellaneous fees as provided herein is in the best interest of the City, and that that City's Code of Ordinances, Appendix A: Fee Schedule, Article A5.000 Utility Rates and Charges, Section A5.002 Water Rates and Section A5.003 Sewer Rates should be amended.

NOW, THEREFORE, BE IT ORDAINED BY THE CITY COUNCIL OF THE CITY OF CELINA, TEXAS:

SECTION 1 INCORPORATION OF PREMISES

The above and foregoing premises are true and correct and are incorporated herein and made a part hereof for all purposes.

SECTION 2 FINDINGS

After due deliberations the City Council has concluded that the adoption of this Ordinance is in the best interest of the City of Celina, Texas and of the public health, safety and welfare.

SECTION 3 AMENDMENT

"3.01 A5.002 That Appendix A: Fee Schedule, Article A5.000 Utility Rates and Charges, Section, A5.002 Water Rates, Subsection (a) and (b), and Section A5.003 Sewer Rates, Subsection (a) and (b) are amended as follows:

A5.002 Water rates

(a) Residential.

(1) First 2,000 gallons (Minimum):		
A. 5/8 and 3/4inch meter		\$22.25
B. 1 inch meter		\$38.93
C. 1 ½ inch meter		\$77.87
D. 2 inch meter		\$124.59
(2) 2,001 to 10,000 gallons	\$4.96	per 1,000 gallons
(3) 10,001 to 20,000 gallons	<i>\$7.44</i>	per 1,000 gallons
(4) 20,001 to 30,000 gallons	\$8.68	per 1,000 gallons

\$12.40 per 1,000 gallons

(b) Commercial.

(5) 30,001 and above gallons

(1) First 2,000 gallons (Minimum):	
A. 5/8 and 3/4 inch meter	\$27.81
B. 1 inch meter	\$48.67
C. 1 ½ inch meter	<i>\$97.34</i>
D. 2 inch meter	<i>\$155.74</i>
E. 3 inch meter	\$233.60
F. 4 inch meter	<i>\$389.34</i>

(2) 2,001 to 10,000 gallons	\$4.96 per 1,000 ga	llons
(3) 10,001 to 20,000 gallons	\$7.44 per 1,000 ga	llons
(4) 20,001 to 30,000 gallons	\$8.68 per 1,000 ga	llons
(5) 30,001 and above gallons	\$12.40 per 1,000 ga	illons

A5.003 Sewer rates

(a) Residential.

(1) First 2,000 gallons (Minimum):	
A. 5/8 and 3/4inch meter	\$20.60
B. 1 inch meter	\$38.63
C. 1 ½ inch meter	\$72.10
D. 2 inch meter	\$123.60

(2) 2,001 to 14,000 gallons	<i>\$5.73</i>	per 1,000 gallons
(3) Usage fees cap at 14,000 gallons		

(b) Commercial.

(1) First 2,000 gallons (Minimum):

A.	5/8 and 3/4 inch meter	\$25.75
В.	1 inch meter	\$48.29
<i>C</i> .	1 ½ inch meter	\$90.13
D.	2 inch meter	\$154.50
E.	4 inch meter	\$386.25

20271

Page

3.02 All other articles, chapters, sections, paragraphs, sentences, phrases and words are not amended but are hereby ratified and affirmed."

SECTION 4 CUMULATIVE REPLEALER CLAUSE

This Ordinance shall be cumulative of all other Ordinances and shall not repeal any of the provisions of such Ordinances except for those instances where there are direct conflicts with the provisions of this Ordinance. Ordinances, or parts thereof, in force at the time this Ordinance shall take effect and that are inconsistent with this Ordinance are hereby repealed to the extent that they are inconsistent with this Ordinance. Provided however, that any complaint, action, claim or lawsuit which has been initiated or has arisen under or pursuant to such other Ordinances on this date of adoption of this Ordinance shall continue to be governed by the provisions of such Ordinance and for that purpose the Ordinance shall remain in full force and effect.

SECTION 5 SAVING CLAUSE

All rights and remedies of the City of Celina, Texas are expressly saved as to any all violations of this provision of any other ordinance affecting the City's Code of Ordinances, Appendix A: Fee Schedule, Article A5.000 Utility Rates and Charges which have secured at the time of the effective date of this Ordinance; and, as to such accrued violations and all pending litigation, both civil and criminal, whether pending in court or not, under such ordinances same shall not be affected by this Ordinance but maybe prosecuted until final disposition by the court.

SECTION 6 SEVERABILTY

The provisions of the Ordinance are severable. However, in the event this Ordinance or any procedure provided in this Ordinance becomes unlawful, or is declared or determined by a judicial, administrative or legislative authority exercising its jurisdiction to be excessive, unenforceable, void, illegal or otherwise inapplicable, in while in part, the remaining and lawful provisions shall be of full force and effect and the City shall promptly promulgate new revised provisions in compliance with the authority's decisions or enactment.

SECTION 7 PUBLICATION

The City Secretary of the City of Celina is hereby directed to publish in the Official Newspaper of the City of Celina the Caption and Effective Date of this Ordinance as required by Section 52.013 of the Local Government Code.

20272

Page 3

SECTION 8 ENGROSSMENT AND ENROLLMENT

The City Secretary is hereby directed to engross and enroll this Ordinance by copying the descriptive caption in the minutes of the City Council and by filing this Ordinance in the Ordinance records of the City.

This Ordinance shall become effective after its date of passage in accordance with law.

AND IT IS SO ORDAINED

PASSED AND APPROVED by the City Council of the City of Celina, Texas this 12th day of December, 2011.

In Lewis, Mayor city of Celina, Texas

ATTEST:

Vicki Faulkner, City Secretary

City of Celina, Texas

[SEAL]

APPROVED AS TO FORM:

City Attorney

City of Celina, Texas

20273

Page 20273

CITY OF CELINA, TEXAS

ORDINANCE 2017-137

AN ORDINANCE OF THE CITY COUNCIL OF THE CITY OF CELINA, TEXAS, AMENDING THE CITY'S CODE OF ORDINANCES, APPENDIX A: FEE SCHEDULE ADOPTING REVISED FEES FOR BUILDING PERMITS, UTILITY RATES, ZONING AND LAND USE FEES, AND **DEVELOPMENT AGREEMENT** FEES: **PROVIDING** INCORPORATION OF PREMISES: **PROVIDING FINDINGS:** PROVIDING FOR AMENDMENT TO THE CODE OF ORDINANCES; PROVIDING A CUMULATIVE REPEALER CLAUSE; PROVIDING FOR SAVINGS; PROVIDING FOR SEVERABILITY; PROVIDING FOR PENALTY, PROVIDING FOR PUBLICATION; PROVIDING FOR **ENGROSSMENT** AND ENROLLMENT; AND PROVIDING AN EFFECTIVE DATE.

WHEREAS, the City of Celina is a home rule municipality located in Collin County and Denton County, Texas created in accordance with the provisions of the Texas Local Government Code, the Texas Constitution and operating pursuant to the enabling legislation of the state of Texas; and

WHEREAS, the City Council of the City of Celina, Texas is empowered under Local Government Code 54.001 to do all acts and make all regulations which may be necessary or expedient for the promotion of the public health, safety and general welfare; and

WHEREAS, the City has enacted a schedule of fees in order to enact a comprehensive update of such fees; and

WHEREAS, the City has determined it is in the public interest to set a fee for tree replacement credits.

NOW, THEREFORE, BE IT ORDAINED BY THE CITY COUNCIL OF THE CITY OF CELINA, TEXAS

SECTION 1 INCORPORATION OF PREMISES

The above and foregoing premises are true and correct and are incorporated herein and made a part hereof for all purposes.

SECTION 2 FINDINGS

After due deliberations the City Council has concluded that the adoption of this Ordinance is in the best interest of the City of Celina, Texas and of the public health, safety and welfare

SECTION 3 AMENDMENTS

- 3.01 That the City of Celina Code of Ordinances, Appendix A: <u>Fee Schedule</u>; Article A3.000: <u>Building Related Fees</u>; Section A3.001: <u>Building permits and inspections</u>; contactor <u>registration</u>, subsection (a) is hereby amended to read as follows:
- "(a) New Residential Building permits.
- (1) Residential, new construction: Current ICC Square Foot Construction Costs Table Fee for Construction Types (Gross Area X Square Foot Construction Cost X Permit Fee Multiplier 75 % (.0075) = Permit Fee)
- (2) Irrigation fee: \$150.00
- (3) T-Pole Fee: \$30.00
- (4) Fence fee: \$75.00
- (5) Certificate of Occupancy: \$50.00"
- 3.02 That the City of Celina Code of Ordinances, Appendix A: <u>Fee Schedule</u>; Article A3.000: <u>Building Related Fees</u>; Section A3.001: <u>Building permits and inspections</u>; contactor registration, subsection (v)(2) <u>Plan review fee</u> is hereby amended to read as follows:
 - "(v) (2) For One Two Family Dwelling
 - 1. New Construction: \$250.00
 - 2. Additions or alternations: \$100.00
 - 3. Revised Plans Review Fee: \$175.00"
- 3.03 That the City of Celina Code of Ordinances, Appendix A: <u>Fee Schedule</u>; Article A5.000: <u>Utility Rates and Charges</u>; Section A5.002: <u>Water rates</u>, subsection (a) is hereby amended to read as follows:

"(a) Residential.

- (1) First 2,000 gallons (minimum);
 - (A) 5/8 and 3/4- inch meter: \$23.15.
 - (B) 1-inch meter: \$38.93
 - (C) 1-1/2-inch meter: \$77.87
 - (D) 2-inch meter: \$124.59
- (2) 2,001 to 10,000 gallons: \$5.06 per 1,000 gallons.
- (3) 10,001 to 20,000 gallons: \$7.66 per 1,000 gallons.
- (4) 20,001 to 30,000 gallons: \$9.02 per 1,000 gallons.
- (5) 30,001 and above gallons: \$ 13.02 per 1,000 gallons."

3.04 That the City of Celina Code of Ordinances, Appendix A: <u>Fee Schedule</u>; Article A5.000: <u>Utility Rates and Charges</u>; Section A5.002: <u>Water rates</u>, subsection (b) is hereby amended to read as follows:

"(b) Commercial.

- (1) First 2,000 gallons (minimum):
 - (A) 5/8 and 3/4-inch meter: \$27.81
 - (B) 1-inch meter: \$48.67.
 - (C) 1-1/2-inch meter: \$97.34.
 - (D) 2-inch meter: \$155.74.
 - (E) 3-inch meter: \$233.60.
 - (F) 4-inch meter: \$389.34
- (2) 2,001 to 10,000 gallons: \$5.06 per 1,000 gallons.
- (3) 10,001 to 20,000 gallons: \$7.66 per1,000 gallons.
- (4) 20,001 to 30,000 gallons: \$9.02 per 1,000 gallons.
- (5) 30,001 and above gallons: \$ 13.02 per 1,000 gallons."
- 3.05 That the City of Celina Code of Ordinances, Appendix A: <u>Fee Schedule</u>; Article A5.000: <u>Utility Rates and Charges</u>; Section A5.003: <u>Sewer rates</u>, subsection (a) is hereby amended to read as follows:

"(a) Residential.

- (1) First 2,000 gallons (minimum):
 - (A) 5/8 and 3/4-inch meter: \$21.50
 - (B) 1-inch meter: \$38.63
 - (C) 1-1/2-inch meter: \$72.10
 - (D) 2-inch meter: \$123.60
- (2) 2,001 to 14,000 gallons: \$5.84 per 1,000 gallons
- (3) Usage fees cap at 14,000 gallons."
- 3.06 That the City of Celina Code of Ordinances, Appendix A: <u>Fee Schedule</u>; Article A5.000: <u>Utility Rates and Charges</u>; Section A5.003: <u>Sewer rates</u>, subjection (b) is hereby amended to read as follows:

"(b) <u>Commercial.</u>

- (1) First 2,000 gallons (minimum):
 - (A) 5/8 and 3/4-inch meter: \$25.75
 - (B) 1-inch meter: \$48.29
 - (C) 1-1/2-inch meter: \$90.13
 - (D) 2-inch meter: \$154.50
 - (E) 4-inch meter: \$386.25
- (2) 2,001 and above gallons: \$5.84 per 1,000 gallons."

3.07 That the City of Celina Code of Ordinances, Appendix A: <u>Fee Schedule</u>; Article A5.000: <u>Utility Rates and Charges</u>; Section A5.004: <u>Garbage collection</u> shall be amended to read as follows:

"Sec. A5.004 Garbage collection

(1) Trash: \$8.46

(2) Recycling: \$2.84

(3) Extra Cart: \$5.15

- 3.08 That the City of Celina Code of Ordinances, Appendix A: Fee Schedule; Article A6.000: Subdivision Zoning and Land Usage Fees; Section A6.008: Professional fees for review of land use related permits is hereby amended by adding a new subsection (b)(3) which shall read as follows:
- "(b) (3) Residential Subdivision Plan Review (up to 3 reviews, does not include HH, TIA, Etc. Reviews).
 - 1. 0 100 lots = \$75.00 Per Lot
 - 2. 101 200 lots = \$65.00 per lot
 - 3. 201 300 lots = \$55.00 per lot
 - 4. Greater than 300 lots = \$45.00 per lot

Fourth review or more are subject to an additional \$1000.00 review fee per review at the discretion of the Director of Engineering."

- 3.09 That the City of Celina Code of Ordinances, Appendix A: Fee Schedule; Article A6.000: Subdivision Zoning and Land Usage Fees; Section A6.014: Development agreement fees for Special Taxing Districts, Assessment Districts, Tax Increment Reinvestment Zones (TIRZ), or Tax Reimbursements & Economic Development Incentives is hereby amended to read as follows:
- "Sec. A6.014 Development agreement fees for Special Taxing Districts, Assessment Districts, Tax Increment Reinvestment Zones (TIRZ), or Tax Reimbursements & Economic Development Incentives.
- (a) A \$2,500 (\$5000 if it includes PID or TIRZ) fee, plus the cost of fees for professional review, including but not limited to legal, engineering, land planning, and financial analysis shall be paid at the time of request for each development agreement application and amendments.
- (b) \$5,000 Development Agreement deposit with Escrow agreement."
- 3.10 All other articles, chapters, divisions, sections, subsections, paragraphs, sentences, subsections, phrases and words are not amended but are hereby ratified and affirmed.

SECTION 4 CUMULATIVE REPEALER CLAUSE

This Ordinance shall be cumulative of all other Ordinances and shall not repeal any of the provisions of such Ordinances except for those instances where there are direct conflicts with the provisions of this Ordinance. Ordinances, or parts thereof, in force at the time this Ordinance shall take effect and that are inconsistent with this Ordinance are hereby repealed to the extent that they are inconsistent with this Ordinance. Provided however, that any complaint, action, claim or lawsuit which has been initiated or has arisen under or pursuant to such other Ordinances on this date of adoption of this Ordinance shall continue to be governed by the provisions of such Ordinance and for that purpose the Ordinance shall remain in full force and effect.

SECTION 5 SAVINGS CLAUSE

All rights and remedies of the City of Celina, Texas are expressly saved as to any and all violations of the provisions of any other ordinance affecting fees which have secured at the time of the effective date of this ordinance; and, as to such accrued violations and all pending litigation, both civil and criminal, whether pending in court or not, under such ordinances same shall not be affected by this Ordinance but may be prosecuted until final disposition by the court.

SECTION 6 SEVERABILITY

The provisions of the Ordinance are severable. However, in the event this Ordinance or any procedure provided in this Ordinance becomes unlawful, or is declared or determined by a judicial, administrative or legislative authority exercising its jurisdiction to be excessive, unenforceable, void, illegal or otherwise inapplicable, in while in part, the remaining and lawful provisions shall be of full force and effect and the City shall promptly promulgate new revised provisions in compliance with the authority's decisions or enactment.

SECTION 7 PENALTY

Any person, firm or corporation violating any of the provisions or terms of this ordinance or of the Code of Ordinances as amended hereby, shall be subject to the same penalty as provided for in the Code of Ordinances of the City of Celina, and upon conviction shall be punished by a fine not to exceed Two Thousand Dollars (\$2,000) for each offense, and a separate offense shall be deemed committed upon each day during or on which a violation occurs and continues.

If the governing body of the City of Celina determines that a violation of this Ordinance has occurred, the City of Celina may bring suit in district court to enjoin the person, firm, partnership, corporation, or association from engaging in the prohibited activity.

SECTION 8 PUBLICATION CLAUSE

The City Secretary of the City of Celina is hereby directed to publish in the Official Newspaper of the City of Celina the Caption, and Effective Date Clause of this Ordinance as required by Section 52.013 of the Local Government Code.

SECTION 9 ENGROSSMENT AND ENROLLMENT

The City Secretary is hereby directed to engross and enroll this Ordinance by copying the descriptive Caption in the minutes of the City Council and by filing this Ordinance in the Ordinance records of the City.

SECTION 10 EFFECTIVE DATE

This Ordinance shall become effective from and after its date of passage in accordance with law.

AND IT IS SO ORDAINED.

PASSED AND APPROVED by the City Council of the City of Celina, Texas this 12th day of December, 2017.

Sean Terry, Mayor City of Celina, Texas

ATTEST:

Vicki Faulkner, City Secretary City of Celina, Texas

[SEAL]


APPROVED AS TO FORM


Lance Vanzant, City Attorney City of Celina, Texas


 CITY OF SOMERTON
 Rate Summary
 Page of Dates
 1

 Report Dates
 07/01/2017 to 07/31/2017
 Aug 17, 2017 of 01 03PM


Rate Number	Rate Description	Service	Number of Customers	Number of Units	Base/Minimum	Excess Amount	Adjustments	Total Amount	Usage
101	WATER TABLE	WA	3,487	3,489 0000	39,525 85	80,347 02	162 6 0-	119,710 27	49,517
102	COMMERCIAL WATER	WA	83	91 0000	1,158 55	6,101 60	00	7,260 15	2,600
103	WATER MULTI FAMILY & TRAILERS	WA	42	49 0000	539 22	8,539 02	00	9,078 24	3,601
118	WATER MESA ORANGE GROVE	WA	267	267 0000	1,583 80	5,357 35	19-	6,940 96	2,512
311	SEWER	sw	3,291	3,343 0000	120,494 73	00	114 63-	120,380 10	115
312	SEWER COMMERCIAL	SW	75	82 0000	1,590 80	6,343 52	00	7,934 32	1,934
313	SEWER FOR MULTI FAM & TRAILERS	sw	43	516 0000	18,834.00	00	00	18,834 00	516
521	GARBAGE	GB	3,320	3,369.0000	54,333 10	00	51 35-	54,281 75	1,235
526	GARBAGE	GB	1	1 0000	32 66	00	.00.	32 66	1
541	1 CONT/2 PU	GB	1	1 0000	47 74	00	.00.	47 74	1
561	2 YARD - 2 PU PER WK	GB	35	35 0000	2,365 30	00	.00	2,365 30	13
562	2 YARD - 3 PU PER WK	GB	2	5.0000	506 80	00	.00	506 80	5
566	4 YARD - 2 PU PER WK	GB	20	23 0000	3,108 45	00	.00	3,108 45	15
567	4 YARD - 3 PU PER WK	GB	4	7 0000	1,419 11	00	.00	1,419 11	6
569	4 YARD - 5 PU PER WK	GB	6	8 0000	2,703 04	.00	.00	2,703 04	8
571	6 YARD - 2 PU PER WK	GB	4	4 0000	810 92	00	.00	810 92	4
572	6 YARD - 3 PU PER WK	GB	3	4 0000	1,216 36	00	.00	1,216.36	4
576	GB - 2 - 6 YRD & 1 - 4 YRD	GB	1	1 0000	540 61	00	.00	540 61	1
577	2 YARD - 1 PU PER WK	GB	1	1 0000	33 79	00	00	33 79	1
578	4 YARD - 1 PU PER WK	GB	1	1 0000	67 58	00	00	67 58	1
599	2 YRD 1 PU PER WK	GB	9	9 0000	304 11	00	00	304 11	4
1501	SALES TAX	ST	3,853	3,853 0000	00	14,318 48	12 46-	14,306.02	0
1702	SUPERFUND TAX	SF	3,678	3,678 0000	00	379 14	35-	378 79	58,021
1901	PENALTY	PE	1,166	1,166 0000	00	2,104 12	40 00-	2,064 12	0
2001	DELINQT ACCT SERVICE CHARGE	DA	136	136 0000	5,240 00	00	321 64-	4,918 36	0
Gr	and Totals		19,529	20,139 0000	256,456 52	123,490 25	703 22-	379,243 55	120,115






























































Attn: Mr. Jason Laumer

City Manager City of Celina 142 N. Ohio Celina, TX 75009 INVOICE #:

010-38175 INVOICE DATE: 6/18/2018

PROJECT #:

107658 **NET 30 DAYS**

TERMS: CLIENT #:

C43135

Sent Via Email: jlaumer@celina-tx.gov

Water and Wastewater Rate Analysis and Long Term Financial Plan for the City of RE:

Description:

Professional services rendered through May 31, 2018

Contract Amount:

\$37,000.00

Fee Earned to Date:

\$12,333.00

Prior Billings:

\$0.00

INVOICE TOTAL:

\$12,333.00

To pay via ACH:

Bank: BMO Harrsi Bank / 111 W. Monroe Street, #5C, Chicago, IL 60603

Account Name: Willdan

Routing Transit Number: 071000288 / Account #: 4398830

Remit CheckTo: Willdan Financial Services 27368 Via Industria Suite 200, Temecula, CA 92590 Questions? Call (800) 755-6864



INVOICE

Attn: Mr. Jason Laumer

City Manager City of Celina 142 N. Ohio Celina, TX 75009 INVOICE #: INVOICE DATE: PROJECT #: 010-38175 6/18/2018 107658

TERMS: NET 30 DAYS CLIENT #: C43135

Sent Via Email: jlaumer@celina-tx.gov

RE: Water and Wastewater Rate Analysis and Long Term Financial Plan for the City of Celina

Description:

Professional services rendered through May 31, 2018

Contract Amount: \$37,000.00

Fee Earned to Date: \$12,333.00

Prior Billings: \$0.00

INVOICE TOTAL: \$12,333.00

To pay via ACH:

Bank: BMO Harrsi Bank / 111 W. Monroe Street, #5C, Chicago, IL 60603

Account Name: Willdan

Routing Transit Number: 071000288 / Account #: 4398830

Remit CheckTo: Willdan Financial Services 27368 Via Industria Suite 200, Temecula, CA 92590 Questions? Call (800) 755-6864





Attn: Mr. Jason Laumer

City Manager City of Celina 142 N. Ohio Celina, TX 75009 INVOICE #:

010-38482 INVOICE DATE: 7/11/2018 107658

PROJECT #: TERMS:

NET 30 DAYS

CLIENT #:

C43135

Sent Via Email: jlaumer@celina-tx.gov

Water and Wastewater Rate Analysis and Long Term Financial Plan for the City of RE:

Description:

Professional services rendered through July 6, 2018

Contract Amount:

\$37,000.00

Fee Earned to Date:

\$24,666.00

Prior Billings:

(\$12,333.00)

INVOICE TOTAL:

\$12,333.00

To pay via ACH:

Bank: BMO Harrsi Bank / 111 W. Monroe Street, #5C, Chicago, IL 60603

Account Name: Willdan

Routing Transit Number: 071000288 / Account #: 4398830

Remit CheckTo: Willdan Financial Services 27368 Via Industria Suite 200, Temecula, CA 92590 Questions? Call (800) 755-6864



INVOICE

Attn: Mr. Jason Laumer

City Manager City of Celina 142 N. Ohio Celina, TX 75009 INVOICE # :
INVOICE DATE :

010-39451 10/12/2018

PROJECT # : TERMS : 107658 NET 30 DAYS

CLIENT #:

C43135

Sent Via Email: jlaumer@celina-tx.gov / accountspayable@celina-tx.gov

RE: Water and Wastewater Rate Analysis and Long Term Financial Plan for the City of Celina

Description:

Professional services rendered through September 30, 2018

Contract Amount:

\$37,000.00

Fee Earned to Date:

\$37,000.00

Prior Billings:

(\$24,666.00)

INVOICE TOTAL:

\$12,334.00

To pay via ACH:

Bank: BMO Harrsi Bank / 111 W. Monroe Street, #5C, Chicago, IL 60603

Account Name: Willdan

Routing Transit Number: 071000288 / Account #: 4398830

Remit CheckTo: Willdan Financial Services 27368 Via Industria Suite 200, Temecula, CA 92590 Questions? Call (800) 755-6864



February 16 2018

Mr. Jason Laumer City Manager City of Celina 142 N. Ohio CelinaTX 75009

Dear Mr. Laumer:

Thank you for allowing **Willdan Financial Services/Economists.com** the opportunity to present this engagement letter to provide a water and wastewater rate analysis and long-term financial plan for the City of Celina ("The City"). Willdan Financial Services is one of the largest public sector financial consulting firms in the United States. Our company has helped over 800 public agencies across the United States successfully address a broad range of financial challenges, such as financing the costs of growth and generating revenues to fund desired services.

On April 6, 2015, Willdan merged with **Economists.com**, a Texas-based economic and financial consulting firm established in October 1997. Our combined firm specializes in municipal and public sector utilities and our principal clients are national, state and local governments. Each of our clients is served directly by our senior level professionals with decades of experience in utility consulting and economic/financial management. We are proud of our history of building long term relationships with clients based on affordability, professionalism and performance. We have served as consultants to the City of Celina for various projects since 2006 and are grateful for the opportunity to continue to provide service to the City.

Our specific services include:

- Water and Wastewater Rate Studies
- Sanitation Rate Studies
- Economic evaluation of water resources
- Water Planning and Management
- Connection and Impact Fee Studies
- Privatization Analysis
- Expert Witness Testimony on Reasonableness of Rate Structure
- Resource Allocation Studies
- Economic Impact and Development Studies

More information is available on our firm and professionals at our web sites, www.economists.com and www.willdan.com.

In the past five years, we have performed similar rate studies for Frisco, Plano, Richardson, Garland, McKinney, Princeton, Fairview, Rowlett, Little Elm, Coppell, Cedar Hill, Midlothian, Balch Springs, Hutchins and Royse City, along with 50 other cities in Texas and other cities across the USA. I have managed every one of these projects, and as Vice President of Willdan/Economists.com, I will manage and have primary responsibility for preparing this study for the City. I will be assisted by Mr. Dan Lanning, Project Analyst, and Ms. Tara Hollis, Project Analyst.

It is our understanding that the City is interested in developing a water and wastewater financial and rate plan that will enable the City to fund all ongoing operating expenses as well as funding long-term water and wastewater capital improvement projects. Our objective is to develop a long-term rate plan that will enable the City to fund these obligations and any assumed debt service and coverage requirements, while at the same time minimizing the impact of any potential rate adjustments on the ratepayers. We will work closely with City staff and council to ensure that the rate plan alternatives reflect the preferences of the ratepayers of the City.

Our workplan includes the following specific assistance:

- 1) A detailed analysis and comparison of the City's current and proposed rates to the state average as well as other surrounding communities.
- Using current budget, volume and CIP data, the project team will prepare a comprehensive ten-year water and wastewater cost of service forecast model. The model will identify current and forecast operating expenses, capital outlays and debt service for the period 2018 2027. The model will functionalize costs between water treatment, distribution, administration and customer billing, and wastewater treatment, collection, administration and customer billing. The model will contain an interactive dashboard for ease of use in evaluating alternative rate and funding scenarios. The model will adhere to AWWA ratemaking standards to ensure that the cost of service is just, reasonable and accurate.
- The project team will prepare a water and wastewater long-term rate plan for the City Council to consider. The rate plan will enable the City to recover sufficient revenues to fund operating and capital costs. The project team will prepare additional alternatives and scenarios should the staff or council so desire in order to choose which is the most just and reasonable.
- 4) The project team will present its analysis in the form of a PowerPoint presentation that will provide background analysis, along with relevant documentation supporting the calculations and rate alternatives. The project team will prepare a detailed written report that will document all findings and conclusions.
- We will conduct the following meetings: an initial meeting with City staff to review data and objectives for the analysis, a meeting with staff to go over preliminary findings and recommendations, a workshop with the City Council to review our findings and results, and a final meeting at which the chosen rate plan is adopted. Any meetings beyond these four identified meetings will be on a time and expense basis.

Attached is a request for the information we will require to complete the initial analysis.

Table 1 presents a summary of hours and estimated professional fees by team member for each task associated with this project. As the table reveals, we project that approximately 256 hours of effort will be required for this engagement. Further, we are proposing to complete this engagement for professional fees and expenses not to exceed \$37,000. This total represents a discount of approximately 15.0% and is less than or equal to our fees for the similar studies we prepared for Rowlett, Prosper, Coppell, Frisco, McKinney, Little Elm, Plano and other similar cities.

Table 1

City of Celi	na			
Water and Wastewate	r Rate	Study		
Proposed Project Team Hours a	nd Profess	ional Fees	\$	
	D. Jackson	D. Lanning	T. Hollis	
	Project	Financial	Project	
	Manager	Analyst	Analyst	Total
	\$190	\$160	\$165	Hours
Scope of Services				
Task I – Project Kick-off, Data Acquisition & Assessment	8.0	8.0	8.0	24.0
Task II – Demographic Analysis	4.0	8.0	16.0	28.0
Task III – Determine Revenue Requirements	4.0	8.0	16.0	28.0
Task IV – Determine User Characteristics & Customer Classes	4.0	8.0	16.0	28.0
Task V – Cost Functionalization, Classification, & Allocation	4.0	8.0	16.0	28.0
Task VI – Alternative Rate Designs	8.0	8.0	16.0	32.0
Task VII – Prepare & Fresent Draft & Final Reports	8.0	24.0	16.0	48.0
Task VIII – Public Involvement	16.0	8.0	=	24.0
Task IX – Project Management & Quality Control	16.0			16.0
Subtotal Hours	72.0	80.0	104.0	256.0
Task I – Project Kick-off, Data Acquisition & Assessment	1,520	1,280	1,320	4,120
Task II – Demographid Analysis	760	1,280	2,640	4,680
Task III – Determine Revenue Requirements	760	1,280	2,640	4,680
Task IV – Determine User Characteristics & Customer Classes	760	1,280	2,640	4,680
Task V – Cost Functionalization, Classification, & Allocation	760	1,280	2,640	4,680
Task VI – Alternative Rate Designs	1,520	1,280	2,640	5,440
Task VII – Prepare & Present Draft & Final Reports	1,520	3,840	2,640	8,000
Task VIII – Public Involvement	3,040	1,280	- ;	4,320
Task IX – Project Management & Quality Control	3,040			3,040
Subtotal Professional Fees	13,680	12,800	17,160	43,640
Production Expenses			;	\$ 500
Total Cost			•	44,140
Less Discount				\$ (7,140
				-16.29
Official Bid – Not to Exceed				\$ 37,000

Attached is a Request for Information for the data we will need to complete this study. Assuming that the City commences with the study in February 2018, and assuming the timely receipt of requested data, we propose to have draft results completed by June 2018.

Willdan/Economists.com reserves the right to invoice for services on a monthly basis. Payment is requested 30 days after receipt of each invoice.

If this proposal is acceptable to you, please execute one copy of this letter and return it to our Dallas office. Thank you for this opportunity; we look forward to working with you on this engagement.

Respectfully submitted,		
WILLDAN FINANCIAL SERVICES		
Dan V Jah		
Dan V. Jackson		
Vice President		
ACCEPTED BY:		
ACCEPTED BY.		
	Date	

CITY OF CELINA 2018 RATE STUDY AND LONG-TERM FINANCIAL PLAN INITIAL REQUEST FOR INFORMATION

- 1. Please provide a copy of the City's FY 2018 Water and Wastewater Utility Budget.
- 2. Please provide a copy of the City's most recent audited financial statement (CAFR).
- 3. Please provide water billed consumption by customer class by month from October 2014 to the present.
- 4. Please provide water active accounts by customer class by month from October 2014 to the present.
- 5. Please provide water billed revenues by customer class by month from October 2014 to the present.
- 6. Please provide wastewater active accounts by customer class by month from October 2014 to the present.
- 7. Please provide wastewater billing units by customer class by month from October 2014 to the present.
- 8. Please provide wastewater billed revenues by customer class by month from October 2014 to the present.
- 9. Please provide the City's most up to date Capital Improvement Plan for the Water and Wastewater utility.
- 10. Please provide debt service schedules for all outstanding debt.
- 11. Please provide any wholesale contracts for water and wastewater service currently in place by the City.
- 12. Please provide an electronic copy of the City's logo.

(Rev. November 2017) Department of the Treasury

Request for Taxpayer Identification Number and Certification

Give Form to the requester. Do not send to the IRS.

Interna	Revenue Service	▶ 0	ao to www.ir	rs.gov/F	formW9 fe	or instri	uctions an	d the late	st infor	mati	ion	•			ĺ					
		on your income ta	x return). Name	e is requi	red on this	line; do r	not leave this	line blank.												
	Willdan Finance	cial Services disregarded entity i	name if differer	nt from a	bove				······································			<u>.</u>								
	2 Dusiness name	alaregaraea arkky i	ianie, ii biirerei	in in oral da	5570															
n page 3.	3 Check appropriate box for federal tax classification of the person whose name is entered on line 1. Check only one of the following seven boxes. Individual/sole propnetor or C Corporation S Corporation Partnership Trust/estate									4 Exemptions (codes apply only to certain entities, not individuals; see instructions on page 3):										
. S	single-memb		- C Corpora	10011	0 00/p	O attors		ioranip	٠٠٠ سے	0306	Jiai		Exem	npt pa	ayee (ode i	(if any)			
ype	Limited liabili	ity company Enter	the tax classific	cation (C:	=C corpora	ation, S=5	S corporation	n, P=Partne	rship) 🕨					• •	•					
Print or type. Specific Instructions on page	Note: Check LLC if the LL another LLC is disregarde	the appropriate bo C is classified as a that is not disregar d from the owner s	ox in the line abo single-member ded from the o	ove for the LLC that	ne tax class t is disrega U.S. tedera	sification arded from al tax pur	of the single m the owner rposes. Othe	-member or unless the or rwise, a sing	wner. Do owner of gle-memi	the L	LC	is		nptior (if ai		n FAT	CA re	port	ing	
eci	Other (see in	structions) >											(Apphe	9 to #C	counts	maintei	nec outs	ide th	ne US;	
S	5 Address (number	er, street, and apt. o	or suite no.) See	e instruct	ions.				Reques	ster's	nar	me ai	nd ad	dress	(opt	ional))			
See	27368 Via Indu	ustria, Suite 20)0																	
	6 City, state, and	ZIP code																		
	Temecula, CA								<u> </u>							·····				
	7 List account nui	mber(s) here (optior	ial)																	
		1.1	-A' NI	L	1813															
Pa		yer Identifica				.			!	80	cia	l sec	urity	numi	-					
	your TIN in the apublic withholding. Fo									30	Lie	7		<u> </u>	701	Г		$\overline{}$		
backup withholding. For individuals, this is generally your social security number (SSN). However, for a resident alien, sole proprietor, or disregarded entity, see the instructions for Part I, later. For other entities, it is your employer identification number (EIN). If you do not have a number, see <i>How to get a TIN</i> , later.									-			-								
							J	L	L	L			_1							
		in more than one	name see th	he instru	ections for	rline 1	Also see W	hat Name	and	,	nplo	oyer i	er identification number							
Note: If the account is in more than one name, see the instructions for line 1. Also see What Name and Number To Give the Requester for guidelines on whose number to enter.				Ť		T			1		=									
										3	3	•	- 0	3	0	2	3	4	5	
Pai	t II Certif	ication	***************************************	···	·····									-d		······································				
Unde	r penalties of perj	ury, I certify that:				·····														
2. 1 a Se	e number shown om not subject to b rvice (IRS) that I a longer subject to	ackup withholdir m subject to bac	ng because: (a kup withholdi	a) lame	exempt from	om back	kup withho	lding, or (b) I have	not	be	en ne	otifie	d by	the	inten	nal Re	ever tha	nue it I am	
3. l a	m a U.S. citizen o	r other U.S. perso	on (defined be	elow); ar	nd															
4. Th	e FATCA code(s)	entered on this fo	orm (if any) inc	dicating	that I am	exempt	t from FAT	CA reporti	ng is co	rrect	i.									
you h acqu	fication instruction instruction are failed to report instruction or abandoning than interest and control in the factorial interest and control in	t all interest and di nent of secured pi	ividends on yo roperty, cance	our tax re ellation o	eturn. For of debt, co	real esta ntributio	ate transact ons to an inc	ions, item : Iividual reti	2 does n rement a	not ap arran	pply iger	y. Fo nent	r moi (IRA	tgag), and	je int d ger	erest nerali	paid, y, pay	me	nts	
Sigi Her			ekal	No.	mit	b_			Date ►	J	0	ΛU	o.c	4	1,	2	018	<u> </u>		
	neral Inst						• Form 10 funds)	099-DIV (d	lividend	s, inc	cluc	ding	thos	e fro	m st	ocks	or m	utua	al	
Section references are to the Internal Revenue Code unless otherwise noted.				 Form 1099-MISC (various types of income, prizes, awards, or gross proceeds) 																
Future developments. For the latest information about developments related to Form W-9 and its instructions, such as legislation enacted after they were published, go to www.irs.gov/FormW9.			 Form 1099-B (stock or mutual fund sales and certain other transactions by brokers) 																	
		Form 1099-S (proceeds from real estate transactions)																		
Purpose of Form		• Form 1099-K (merchant card and third party network transactions)																		
An individual or entity (Form W-9 requester) who is required to file an information return with the IRS must obtain your correct taxpayer				 Form 1098 (home mortgage interest), 1098-E (student loan interest). 1098-T (tuition) Form 1099-C (canceled debt) 																
	tification number (I), individual taxpa							099-C (car 099-A (acc		,		idani	ment	of s	ecur	ed o	roper	(V)		
taxp	ayer identification	number (ATIN), o	or employer id	dentifica	tion numb			rm W-9 or	•										nt	
amo	, to report on an ir unt reportable on a	an information re	turn. Example			her	alien), to	provide yo	our corre	ect T	IN.					-				
	ns include, but are		_					ct to backı												

later.

• Form 1099-INT (interest earned or paid)



February 16 2018

Mr. Jason Laumer City Manager City of Celina 142 N. Ohio CelinaTX 75009

Dear Mr. Laumer:

Thank you for allowing **Willdan Financial Services/Economists.com** the opportunity to present this engagement letter to provide a water and wastewater rate analysis and long-term financial plan for the City of Celina ("The City"). Willdan Financial Services is one of the largest public sector financial consulting firms in the United States. Our company has helped over 800 public agencies across the United States successfully address a broad range of financial challenges, such as financing the costs of growth and generating revenues to fund desired services.

On April 6, 2015, Willdan merged with **Economists.com**, a Texas-based economic and financial consulting firm established in October 1997. Our combined firm specializes in municipal and public sector utilities and our principal clients are national, state and local governments. Each of our clients is served directly by our senior level professionals with decades of experience in utility consulting and economic/financial management. We are proud of our history of building long term relationships with clients based on affordability, professionalism and performance. We have served as consultants to the City of Celina for various projects since 2006 and are grateful for the opportunity to continue to provide service to the City.

Our specific services include:

- Water and Wastewater Rate Studies
- Sanitation Rate Studies
- Economic evaluation of water resources
- Water Planning and Management
- Connection and Impact Fee Studies
- Privatization Analysis
- Expert Witness Testimony on Reasonableness of Rate Structure
- Resource Allocation Studies
- Economic Impact and Development Studies

More information is available on our firm and professionals at our web sites, <u>www.economists.com</u> and <u>www.willdan.com</u>.

In the past five years, we have performed similar rate studies for Frisco, Plano, Richardson, Garland, McKinney, Princeton, Fairview, Rowlett, Little Elm, Coppell, Cedar Hill, Midlothian, Balch Springs, Hutchins and Royse City, along with 50 other cities in Texas and other cities across the USA. I have managed every one of these projects, and as Vice President of Willdan/Economists.com, I will manage and have primary responsibility for preparing this study for the City. I will be assisted by Mr. Dan Lanning, Project Analyst, and Ms. Tara Hollis, Project Analyst.

It is our understanding that the City is interested in developing a water and wastewater financial and rate plan that will enable the City to fund all ongoing operating expenses as well as funding long-term water and wastewater capital improvement projects. Our objective is to develop a long-term rate plan that will enable the City to fund these obligations and any assumed debt service and coverage requirements, while at the same time minimizing the impact of any potential rate adjustments on the ratepayers. We will work closely with City staff and council to ensure that the rate plan alternatives reflect the preferences of the ratepayers of the City.

Our workplan includes the following specific assistance:

- 1) A detailed analysis and comparison of the City's current and proposed rates to the state average as well as other surrounding communities.
- Using current budget, volume and CIP data, the project team will prepare a comprehensive ten-year water and wastewater cost of service forecast model. The model will identify current and forecast operating expenses, capital outlays and debt service for the period 2018 2027. The model will functionalize costs between water treatment, distribution, administration and customer billing, and wastewater treatment, collection, administration and customer billing. The model will contain an interactive dashboard for ease of use in evaluating alternative rate and funding scenarios. The model will adhere to AWWA ratemaking standards to ensure that the cost of service is just, reasonable and accurate.
- 3) The project team will prepare a water and wastewater long-term rate plan for the City Council to consider. The rate plan will enable the City to recover sufficient revenues to fund operating and capital costs. The project team will prepare additional alternatives and scenarios should the staff or council so desire in order to choose which is the most just and reasonable.
- 4) The project team will present its analysis in the form of a PowerPoint presentation that will provide background analysis, along with relevant documentation supporting the calculations and rate alternatives. The project team will prepare a detailed written report that will document all findings and conclusions.
- We will conduct the following meetings: an initial meeting with City staff to review data and objectives for the analysis, a meeting with staff to go over preliminary findings and recommendations, a workshop with the City Council to review our findings and results, and a final meeting at which the chosen rate plan is adopted. Any meetings beyond these four identified meetings will be on a time and expense basis.

Attached is a request for the information we will require to complete the initial analysis.

Table 1 presents a summary of hours and estimated professional fees by team member for each task associated with this project. As the table reveals, we project that approximately 256 hours of effort will be required for this engagement. Further, we are proposing to complete this engagement for professional fees and expenses not to exceed \$37,000. This total represents a discount of approximately 15.0% and is less than or equal to our fees for the similar studies we prepared for Rowlett, Prosper, Coppell, Frisco, McKinney, Little Elm, Plano and other similar cities.

Table 1

City of Celir	าล			
Water and Wastewate	r Rate !	Study		
Proposed Project Team Hours ar)	
	D. Jackson Project	D. Lanning Financial	T. Hollis Project	
-	Manager \$190	Analyst \$160	Analyst \$165	Total Hours
Scope of Services				
Task I – Project Kick-off, Data Acquisition & Assessment	8.0	8.0	8.0 (24.
Task II – Demographic Analysis	4.0	8.0	16.0	28.
Task III - Determine Revenue Requirements	4.0	8.0	16.0	28.
Task IV – Determine User Characteristics & Customer Classes	4.0	8.0	16.0	28.
Task V – Cost Functionalization, Classification, & Allocation	4.0	8.0	16.0	28.
Task VI – Alternative Rate Designs	8.0	8.0	16.0	32.
Task VII – Prepare & Present Draft & Final Reports	8.0	24.0	16.0	48.
Task VIII – Public Involvement	16.0	8.0	•	24.
Task IX - Project Management & Quality Control	16.0		-	16.
Subtotal Hours	72.0	80.0	104.0	256.
Task I – Project Kick-off, Data Acquisition & Assessment	1,520	1,280	1,320	4,12
Task II – Demographic Analysis	760	1,280	2,640	4,68
Task III – Determine Revenue Requirements	760	1,280	2,640	4,68
Task IV - Determine User Characteristics & Customer Classes	760	1,280	2,640	4,68
Task V – Cost Functionalization, Classification, & Allocation	760	1,280	2,640	4,68
Task VI – Alternative Rate Designs	1,520	1,280	2,640	5,44
Task VII – Prepare & Present Draft & Final Reports	1,520	3,840	2,640	8,00
Task VIII – Public Involvement	3,040	1,280	-	4,32
Task IX - Project Management & Quality Control	3,040			3,04
Subtotal Professional Fees	13,680	12,800	17,160	43,64
Production Expenses			. ;	50
Total Cost		- MARIA SALIS BASIS SALIS SALI		44,14
Less Discount			,	(7,140
				-16.2
Official Bid – Not to Exceed				\$ 37,000

Attached is a Request for Information for the data we will need to complete this study. Assuming that the City commences with the study in February 2018, and assuming the timely receipt of requested data, we propose to have draft results completed by June 2018.

Willdan/Economists.com reserves the right to invoice for services on a monthly basis. Payment is requested 30 days after receipt of each invoice.

If this proposal is acceptable to you, please execute one copy of this letter and return it to our Dallas office. Thank you for this opportunity; we look forward to working with you on this engagement.

Respectfully submitted, WILLDAN FINANCIAL SERVICES

Dan V Jaken

Dan V. Jackson Vice President

ACCEPTED BY:

4-10-18

Date

CITY OF CELINA 2018 RATE STUDY AND LONG-TERM FINANCIAL PLAN INITIAL REQUEST FOR INFORMATION

- 1. Please provide a copy of the City's FY 2018 Water and Wastewater Utility Budget.
- 2. Please provide a copy of the City's most recent audited financial statement (CAFR).
- Please provide water billed consumption by customer class by month from October 2014 to the present.
- 4. Please provide water active accounts by customer class by month from October 2014 to the present.
- 5. Please provide water billed revenues by customer class by month from October 2014 to the present.
- 6. Please provide wastewater active accounts by customer class by month from October 2014 to the present.
- Please provide wastewater billing units by customer class by month from October 2014 to the present.
- 8. Please provide wastewater billed revenues by customer class by month from October 2014 to the present.
- 9. Please provide the City's most up to date Capital Improvement Plan for the Water and Wastewater utility.
- 10. Please provide debt service schedules for all outstanding debt.
- 11. Please provide any wholesale contracts for water and wastewater service currently in place by the City.
- 12. Please provide an electronic copy of the City's logo.



MEMORANDUM

Date: February 15 2018

To: File

From: Dan V. Jackson

Re: **Jason Laumer** Jay Toutouchinan

Jason wants a comprehensive review of the water system – rates, build out forecast, population growth. Are the rates in place reasonable for the position the City of Celina is in right now?

They charge sewer usage for 100% of water up to a cap on usage for residential. They were not sure what that cap was. Commercial has no cap.

They do not do a winter average for sewer. But they may want to implement a winter average.

As the City grows, they are getting higher income residents. So per account usage is going up.

The average home value in Celina is \$400,000 now.

MHI -- \$110,000.

Staff thinks their water rates are higher than neighboring cities. The citizens also think so.

The city had not raised water rates between 2011 and 2016, then did a slight increase this year with the intention to do a rate study and develop a new long term plan.

6 years ago they did a 40% increase. This did not go over well with the City.

A storm sewer fee was put in place 2 years ago. It is a 3 tiered rate based on property size --\$7.00, \$13.00, \$21.00.

The City is about to begin construction on a new WWTP. 0.95 mgd. Expected to cost \$10 million. It will replace an old package plant. Staff thinks operating costs might actually go down as a result of th enw plant coming on line.

Most of the city's sewage goes to UTRWD.

Mustang may build a plant as well, City may co-own it.

At some point they may switch to NTMWD. It would depend on the cost and the engineering decisions. They could become an NTMWD customer by 2022.

One of the benefits of connecting to NTMWD is redundancy. Currently Upper Trinity serves all of the City. There are no wells servicing the city at this time.

They want to start construction on the new WWTP in May 2018 and finish by April 2019.

The City's population is 11,000 at present. The service area including outside city customers is 14,000.

But a portion of the City is served by Mustang. There are certain areas outside the city as well that the city cannot annex because they are served by Mustang.

Light Farms – this development is outside the City but they provide water and sewer service.

They have discussed lowering Light Farms rates to the same as inside city in exchange for them investing in some infrastructure.

Outside city rates are 1.5 times inside city.

In the last year there were 1,100 homes in Light Farms, building 280 per year and expect buildout in 5 years.

Dallas North Tollway

They will be building 2 service lanes in the next year or two – will go up to Hwy 428.

- 2-3 years will build an overpass at 380 and the Tollway.
- 8-10 years toll lanes will go to 428.

The City's system has all automated meter readers now.

The customer base is primarily residential, some small commercial. No large commercial.

They have a special deal with the school district. The district invested in some infrastructure so they have been getting a discounted rate. But that rate is expected to expire soon.

The City has begun requiring all customers to have a 1" meter.

Minimum charge is higher for 1" than 5/8" and so some customers think that is unfair.

Commercial customers pay an inverted block rate as well. City may want to consider flat rate. Staff seemed open to the idea.

They may have as much as \$20-25 million in capital improvement needs in the next decade. Their true capital needs may be much higher due to the overwhelming growth.



MEMORANDUM

Date: May 1 2018

To: File

From: Dan V. Jackson

Re: **Celina Meeting**

> Jason Laumer Jay Touchinian **Paul DeBuff**

The City wants us to be conservative on our growth assumptions.

Building permits were up 50% last year. The population grew by 27% in 2017.

Celina's EDC has growth forecasts, but Jason considers those numbers to be very aggressive. He thinks our study should be more conservative.

The current population is 13,090. The population of the water and www service area is 16,500.

The City is on track to add 1,200 permits in 2018. This is a pace of 100 permits per month. Jason expects this level of permits to continue for the next 2-3 years.

The number of permits could reach 1,500 in 2019, and 1,800 in 2020. But Jason would be okay with leaving the permits at 1,200 in each of these years.

The growth rate might start to receded after 2020.

The Council is comfortable with these growth rates.

ETJ Area

Light Farms is in the City's ETJ. The city provides water and sewer service.