

TEXAS COMMISSION ON ENVIRONMENTAL QUALITY

Protecting Texas by Reducing and Preventing Pollution

November 29, 2016

CERTIFIED MAIL 7015 1730 0001 9581 9991 RETURN RECEIPT REQUESTED

Mr. Benjamin F. Wiese, IV Manager Concho Rural Water Corporation 8174 US Highway 87 North San Angelo, Texas 76901-7402


Re: Notice of Violation for the Comprehensive Compliance Investigation at: Concho Rural Water Pecan Creek, San Angelo, Tom Green County Regulated Entity RN101281590; TCEQ PWS ID 2260057; Investigation 1369138

Dear Ms. Wiese:

On November 1, 2016, Ms. Linda White of the Texas Commission on Environmental Quality (TCEQ) San Angelo Region Office conducted an investigation of the above-referenced regulated entity to evaluate compliance with applicable requirements for a public water supply. Enclosed is a summary which lists the investigation findings. During the investigation, a concern was noted which was an alleged noncompliance that has been resolved as an Area of Concern based on subsequent corrective action. In addition, certain outstanding alleged violations were identified for which compliance documentation is required. Please submit to this office by December 29, 2016 a written description of corrective action taken and the required documentation demonstrating that compliance has been achieved for the outstanding alleged violation concerning the Tier II report. Please submit to this office by April 3, 2017 a written description of corrective action taken and the required documentation demonstrating that compliance has been achieved for the outstanding alleged violation concerning nitrate/nitrite baseline monitoring.

In the listing of the alleged violations, we have cited applicable requirements, including TCEQ rules. Please note that both the rules themselves and the agency brochure entitled *Obtaining TCEQ Rules* (GI 032) are located on our agency website at http://www.tceq.state.tx.us for your reference. If you would like a hard copy of this brochure mailed to you, you may call and request one from either the San Angelo Region Office at (325) 655-9479 or the Central Office Publications Ordering Team at (512) 239-0028.

The TCEQ appreciates your assistance in this matter. Please note that the Legislature has granted TCEQ enforcement powers which we may exercise to ensure compliance with environmental regulatory requirements. We anticipate that you will resolve the alleged violations as required in order to protect the State's environment. If you have additional information that we are unaware of, you have the opportunity to contest the violations documented in this notice. Should you choose to do so, you must notify the San Angelo Region Office within 10 days from the date of this letter. At that time, Mr. Christopher Mayben will



Mr. Benjamin F. Wiese, IV Page 2 November 29, 2016

Re: Notice of Violation for the Comprehensive Compliance Investigation at: Concho Rural Water Pecan Creek, San Angelo, Tom Green County Regulated Entity RN101281590; TCEQ PWS ID 2260057; Investigation 1369138

schedule a violation review meeting to be conducted within 21 days from the date of this letter. However, please be advised that if you decide to participate in the violation review process, the TCEQ may still require you to adhere to the compliance schedule included in the enclosed Summary of Investigation Findings until an official decision is made regarding the status of any or all of the contested violations.

If you or members of your staff have any questions, please feel free to contact Ms. Linda White in the San Angelo Region Office at (325) 655-9479.

Sincerely,

Christopher G. Mayben, P.G.

Air, Water, and Waste Section Manager


San Angelo Region Office

Texas Commission on Environmental Quality

CGM/lfw

cc: The Honorable Steve Floyd, Tom Green County Judge

Enclosure: Summary of Investigation Findings



Summary of Investigation Findings

CONCHO RURAL WATER PECAN CREEK

Investigation #

1369138 Investigation Date: 11/01/2016

, TOM GREEN COUNTY,

Additional ID(s): 2260057

OUTSTANDING ALLEGED VIOLATION(S) ASSOCIATED TO A NOTICE OF VIOLATION.

Track No: 624365

Compliance Due Date: 12/29/2016

25 TAC Chapter 295.182(b)(2)

Alleged Violation:

Investigation: 1369138

Comment Date: 11/21/2016

Failure to submit a Tier II Report annually.

Recommended Corrective Action: Submit required information to the TCEQ Critical Infrastructure Division, the Local Emergency Planning Committee (LEPC), and the local fire department. Submit written documentation to the TCEQ San Angelo Region Office, demonstrating compliance.

Track No: 624369

Compliance Due Date: 04/03/2017

30 TAC Chapter 290.110(c)(5)(B)(ii)

Alleged Violation:

Investigation: 1369138

Comment Date: 11/17/2016

Failure to monitor the nitrite and nitrate (as nitrogen) levels at the first customer monthly for at least six months to determine baseline nitrite and nitrate levels. The operator has been monitoring the nitrite and nitrate on a quarterly basis, beginning in January 2016.

Recommended Corrective Action: Monitor the nitrite and nitrate (as nitrogen) levels at the first customer monthly for at least six months to determine baseline nitrite and nitrate levels. Submit written documentation to the TCEQ San Angelo Region Office, demonstrating compliance.

AREA OF CONCERN

Track No: 624368

30 TAC Chapter 290.46(i)

Alleged Violation:

Investigation: 1369138


Comment Date: 11/17/2016

Failure to ensure the Customer Service Agreement prohibits the use of pipes and pipe fittings for installation or repair that contain more than 0.25% lead or solders and flux that contain more than 0.2% lead. The Customer Service Agreement prohibited pipe or pipe fittings which contain more than 8.0% lead, and solder or flux which contain more than 0.2% lead.

Recommended Corrective Action: Update the Customer Service Agreement to prohibit the new lead limits. Submit written documentation to the TCEQ San Angelo Region Office, demonstrating compliance.

Resolution: On 11/03/2016, Mr. Wiese submitted a revised Customer Service Agreement, demonstrating compliance.

Summary of Investigation Findings





TEXAS COMMISSION ON ENVIRONMENTAL QUALITY

Protecting Texas by Reducing and Preventing Pollution

May 18, 2015

CERTIFIED MAIL 7013 0600 0002 0606 6494 RETURN RECEIPT REQUESTED

Mr. Benjamin F. Wiese IV President Concho Rural Water Corporation 8174 US Highway 87 N San Angelo, Texas 76901-7402

Re: Additional Compliance Documentation Needed for:

Concho Rural Water Water Valley, Water Valley, Tom Green County

RN101214344; TCEQ PWS ID 2260060; Investigation 1222443; Review 1248243

Dear Mr. Wiese:

The Texas Commission on Environmental Quality (TCEQ) San Angelo Region Office received the compliance documentation that you submitted May 5, 2015 for the alleged violations noted during the investigation of the above-referenced regulated entity conducted on February 12, 2015. The compliance documentation contained in your response appears to indicate that one of the problems documented during the investigation has been corrected. However, information is still needed for the alleged violation listed in the enclosed summary. Please submit to our office by **June 7, 2015** a written description of corrective action taken and the required compliance documentation demonstrating that the remaining alleged violation is resolved.

The TCEQ appreciates your assistance in this matter and your compliance efforts to protect the State's environment. We look forward to receiving your response for the remaining alleged violations. Please note that the Legislature has granted TCEQ enforcement powers, which we may exercise to ensure compliance with environmental regulatory requirements. If you or members of your staff have any questions, please feel free to contact Ms. Linda White in the San Angelo Region Office at (325) 655-9479.

Sincerely,

Christopher G. Mayben, P.G.

Air, Water, and Waste Section Manager

San Angelo Region Office


Texas Commission on Environmental Quality

CGM/lfw

cc: The Honorable Steve Floyd, Tom Green County Judge

Enclosure: Summary of Investigation Findings

TCEQ Region 8 • 622 S. Oakes, Ste. K • San Angelo, Texas 76903-7035 • 325-655-9479 • Fax 325-658-5431



CONCHO RURAL WATER WATER VALLEY

Investigation #

1248243 Investigation Date: 05/05/2015

, TOM GREEN COUNTY,

Additional ID(s): 2260060

WOUTSTANDING ALLEGED VIOL OCIATED TO A NOTICE OF VIOLA

Track No: 564444

Compliance Due Date: 06/07/2015

30 TAC Chapter 290.42(I)

Alleged Violation:

Investigation: 1222443

Comment Date: 03/12/2015

Failure to provide an adequate Plant Operations manual. The water system files have some aspects of the manual, such as emergency telephone numbers and contact names, and such as a Monitoring Plan. However, it lacks information on routine maintenance and repair procedures, and emergency protocols.

Investigation: 1248243

Comment Date: 05/11/2015

On 05/08/2015, Mr. Wiese requested a one-month extension to the due date for preparing the Plant Operations Manual.

Recommended Corrective Action: Compile a thorough plant operations manual for operator review and reference. This manual should be of sufficient detail to provide the operator with routine maintenance and repair procedures, with protocols in the event of a catastrophe. Submit a copy of the manual to the TCEQ San Angelo Region Office, demonstrating compliance.

ED VIOLATION(S) NOTED AND RES

Track No: 564443

30 TAC Chapter 290.41(c)(3)(K)

Alleged Violation:

Investigation: 1222443

Comment Date: 03/12/2015

Failure to maintain a seal on a wellhead. A hole was in the top of the well casing on the west

well (Well G2260060A).

Investigation: 1248243


Comment Date: 05/06/2015

See Resolution.

Recommended Corrective Action: Maintain the seal on the well. Submit photographic documentation to the TCEQ San Angelo Region Office, demonstrating compliance.

Resolution: On 05/05/2015, Mr. Wiese submitted documentation that demonstrates

compliance.



Bryan W. Shaw, Ph.D., P.E., Chairman Toby Baker, Commissioner Richard A. Hyde, P.E., Executive Director



FILE COPY

TEXAS COMMISSION ON ENVIRONMENTAL QUALITY

Protecting Texas by Reducing and Preventing Pollution

July 27, 2015

Mr. Benjamin F. Wiese IV President Concho Rural Water Corporation 8174 US Highway 87 N San Angelo, Texas 76901-7402

Re: Notice of Compliance with Notice of Violation (NOV) dated March 18, 2015: Concho Rural Water Water Valley Estates, San Angelo, Tom Green County Regulated Entity RN101214344; TCEQ PWS ID 2260060

Investigation 1222443; Record Review 1266526

Dear Mr. Wiese:

This letter is to inform you that the Texas Commission on Environmental Quality (TCEQ) San Angelo Regional Office has received adequate compliance documentation on June 1, 2015 to resolve the alleged violations documented during the investigation of the above-referenced regulated entity conducted on February 12, 2015. Based on the information submitted, no further action is required concerning this investigation.

The Texas Commission on Environmental Quality appreciates your assistance in this matter and your compliance efforts to ensure protection of the State's environment. If you or members of your staff have any questions, please feel free to contact Ms. Linda White in the San Angelo Region Office at (325) 655-9479.

Sincerely,

Christopher G. Mayben, P.G.


Air, Water, and Waste Section Manager

San Angelo Region Office

Texas Commission on Environmental Quality

CGM/lfw

cc: The Honorable Steve Floyd, Tom Green County Judge





TEXAS COMMISSION ON ENVIRONMENTAL QUALITY

Protecting Texas by Reducing and Preventing Pollution
May 18, 2015

CERTIFIED MAIL 7013 0600 0002 0606 6500 RETURN RECEIPT REQUESTED

Mr. Benjamin F. Wiese IV President Concho Rural Water Corporation 8174 US Highway 87 N San Angelo, Texas 76901-7402

Failure to Submit Compliance Documentation for:

Concho Rural Water Deer Valley Estates, San Angelo, Tom Green County

RN102677333; TCEQ PWS ID 2260067; Investigation 1222444; Review 1248256

Dear Mr. Wiese:

By letter dated March 18, 2015, the Texas Commission on Environmental Quality (TCEQ) San Angelo Region Office requested that you submit information to us by April 17, 2015 verifying that the outstanding alleged violation referenced in the letter has been corrected. The alleged violation was noted during the investigation of the above-referenced regulated entity conducted on February 12, 2015. Enclosed for your information is a copy of the letter. As of this date, we have not received from you a written description of corrective action taken and the required compliance documentation for these alleged violations. Please submit this information to us by no later than **June 7, 2015**.

The TCEQ appreciates your assistance in this matter and looks forward to receiving your response. Please note that the Legislature has granted TCEQ enforcement powers, which we may exercise to ensure compliance with environmental regulatory requirements. If you or members of your staff have any questions, please feel free to contact Ms. Linda White in the San Angelo Region Office at (325) 655-9479.

Sincerely.

Čhristopher G. Mayben, P.G.

Air, Water, and Waste Section Manager

San Angelo Region Office


Texas Commission on Environmental Quality


CGM/lfw

cc: The Honorable Steve Floyd, Tom Green County Judge

Enclosure: Copy of Previous Letter

TCEQ Region 8 • 622 S. Oakes, Ste. K • San Angelo, Texas 76903-7035 • 325-655-9479 • Fax 325-658-5431







TEXAS COMMISSION ON ENVIRONMENTAL QUALITY

Protecting Texas by Reducing and Preventing Pollution

March 18, 2015

CERTIFIED MAIL 7013 0600 0002 0606 6210 RETURN RECEIPT REQUESTED

Mr. Benjamin F. Wiese IV President Concho Rural Water Corporation 8174 US Highway 87 N San Angelo, Texas 76901-7402

Re: Notice of Violation for the Comprehensive Compliance Investigation at: Concho Rural Water Deer Valley Estates, San Angelo, Tom Green County


Regulated Entity RN102677333; TCEQ PWS ID 2260067; Investigation 1222444

Dear Mr. Wiese:

On February 12, 2015, Ms. Linda White of the Texas Commission on Environmental Quality (TCEQ) San Angelo Region Office conducted an investigation of the above-referenced regulated entity to evaluate compliance with applicable requirements for a public water supply. Enclosed is a summary which lists the investigation findings. During the investigation, a concern was noted which was an alleged noncompliance that has been resolved as an Area of Concern based on subsequent corrective action. In addition, certain outstanding alleged violations were identified for which compliance documentation is required. Please submit to this office by April 17, 2015 a written description of corrective action taken and the required documentation demonstrating that compliance has been achieved for each of the outstanding alleged violations.

In the listing of the alleged violations, we have cited applicable requirements, including TCEQ rules. Please note that both the rules themselves and the agency brochure entitled Obtaining TCEQ Rules (GI 032) are located on our agency website at http://www.tceq.state.tx.us for your reference. If you would like a hard copy of this brochure mailed to you, you may call and request one from either the San Angelo Region Office at (325) 655-9479 or the Central Office Publications Ordering Team at (512) 239-0028.

The TCEQ appreciates your assistance in this matter. Please note that the Legislature has granted TCEQ enforcement powers which we may exercise to ensure compliance with environmental regulatory requirements. We anticipate that you will resolve the alleged violations as required in order to protect the State's environment. If you have additional information that we are unaware of, you have the opportunity to contest the violations documented in this notice. Should you choose to do so, you must notify the San Angelo Region Office within 10 days from the date of this letter. At that time, Mr. Christopher Mayben will schedule a violation review meeting to be conducted within 21 days from the date of this letter. However, please be advised that if you decide to participate in the violation review process, the



Sumary of Investigation Find as

CONCHO RURAL WATER DEER VALLEY ESTATES

Investigation #

"Investigation Date: 02/12/2015

, TOM GREEN COUNTY,

Additional ID(s): 2260067

OUTSTANDING ALLEGED VIOLATION(S) ASSOCIATED TO A NOTICE OF VIOLATION

Track No: 564473

Compliance Due Date: 04/17/2015

30 TAC Chapter 290.42(I)

Alleged Violation:

Investigation: 1222444

Comment Date: 03/13/2015

Failure to provide an adequate Plant Operations manual. The water system files have some aspects of the manual, such as emergency telephone numbers and contact names, and such as a Monitoring Plan. However, it lacks information on routine maintenance and repair procedures, and emergency protocols.

Recommended Corrective Action: Compile a thorough plant operations manual for operator review and reference. This manual should be of sufficient detail to provide the operator with routine maintenance and repair procedures, with protocols in the event of a catastrophe. Submit a copy of the manual to the TCEQ San Angelo Region Office, demonstrating compliance.

AREA OF CONCERN

Track No: 564474

30 TAC Chapter 290.121(b)(6)

Alleged Violation:

Investigation: 1222444

Comment Date: 03/13/2015

Failure to include the Groundwater Rule information in the Monitoring Plan.

Recommended Corrective Action: Include information about the Groundwater Rule in the Monitoring Plan.

Resolution: On 02/12/2015, Mr. Wiese added information about the Groundwater Rule in the Monitoring Plan.


ADDITIONALISSUES

Description-

Item 1

Additional Comments

Only a person with a valid water license may perform process control duties at a public water system. According to the TCEQ's records, Mr. Sears' license expired in May of 2014. The definition of process control duties includes adjusting disinfectant dosage, checking the chlorine residual each week, and collecting the monthly bacteria sample. Texas Health & Safety Code 341.034(b) and 30 TAC 290.38(63)



Bryan W. Shaw, Ph.D., P.E., Chairman Toby Baker, Commissioner Richard A. Hyde, P.E., Executive Director



FILE COPY

TEXAS COMMISSION ON ENVIRONMENTAL QUALITY

Protecting Texas by Reducing and Preventing Pollution

July 27, 2015

Mr. Benjamin F. Wiese IV President Concho Rural Water Corporation 8174 US Highway 87 N San Angelo, Texas 76901-7402

Re:

Notice of Compliance with Notice of Violation (NOV) dated March 18; 2015: Concho Rural Water Deer Valley Estates, San Angelo, Tom Green County Regulated Entity RN102677333; TCEQ PWS ID 2260067

Investigation 1222444; Record Review 1266504

Dear Mr. Wiese:

This letter is to inform you that the Texas Commission on Environmental Quality (TCEQ) San Angelo Regional Office has received adequate compliance documentation on June 1, 2015 to resolve the alleged violations documented during the investigation of the above-referenced regulated entity conducted on February 12, 2015. Based on the information submitted, no further action is required concerning this investigation.

The Texas Commission on Environmental Quality appreciates your assistance in this matter and your compliance efforts to ensure protection of the State's environment. If you or members of your staff have any questions, please feel free to contact Ms. Linda White in the San Angelo Region Office at (325) 655-9479.

Sincerely,

Christopher G. Mayben, P.G.


Air, Water, and Waste Section Manager

San Angelo Region Office

Texas Commission on Environmental Quality

CGM/lfw

cc: The Honorable Steve Floyd, Tom Green County Judge





TEXAS COMMISSION ON ENVIRONMENTAL QUALITY

Protecting Texas by Reducing and Preventing Pollution November 20, 2014

Mr. Benjamin F. Wiese IV President Concho Rural Water Corporation 8174 US Highway 87 N San Angelo, Texas 76901-7402

Re: Comprehensive Compliance Investigation at:

Concho Rural Water The Oaks, Christoval (Tom Green), Texas

TCEQ PWS ID 2260093; Investigation 1205314

Dear Mr. Wiese:

On October 27, 2014 and November 5, 2014, Ms. Linda White of the Texas Commission on Environmental Quality (TCEQ) San Angelo Region Office conducted an investigation of the above-referenced regulated entity to evaluate compliance with applicable requirements for public water supply. No violations are being alleged as a result of the investigation. However, please see the Additional Issue in the enclosed Summary of Investigation Findings.

The TCEQ appreciates your assistance in this matter and your compliance efforts to ensure protection of the State's environment. If you or members of your staff have any questions regarding these matters, please feel free to contact Ms. Linda White in the San Angelo Region Office at (325) 655-9479.

Sincerely,

for Christopher G. Mayben, P.G.

Air, Water, and Waste Section Manager


San Angelo Region Office

CGM/lfw

cc:

Enclosure: Summary of Investigation Findings

The Honorable Steve Floyd, Tom Green County Judge



Summary of Investigation Findings were the

CONCHO RURAL WATER THE OAKS

Investigation #

1205314 Investigation Date: 10/27/2014

, TOM GREEN COUNTY,

Additional ID(s): 2260093 .

No Violations Associated to this investigation was a second service of the second seco


REWADDITIONAL ISSUES AND

Description

Additional Comments

item 1

Cracks are beginning to form in the concrete block for Well 5 (G2260093E). 30 TAC 290.41(c)(2)(J)





TEXAS COMMISSION ON ENVIRONMENTAL QUALITY

Protecting Texas by Reducing and Preventing Pollution

April 10, 2014

Mr. Benjamin F. Wiese IV Manager Concho Rural Water Corporation 8174 US Highway 87 N San Angelo, Texas 76901-7402

Re: Comprehensive Compliance Investigation at:

Concho Rural Water Water Hauling, 8174 US Highway 87 N, San Angelo

Tom Green County, Texas

Regulated Entity RN101438745; TCEQ PWS ID 2260102; Investigation 1152402

Dear Mr. Wiese:

On March 13, 2014, Ms. Linda White of the Texas Commission on Environmental Quality (TCEQ) San Angelo Region Office conducted an investigation of the above-referenced regulated entity to evaluate compliance with applicable requirements for a public water supply. No violations are being alleged as a result of the investigation. However, please see the Additional Issue in the enclosed Summary of Investigation Findings.

The TCEQ appreciates your assistance in this matter and your compliance efforts to ensure protection of the State's environment. If you or members of your staff have any questions regarding these matters, please feel free to contact Ms. Linda White in the San Angelo Region Office at (325) 655-9479.

Sincerely,

Christopher G. Mayben, P.G.

Air, Water and Waste Section Manager


San Angelo Region Office

Texas Commission on Environmental Quality

CGM/lfw

Enclosure: Summary of Investigation Findings

cc: The Honorable Steve Floyd, Tom Green County Judge



Summary of Investigation Findings

CONCHO RURAL WATER WATER HAULING

Investigation # 1152402

Investigation Date: 03/13/2014

TOM GREEN COUNTY

Additional ID(s):

2260102

No Violations Associated to this investigation (不及)。

ADDITIONAL ISSUES

- Description


Item 1

Additional Comments

Mr. Wiese made a statement indicating that a "fire hose" might be used at times when the water hauler cannot get close to the deliver water to the receiving tank. Make sure that only hoses that comply with National Sanitation Foundation (NSF) Standard 61 are used on the water hauler. 30 TAC 290.44(i)(2)(H)


Item 2

A Drought Contingency Plan might be required. In the past, the water hauler was not being used as a retail public utility, so a Drought Contingency Plan was not required. Recently, for a limited time the water hauler was used to provide water for a price to Barnhart WSC. The dates of delivery included 11/20/2013, 12/06/2013, 12/10/2013, 12/11/2013, and 12/12/2013. 30 TAC 288.20(a)



Concho Rural Water Corporation Carlsbad, TX

Financial Statements December 31, 2015



ACCOUNTANT'S COMPILATION REPORT

Board of Directors Concho Rural Water Corporation PO Box 388 Carlsbad, TX 76934-0388

Management is responsible for the accompanying financial statements of Concho Rural Water Corporation (a corporation), which comprise the statement of assets, liabilities, and stockholders' equity-income tax basis as of December 31, 2015, and the related statement of revenues, expenses, and retained earnings - income tax basis for the twelve months then ended, and for determining that the income tax basis of accounting is an acceptable financial reporting framework. We have performed a compilation engagement in accordance with Statements on Standards for Accounting and Review Services promulgated by the Accounting and Review Services Committee of the AICPA. We did not audit or review the financial statements nor were we required to perform any procedures to verify the accuracy or completeness of the information provided by management. Accordingly, we do not express an opinion, a conclusion, nor provide any form of assurance on these financial statements.

The financial statements are prepared in accordance with the income tax basis of accounting, which is a basis of accounting other than accounting principles generally accepted in the United States of America.


Management has elected to omit substantially all of the disclosures ordinarily included in financial statements prepared in accordance with the income tax basis of accounting. If the omitted disclosures were included in the financial statements, they might influence the user's conclusions about the Corporation's assets, liabilities, stockholders' equity, revenues, and expenses. Accordingly, the financial statements are not designed for those who are not informed about such matters.

We are not independent with respect to Concho Rural Water Corporation.

Eckert & Company, LLP

ECKERT & COMPANY, LLP Certified Public Accountants


March 14, 2016



Concho Rural Water Corporation, Statement of Assets, Liabilities, and Stockholders' Equity - Income Tax Basis December 31, 2015

ASSETS


CURRENT ASSETS	E ' .	,
Cash and Temporary Investments	•	\$1,126,310 ~
2 4	•	***
PROPERTY, PLANT, AND EQUIPMENT		t
Land	\$1,740,960	\$5°
Equipment and Improvements	<u>7,211,302</u>	
Total Land, Equipment and Improvements	\$8,952,262	*
Less Accumulated Depreciation	(5,998,668)	
Property, Plant, and Equipment, Net of Depreciation	4	2,953,594
OTHER ASSETS		*
Water Deposits - City of San Angelo	* \$ 1,005	•
Organization Costs	32,351	
Note Receivable - Shareholder	<u>96,814</u> *	
**		
Total Other Assets	*	130,170
TOTAL ASSETS		\$4,210,074



Concho Rural Water Corporation Statement of Assets, Liabilities, and Stockholders' Equity - Income Tax Basis December 31, 2015


LIABILITIES AND STOCKHOLDERS' EQUITY

CURRENT LIABILITIES Other Payables Federal Income Tax Payable Loan from Shareholder Current Portion of Long-Term Debt	\$ 14,327 36,341 649,702 202,646	
Total Current Liabilities		\$ 903,016`
LONG-TERM LIABILITIES Long-Term Debt, Net of Current Portion Total Liabilities		1,012,627 \$1,915,643
STOCKHOLDERS' EQUITY Common Stock, No Par Value - 5,000 Shares Authorized and 1,000 Shares Issued Paid-In Capital Retained Earnings Net Income (Loss)	\$ 11,000 14,487 2,055,870 213,074	
Total Stockholders' Equity	3	2,294,431
TOTAL LIABILITIES AND STOCKHOLDERS' EQUITY	•	\$4,210,074




Concho Rural Water Corporation Statement of Revenues, Expenses and Retained Earnings Year Ended December 31, 2015

REVENUES '			1
Water Sales and Contracts, Net of Returns		\$	1,972,733
Less, Cost of Sales	# *		(348,376)
·		·	•
Gross Profit		\$	1,624,357
+			
OPERATING EXPENSES			
Accounting	•	\$	8,625
Auto Expense			25,255
Advertising			15,741
Contract Labor			11,632
Depreciation			474,718
Dues and Subscriptions			946
Equipment Rental			9,803
Insurance Expense			39,934
Legal and Professional			15,085
Licenses and Registration			1,795
Miscellaneous Expense			14,017
Oil and Gas			44,124
Office Expense			5,82 5
Postage			16,171
Rents * 1			2,500
Repairs and Maintenance			60,339
Salaries			400,148
Supplies			3,513
Taxes			85,977
Telephone			12,446
Uniforms		-	5,441
*		,	
Total Operating Expenses		<u>\$</u>	1,254,035
Not Income from Operations		¢	270 222
Net Income from Operations		\$	370,322




Concho Rural Water Corporation Statement of Revenues, Expenses and Retained Earnings Year Ended December 31, 2015

OTHER REVENUES (EXPENSES)		•
Rent Income	\$. 13,200
Interest Income		1,245
Dividend Income		1,983
, Management Fee on Rental		, (1,320)
Interest Expense		(78,464)
Total Other Revenues (Expenses)	. \$	(63,356)
Net Income Before Federal Income Taxes	\$	306,966
Federal Income Taxes	z	(93,892)
Net Income.	\$	213,074
Retained Earnings - Beginning	- 	2,055,870
Retained Earnings - Ending	<u>\$</u>	2,268,944



CRWC2 Page 1 10/17/16 01:28 PM


	Account	1	Description	Dec 31, 2014	Dec 31, 2015 Unadjusted	Adjustments	Dec 31, 2015 Adjusted	Workpaper
	105	1A		100,659.88	102,639.88		102,639.88	Bank Rec
	110	A	Cash - Bank of America 0001-6413-7426	204,129.84	191,669.43		191,669.43	. Bank Rec
	112	A	Cash - First National Bank 2257	252,775.99	307,574.19		307,574.19	Bằnk Rec
•	113	A	Cash - First National Bank 26399	240,254.21	268,104.85		268,104.85	Bank Rec
	114	A	Cash - First National Bank 0448	23,554.70	40,427.39		40,427.39	Bank Rec
	115	A	Certificates of Deposit -Texas Bank	50,502.40	50,603.48		50,603.48	History
	116	Α	Money Market - The Bank & Trust	12,161.05	13,305.13		13,305.13	Balance
	117	A	Certificates of Deposit -The Bank & Trust	50,000.00	50,000.00	_p . *1	50,000.00	Balance
	118	A	Certificate of Deposit #2 - The Bank and Tru	50,000.00	50,000.00	•	50,000.00	Balance
	, 119,	A	Transfers	0.00	0.00		0.00	
	120	Ą٠	Raymond James Stock Investments	0.00	51,982.65	*	51,982.65	Strnt
	~ 121	A	Employee Advances	0.00	0.00		. 0.00	A
	123	A	Prepaid Federal Income Tax	0.00	0.00		0.00	j. ŝ~
	125	A	Water Deposits - City of San Angelo	1,005.00	1,005.00		1,005.00	N/C -
	127	A	Autos / Trucks 99.06 To adjust deprecation expense to	266,906.00	294,398.95		294,399.00	D/S
			actual.		ng.	0.05		***
ł	130	Α	House - Carlsbad	10,000.00	00.000,01*		10,000.00	_D/S
	131	2	Improvements 99.02 To reclassify capital improvements 99.02 To reclassify capital improvements 99.02 To reclassify capital improvements 99.03 To reclassify payment on private pipeline cosntruction. 99.06 To adjust deprecation expense to actual. 99.10 To reclassify value of water wells		3,771,127.24	3,866.74 8,114.19 21,534.22 (5,000.00) 0/61 4,000.00	3,803,643.00	D/S
			* purchased with land.	v.	*	4,000.00	v	_ z
	132	A ·	1 Land 199.06 To adjust deprecation expense to actual. 199.10 To reclassify value of water wells purchased with land.	1,572,945.00	1,744,959.61	0.39	1,740,960.00	D/S
	133	A	Office Building	351,163.00	351,163.00		351,163.00	D/S
	134	A	Automatic Meter Reading System	360,268.00	360,268.00		360,268.00	.D/S
	135	A	Equipment	1,835,246.95	2,016,519.36		2,018,519.00	D/S
		,	99.06 To adjust deprecation expense to actual. 99.08 To reclassify phone system.	•	i _k	(0.36) 2,000.00`		,
	136	A	River Ranch Estates .	316,417.00	316,417.00	•	316,417.00	D/S
	137	A,	Mctal Bldg & Slab	56,449.00	56,449.00		56,449.00	D/S
ļ	139	A	Accumulated Depreciation . 99.06 To adjust deprecation expense to actual.	(5,491,599.00)	(5,637,068.00)	(329,249.00)	(5,966,317.00)	D/S
						•		4



Concho Rural Water Corporation Trial Balance Worksheet

CRWC2 Page 2 10/17/16 01:28 PM

Account		T Description	Dec 31, 2014	Dec 31, 2015 Unadjusted	Adjustments	Dec 31, 2015 Adjusted	Workpaper
140		A Organization Costs	32,351.00	32,351.00		. 32,351.00	N/C
142		A Accumulated Amortization	(32,351.00)	(32,351.00)	ŧ,	(32,351.00)	N/C
143	٠,	A New Booster Station	0.00	0.00		0.00	
144	1	A Receivable - Tom Green Freshwater #1	0.00	142.79		142.79	
145	A	A A/R - Mitchell Toyota	0.00	300.91	*	300.91	
150	A	Note Receivable - Shareholder	75,828.34	86,913.82		96,813.82	
		99.09 To record office building rent received by JoAnn that should be CRWC.	* *		9,900.00		
y.*		Total Assets	3,907,706.36	4,498,903 68	(288,833.16)	4,210,070.52	
200	L	Estimated Tax Payments	0.00	0.00	•	0.00	
202	L	Federal Income Tax Payable 99.07 To adjust FIT expense to actual.	(16,525.00)	(49,324.00)	12,983.00	(36,341.00)	Lacerte
. 205	L	A/P Marvin Morgan (Land)	(10,000.00)	(10,000.00)		(10,000.00)	
207	L	FICA / Medicare Payable	0.00	(3,803.97)		(3,803.97)	Draft
208	L	FUTA Payable	(357.38)	(432.04)		(432.04)	Draft
209	L	SUTA Payable	(34.50)	(91.29)	A	(91.29)	TWC Form
210	L	Child Support Payable	0.00	0.00		0.00	
211	L	Aflac Payable	0.00	0.00		0.00	
214	L	N/P - Ben Wiese	(2,000.00)	(2,000.00)		(2,000.00)	
215	L	N/P - JoAnn Wiese	(647,701.92)	(647,701.92)		(647,701.92)	
216	L	N/P - Vernon Sears	(30.00)	(30.00)		(30.00)	
217	L	N/P - Mini Excavator	0.00	0.00		0.00	
229	L	N/P - Ford Motor Credit '13 F550	(38,078.99)	(29,336.07)		(29,336.07)	Balance
231	L	N/P - Ford Motor Credit - Ford F250	(7,602.25)	0.00		0.00	
232	Ļ	N/P - Ford Motor Credit - F450	(10,890.11)	0.00		0.00	
236	L	N/P - San Angelo Banking Center 10263700	(192,696.68)	(156,717.12)		(156,717.12)	History
237	L	N/P - San Angelo Banking Center 14000289	(304,160.99)	(283,072.10)		(283,072.10)	History
242	L.	N/P - San Angelo Banking Center 10749900	(288,210.60)	(266,736.82)		(266,736.82)	History
253	L	N/P - San Angelo Banking Center 10944900	(12,684.04)	(6,275.18)		(6,275.18)	• History
259	L	N/P - Trey Wood Land	0.00	(95,978.76)		(95,978.76)	Amort Sch
264	L	N/P - Parn & Micki Sutters	(7,291.77)	(4,101.12)	*	(4,101.12)	Amort Sch
268	L	N/P - Texas State Bank 49302	(23,295.52)	(12,643.83)		(12,643.83)	History
269	L	N/P - Texas State Bank	(84,420.18)	(73,682.74)		(73,682.74)	History
270	L	N/P - Texas State Bank 49141	(133,709.09)	(109,243.45)	•	(109,243.45)	History




* *

Concho Rural Water Corporation Trial Balance Worksheet

CRWC2 **
Page 3
10/17/16 01:28 PM


Á	: Account	;	Γ Description	Dec 31, 2014	Dec 31, 2015 Unadjusted	Adjustments	Dec 31; 2015 Adjusted	Workpaper
	278	1,_	- N/P - Henry Curtis \$1,200.00	(44,429.08)	(34,001.84)		(34,001.84)	Amort Sch
	293	I	× N/P - Ditch Witch	0.00	(27,449.78)		(27,449.78)	Amort Sch
	296	I	N/P - John Deere Construction	(2,231.84)	0.00,	<i>t</i> -	0.00	
	299	Ì.	N/P - John Deere / 2014 180 Excavator 99.05 To adjust to note balance per stmt	0.00	(118,373.58)	2,369.52	(116,004.06)	Stmt
	330	- L	Common Stock	(11,000.00)	(11,000.00)		(11,000.00)	
	340	. L	Paid In Capital,	(14,486.83)	(14,486.83)	p.e	(14,486.83)	
•	350	L	Retained Earnings .	(1,864,991.26)	(2,055,869,59)		(2,055,869.59)	,
£			Total Liabilities/Equity	(3,716,828.03)	(4,012,352.03)	15,352.52	(3,996,999.51)	
	÷		A _a		T		*1	
,	402	R	Sales 99.03 To reclassify payment on private	(1,909,398.20)	(1,988,427.69)		(1,981,617.94)	
		•	pipeline cosntruction. 99.04 To reclassify reimbursement for	1 ,		5,000.00	k .	
	• 4		sales revenue accidently deposted into CRWC's bank account.	1	ь	1,809.75		
	408	R	Insurance Proceeds	0.00	0.00		0.00	*
	412	R	Rent Income 99.09 To record office building rent received by JoAnn that should be CRWC.	0.00	(2,200.00)	(11,000.00)	(13,200.00)	. •
	,»,	_	* * *			(11,000.00)	(5.4.5.4.5)	
	422	R	Interest Income 99.01 To reclassify dividend income.	(1,237.15)	*(3,227.81)	1,982.65	(1,245.16)	
	423	R	Dividend Income 99.01 To reclassify dividend income.	0.00	0.00	(1,982.65)	(1,982.65)	1099-DIV
,-	432	R	Sale Of Assets	(6,000.00)	0.00	•	0,00	* d
_			Total Revenue	(1,916,635.35)	(1,993,855.50)	(4,190.25)	(1,998,045.75)	
	500	É	COGS-Water Purchases	124,864.96	97,671.11	ŧ	97,671.11	
	502	E	Accounting	8,970.00	8,625.00		8,625.00	
	503	E	Auto Expense	24,394.62	19,203.19		19,203.19	
	504	Е	Advertising	7,338.75	15,741.20	•	15,741.20	
•	505	E	Bank Charges	6,036.93	6,173.21		6,173.21	
	507	E	Contract Labor	13,945.04	11,632.38		11,632.38	*
	508	E	Depreciation 99.06 To adjust deprecation expense to actual.	411,775.00	145,469.00	329,249.00	474,718.00	D/S
	510	Е	Donations	2,935.00	5,950.00	, ·	5,950.00	
	512		Dues and Subscriptions	663.60	946.45		946.45 •	



Concho Rural Water Corporation Trial Balance Worksheet

CRWC2 Page 4 10/17/16 01:28 PM

Account		T Description	Dec 31, 2014	Dec 31, 2015 Unadjusted	Adjustments ,	Dec 31, 2015 Adjusted	Workpaper '
515)	E Equipment Rental	4, 267.82	9,803.23		9,803.23	- '
/ 516	I	Fees & Permits	1,231.00	0.00		0.00	
517	I	E Insurance / AFLAC	938.93	(608.24)	i a	(608.24)	*,
* 518	E	Insurance	33,938.06	36,912.24		36,912.24	
519	E	Life Insurance	1,174.92	3,630.37	•	3,630.37	
520	E	Interest 99.05 To adjust to note balance per stmt.	79,357.14	80,833.66	(2,369.52)	78,464.14	
522	E	Legal and Professional	. 1,115.00	15,085.14	•	15,085.14	
523	E	Management Fee on Rental 99.09 To record office building rent received by JoAnn that should be CRWC.	0.00	220.00	1,100.00	1,320.00	
524	E	Licenses and Registration	1,848.65	1,795.06	4	1,795.06	
525		License and Fees	±1,265.00	0.00		0.00	
526		Materials 99.02 To reclassify capital improvements.	93,578.91	₄ 140,385.81	(33,515.15)	106,869.97	
		99.06 To adjust deprecation expense to actual.		.	(0 69)		
52.7	E	Meals And Entertainment	86.15	0.00		0.00	ž .
, 529	Е	Mileage Expense	0.00	6,051.69		6,051.69	
530	E,	Oil and Gas	56.086.56	44,124.26		44,124.26	•
532	E	Office Expense 99 08 To reclassify phone system.	7,869.54	7,825.20	(2,000.00)	5,825.20	
.334	E	Postage	20,902.85	16,171.00		16,171.00	
536	E	Refunds	8, 696.52	8,884.95		8,884.95	3
538	* E	Rents	7,500.00	2,500.00		2,500.00	•
539	E.	Security Service	528.82	959.44		959,44	
540	E	Repairs and Maintenance	69,183.44	60,338.85		60,338.85	
541	Е	Salaries - Officers	184,000.00	204,192.21		204,192.21	
542 .	"E	Salaries	174,713.26	195,955.74		195,955.74	
. 543	E	Samples	31,917.86	33,634.00		33,634.00	
544·	Е	Supplies **	, 9 , 256.37	3,512.84		3,512.84	
[*] 54 [*] 5	E	Payroli Taxes	28,173.36	31,452.41		31,452.41	
546	Е	Taxes 99.04 To reclassify reimbursement for sales revenue accidently deposted into CRWC's bank account.	99,125.36 .·	56,334.76	(1,809.75)	54,525.01	
547	Е	Telephone	11,277.10	12,446.28	•	12,446.28	
548	E	Uniforms	6,778.98	5,440.70		·^ 5,440.70	
550	Е	Utilities	103,581.80	110,200.58	•	110,200.58	
				ė.			




Basis: Adjusted

Concho Rural Water Corporation Trial Balance Worksheet

CRWC2 Page 5 10/17/16 01:28 PM

Account	T	Description	Dec 31, 2014	Dec 31, 2015 Unadjusted	Adjustments	Dec 31, 2015 Adjusted	Workpaper	
900,	E [*]	Nondeductible Penalties	3,864.72	935.13	,	935.13		
901	E	Nondeductible Donations	250.00	0.00		0.00		
990	E	Federal Income Taxes 99.07 To adjust FIT expense to actual,	82,325.00	106,875.00	(12,983.00)	93,892.00	Lacerte	٤,
ча		Total Expense	1,725,757.02	1,507,303.85	277,670.89	1,784,974.74	. 1	
ervy r		Total Profit/(Loss)	190,878.33	0.00 486,551.65	(273,480.64)	213,071.01		
Current Ye	ar:	Current Profit/(Loss)(408,072	2.14) Ye	ear To Date Profit	/(Loss)	213,071.01		
Prior Ye	ar:	Current Profit/(Loss) (498,387	7.26) Ye	ar To Date Profit	/(Loss)	190.878.33		





WATER UTILITY TARIFF

. Docket Number: 43895

<u>Concho Rural Water Corporation</u> (Utility Name) 8174 US Highway 87 North (Business Address)

San Angelo, Texas 76901 (City, State, Zip Code) ; (325) 658-2961 (Area Code/Telephone)

This tariff is effective for utility operations under the following Certificate of Convenience and Necessity:

11361

This tariff is effective in the following county:

Tom Green

This tariff is effective in the following cities or unincorporated towns (if any):

<u>None</u>

This tariff is effective in the following subdivisions or systems:


See attached list

TABLE OF CONTENTS

The above utility lists the following sections of its tariff (if additional pages are needed for a section, all pages should be numbered consecutively):

SECTION 1.0 RATE SCHEDULE	2
SECTION 2.0 SERVICE RULES AND POLICIES	4
SECTION 3.0 EXTENSION POLICY	11
SECTION 4.0 DROUGHT CONTINGENCY PLAN	15

APPENDIX A -- SAMPLE SERVICE AGREEMENT APPENDIX B - APPLICATION FOR SERVICE



SECTION 1.0 -- RATE SCHEDULE

Section 1.01 - Rates

5/8" or 3/4"	30.00 (Includes o gallons)	\$ <u>1.75</u> per 1000 gallons, 0-10,000 gallons .
1"	\$ <u>42.41</u>	\$2.40 per 1000 gallons, 10,001-20,000 gallons
11/2"	\$ <u>80.59</u>	" \$2.90 per 1000 gallons, 20,001-30,000 gallons
2 "· ,	\$ <u>126.59</u>	\$3.40 per 1000 gallons, 30,001-40,000 gallons
` `3"	\$ <u>234.20</u>	\$3.90 per 1000 gallons, 40,001-50,000 gallons
4"	\$ <u>279.00</u>	\$5.25 per 1000 gallons, 50,001-over gallons


FORM OF PAYMENT: The utility will accept the following form(s) of payment:

Cash X, Check X, Money Order X, Credit Card X, Other (specify): Bank Draft
THE UTILITY MAY REQUIRE EXACT CHANGE FOR PAYMENTS AND MAY REFUSE TO ACCEPT
PAYMENTS MADE USING MORE THAN \$1.00 IN SMALL COINS. A WRITTEN RECEIPT WILL BE GIVEN
FOR CASH PAYMENTS.

Section 1.02 - Miscellaneous Fees

TAP FEE......\$750.00

TAP FEE COVERS THE UTILITY'S COSTS FOR MATERIALS AND LABOR TO INSTALL A STANDARD RESIDENTIAL 5/8" or 3/4" METER. AN ADDITIONAL FEE TO COVER UNIQUE COSTS IS PERMITTED IF LISTED ON THIS TARIFF.



SECTION 1.0 - RATE SCHEDULE (Continued)

PASS THROUGH PROVISION:

For utilities subject to changes in cost imposed by any non-affiliated provider of purchased water or sewer or a groundwater conservation district having jurisdiction over the Utility, these increases (decreases) shall be passed through as an adjustment to the gallonage charge according to the formula:

Adjusted Gallonage Rate (AG) =G + [B/(1 - L)], Where:


AG = adjusted gallonage charge, rounded to nearest one cent;

G = approved gallonage charge, per 1,000 gallons;

B = change in fee (per 1,000 gallons);

L = water or sewer line loss for preceding 12 months, not to exceed 0.15 (15%)

To implement or modify the pass through provision, the utility must comply with all notice and other requirements of 30 TAC §24.21(b)(2).



SECTION 2.0 -- SERVICE RULES AND POLICIES

(B) Tap or Reconnect Fees

A new customer requesting service at a location where service has not previously been provided must pay a tap fee as provided in Section 1. A customer requesting service where service has previously been provided must pay a reconnect fee as provided in Section 1. Any applicant or existing customer required to pay for any costs not specifically set forth in the rate schedule pages of this tariff shall be given a written explanation of such costs prior to request for payment and/or commencement of construction. If the applicant or existing customer does not believe that these costs are reasonable or necessary, the applicant or existing customer shall be informed of their right to appeal such costs to the PUC or such other regulatory authority having jurisdiction over the utility's rates in that portion of the utility's service area in which the applicant's or existing customer's property(ies) is located.

Fees in addition to the regular tap fee may be charged if listed specifically in Section 1 to cover unique costs not normally incurred as permitted by 30 TAC 24.86(a)(1)(C). For example, a road bore for customers outside a subdivision or residential area could be considered a unique cost.


(C) Easement Requirement

Where recorded public utility easements on the service applicant's property do not exist or public road right-of-way easements are not available to access the applicant's property, the Utility may require the applicant to provide it with a permanent recorded public utility easement on and across the applicant's real property sufficient to provide service to that applicant. Such easement(s) shall not be used for the construction of production, storage, transmission or pressure facilities unless they are needed for adequate service to that applicant.

Section 2.04 - Utility Response to Applications for Service

After the applicant has met all the requirements, conditions and regulations for service, the utility will install tap, meter and utility cut-off valve and/or take all necessary actions to initiate service. The utility will serve each qualified applicant for service within 5 working days unless line extensions or new facilities are required. If construction is required to fill the order and if it cannot be completed within 30 days, the utility will provide the applicant with a written explanation of the construction required and an expected date of service.

Except for good cause where service has previously been provided, service will be reconnected within one working day after the applicant has met the requirements for reconnection.



SECTION 2.0 -- SERVICE RULES AND POLICIES

All backflow prevention assemblies or devices shall be tested upon installation by a TCEQ certified backflow prevention assembly tester and certified to be operating within specifications. Backflow prevention assemblies which are installed to provide protection against health hazards must also be tested and certified to be operating within specifications at least annually by a certified backflow prevention assembly tester.

If the utility determines that a backflow prevention assembly or device is required, the utility will provide the customer or applicant with a list of TCEQ certified backflow prevention assembly testers. The customer will be responsible for the cost of installation and testing, if any, of backflow prevention assembly or device. The customer should contact several qualified installers to compare prices before installation. The customer must pay for any required maintenance and annual testing and must furnish a copy of the test results demonstrating that the assembly is functioning properly to the utility within 30 days after the anniversary date of the installation unless a different date is agreed upon.


Section 2.08 - Access to Customer's Premises

The utility will have the right of access to the customer's premises at all reasonable times for the purpose of installing, testing, inspecting or repairing water mains or other equipment used in connection with its provision of water service, or for the purpose of removing its property and disconnecting lines, and for all other purposes necessary to the operation of the utility system including inspecting the customer's plumbing for code, plumbing or tariff violations. The customer shall allow the utility and its personnel access to the customer's property to conduct any water quality tests or inspections required by law. Unless necessary to respond to equipment failure, leak or other condition creating an immediate threat to public health and safety or the continued provision of adequate utility service to others, such entry upon the customer's property shall be during normal business hours and the utility personnel will attempt to notify the customer that they will be working on the customer's property. The customer may require any utility representative, employee, contractor, or agent seeking to make such entry identify themselves, their affiliation with the utility, and the purpose of their entry.

All customers or service applicants shall provide access to meters and utility cutoff valves at all times reasonably necessary to conduct ordinary utility business and after normal business hours as needed to protect and preserve the integrity of the public drinking water supply.

Section 2.09 - Meter Requirements, Readings, and Testing

One meter is required for each residential, commercial, or industrial connection. All water sold by the utility will be billed based on meter measurements. The utility will provide, install, own and maintain meters to measure amounts of water consumed by its customers.



SECTION 2.0 -- SERVICE RULES AND POLICIES

Section 2.11- Payments

All payments for utility service shall be delivered or mailed to the utility's business office. If the business office fails to receive payment prior to the time of noticed disconnection for non-payment of a delinquent account, service will be terminated as scheduled. Utility service crews shall not be allowed to collect payments on customer accounts in the field. Payment of an account by any means that has been dishonored and returned by the payer or payee's bank, shall be deemed to be delinquent. All returned payments must be redeemed with cash or valid money order. If a customer has two returned payments within a twelve month period, the customer shall be required to pay a deposit if one has not already been paid.

Section 2.12 - Service Disconnection

(A) With Notice

Utility service may be disconnected if the bill has not been paid in full by the date listed on the termination notice. The termination date must be at least 10 days after the notice is mailed or hand delivered.

The utility is encouraged to offer a deferred payment plan to a customer who cannot pay an outstanding bill in full and is willing to pay the balance in reasonable installments. However, a customer's utility service may be disconnected if a bill has not been paid or a deferred payment agreement entered into within 26 days from the date of issuance of a bill and if proper notice of termination has been given.

Notice of termination must be a separate mailing or hand delivery in accordance with the PUC Rules.


(B) Without Notice

Utility service may also be disconnected without notice for reasons as described in the PUC Rules.

Section 2.13 - Reconnection of Service

Utility personnel must be available during normal business hours to accept payments on the day service is disconnected and the following day unless service was disconnected at the customer's request or due to a hazardous condition.

Service will be reconnected within 36 hours after the past due bill, reconnect fees and any other outstanding charges are paid or the conditions which caused service to be disconnected are corrected.



SECTION 3.0 -- EXTENSION POLICY

Sèction 3.01 - Standard Extension Requirements

Line Extension and Construction Charges: No Contribution in Aid of Construction may be required of any customer except as provided for in this approved extension policy.

The Utility is not required to extend service to any applicant outside of its certified service area and will only do so under terms and conditions mutually agreeable to the Utility and the applicant, in compliance with PUC rules and policies, and upon extension of the Utility's certified service area boundaries by the PUC.

The applicant for service will be given an itemized statement of the costs, options such as rebates to the customer, sharing of construction costs between the utility and the customer, or sharing of costs between the customer and other applicants prior to beginning construction.

Section 3.02 - Costs Utilities and Service Applicants Shall Bear

Within its certified area, the utility will pay the cost of the first 200 feet of any water main or distribution line necessary to extend service to an individual residential customer within a platted subdivision.

However, if the residential customer requesting service purchased the property after the developer was notified in writing of the need to provide facilities to the utility, the utility may charge for the first 200 feet. The utility must also be able to document that the developer of the subdivision refused to provide facilities compatible with the utility's facilities in accordance with the utility's approved extension policy after receiving a written request from the utility.


Residential customers will be charged the equivalent of the costs of extending service to their property from the nearest transmission or distribution line even if that line does not have adequate capacity to serve the customer. However, if the customer places unique, non-standard service demands upon the system, the customer may be charged the additional cost of extending service to and throughout their property, including the cost of all necessary transmission and storage facilities necessary to meet the service demands anticipated to be created by that property.

Unless an exception is granted by the PUC, the residential service applicant shall not be required to pay for costs of main extensions greater than 2" in diameter for water distribution and pressure wastewater collection lines and 6" in diameter for gravity wastewater lines.

Exceptions may be granted by the PUC if:

 adequate service cannot be provided to the applicant using the maximum line sizes listed due to distance or elevation, in which case, it shall be the utility's burden to justify that a larger diameter pipe is required for adequate service;

Docket No. 43895



SECTION 3.0 -- EXTENSION POLICY (Continued)

When a developer wishes to extend the system to prepare to service multiple new connections, the charge shall be the cost of such extension, plus a pro-rata charge for facilities which must be committed to such extension compliant with the TCEQ minimum design criteria. As provided by 30 TAC 24.85(e)(3), for purposes of this section, commercial, industrial, and wholesale customers shall be treated as developers.

A utility may only charge a developer standby fees for unrecovered costs of facilities committed to a developer's property under the following circumstances:


- Under a contract and only in accordance with the terms of the contract; or
- if service is not being provided to a lot or lots within two years after installation of
 facilities necessary to provide service to the lots has been completed and if the
 standby fees are included on the utility's approved tariff after a rate change
 application has been filed. The fees cannot be billed to the developer or collected
 until the standby fees have been approved by the commission or executive director.
- for purposes of this section, a manufactured housing rental community can only be charged standby fees under a contract or if the utility installs the facilities necessary to provide individually metered service to each of the rental lots or spaces in the community.

Section 3.04 - Appealing Connection Costs


The imposition of additional extension costs or charges as provided by Sections 3.0 - Extension Policy of this tariff shall be subject to appeal as provided in this tariff, PUC rules, or the rules of such other regulatory authority as may have jurisdiction over the utility's rates and services. Any applicant required to pay for any costs not specifically set forth in the rate schedule pages of this tariff shall be given a written explanation of such costs prior to payment and/or commencement of construction. If the applicant does not believe that these costs are reasonable or necessary, the applicant shall be informed of the right to appeal such costs to the PUC or such other regulatory authority having jurisdiction over the utility's rates in that portion of the utility's service area in which the applicant's property(is) is located.

Section 3.05 - Applying for Service

The Utility will provide a written service application form to the applicant for each request for service received by the Utility's business offices. A separate application shall be required for each potential service location if more than one service connection is desired by any individual applicant. Service application forms will be available at the Utility's business office during normal weekday business hours. Service applications will be sent by prepaid first class United States mail to the address provided by the applicant upon request. Completed applications should be returned by hand delivery in case there are questions which might delay fulfilling the service request. Completed service applications may be submitted by mail if hand delivery is not possible.




SECTION 4.0 -- DROUGHT CONTINGENCY PLAN
(Utility must attach copy of TCEQ approved Drought Contingency Plan)



any major changes to the private water distribution facilities. The inspections shall be conducted during the Water System's normal business hours.

- C. The Water System shall notify the Customer in writing of any cross-connection of other potential contamination hazard which has been identified during the initial inspection or the periodic re-inspection.
- D. The Customer shall immediately remove or adequately isolate any potential cross-connections or other potential contamination hazards on his premises.
- E. The Customer shall, at his expense, properly install, test, and maintain any backflow prevention device required by the Water System. Copies of all testing and maintenance records shall be provided to the Water System.
- IV. ENFORCEMENT If the Customer fails to comply with the terms of the Service Agreement, the Water System shall, at its option, either terminate service or properly install, test, and maintain an appropriate backflow prevention device at the service connection. Any expenses associated with the enforcement of this agreement shall be billed to the Customer.


CUSTOMER'S				•		*
SIGNATURE:_	. P				-5	
	• .		£	4 , 9	7	,
DATE:	4	2	ŧ		<u>, , , , , , , , , , , , , , , , , , , </u>	



CRWC APPLICATION FOR WATER SERVICE

				PLIED:
(Cl	USTOMER) Print		DATE DES	
` .				OFFICE USE
HOME PHONE NUM	BER:	4.7	•	
DRIVERS LICENSE	#:		•	application
SOCIAL SECURITY	# ;	, , , , , , , , , , , , , , , , , , ,	•	received by:
WORK PLACE:	al 1-		• ·	,
WORK PHONE	#:	,		deposit: amtck#
CELL, PHONE	#:	. * ^r	•	connect:amtck#
PROJECT & OR OTHE	, 7 D ,		*	
SPOUSE & OR OTHE		,	•	tap: amt:ck#
DRIVERS LICENSE	#:	is.		bore: \$cash/ck#
SOCIAL SECURITY	***************************************			Guaranteed by:
WORK PLACE: WORK PHONE CELL NUMBER	#_ *			14 - C C - 1' - C
WUKK THUNE CELL NUMBED	#:		•	ltr of Credit from:
CELL NUMBER	#:	. 2	!	,
EMAIL ADDRESS				
*				*
HAVE YOU HAD SERVICE WIT	H US BEFOREyesn	o If so, where?	· ·	
		•	,, _{**}	
NEXT OF KIN ADDRESS/PHON	E NUMBER . 2 A		Ą	
NEXT OF KIN ADDRESS/PHON	E NUMBER i		4	
NEXT OF KIN ADDRESS/PHON	E NUMBER			
NEXT OF KIN ADDRESS/PHONI		,	MAÎLING A	ADDRESS:
SERVICE ADDR	RESS:		MAÎLING A	
SERVICE ADDR	RÉSS:	STREET		
SERVICE ADDR	RÉSS:	STREET	MAÎLING A	<u> </u>
SERVICE ADDR	RESS:	STREET/	MAILING A	
SERVICE ADDR	RESS:	STREET/	MAILING A	
SERVICE ADDR STREET: SUBDIVISION: Previous #ddress:	City	STREET/ CITY, ZIF ,State_	MAILING A BOX #: CODE: approx. dates	
SERVICE ADDR STREET: SUBDIVISION: Previous #ddress:	City	STREET/ CITY, ZIF ,State_	MAILING A BOX #: CODE: approx. dates	
SERVICE ADDR STREET: SUBDIVISION: Previous address: BUYING LAND FROM:	City	STREET, CITY, ZIE,State	MAILING A BOX #: CODE: approx. dates ESS & PHONE #:	t.
SERVICE ADDR STREET: SUBDIVISION: Previous address: BUYING LAND FROM:	City	STREET, CITY, ZIE,State	MAILING A BOX #: CODE: approx. dates	t.
SERVICE ADDR STREET: SUBDIVISION: Previous address: BUYING LAND FROM:	City	STREET, CITY, ZIE ,State ADDRE	MAILING A BOX #: CODE: approx. dates ESS & PHONE #: DESCRIPTION OF PROB	t.
SERVICE ADDR STREET: SUBDIVISION: Previous address: BUYING LAND FROM:	City	STREET, CITY, ZIE,State	MAILING A BOX #: CODE: approx. dates ESS & PHONE #:	t.
h.'	City	STREET, CITY, ZIE ,State ADDRE	MAILING A BOX #: CODE: approx. dates ESS & PHONE #: DESCRIPTION OF PROB	t.
SERVICE ADDR STREET: SUBDIVISION: Previous address: BUYING LAND FROM:	City	STREET, CITY, ZIF ,StateADDRELEGALBlock	MAILING A BOX #:	PERTY:


DESIRED WATER METER SIZE WILL BE A 3/4" BY 5/8" UNLESS OTHERWISE SPECIFIED **A COPY OF CUSTOMER DRIVERS LICENSE REQUIRED**



PURPOSE: Concho Rural Water. (CRWC) is responsible for protecting the drinking water supply from contamination or pollution which could result from improper private water distribution system construction or configuration and for providing water service in accordance with Texas Commission on Environmental Quality(TCEQ) rules and regulations. This service agreement is intended to notify each applicant of applicable plumbing restrictions to protect the public's health and welfare and to establish the terms under which retail water service will be provided.

AGREEMENT BETWEEN CRWC AND APPLICANT/CUSTOMER:

- A. Each applicant must sign this agreement before CRWC will begin water service. In addition, when service to an existing connection has been suspended or terminated, CRWC will not reestablish service unless it has a signed copy of this agreement from the customer seeking to be reconnected and the customer has met all other lawful conditions required for the restoration of utility service.
- B. CRWC agrees to sell and deliver water to the applicant/customer and the applicant/customer agrees to purchase and receive water from CRWC accordance with the rules and regulations of CRWC in its approved tariff on file with the TCEQ, Chapter 291 Regulations of TCEQ.
- C. The application/customer grants CRWC the right to install the water meter and the pipe and appurtenances necessary to connect the meter on the property of the applicant/customer at a point mutually agreeable to CRWC and the applicant/customer. The applicant/customer will allow CRWC access at all reasonable times to its property and equipment located upon the applicant/customer's premises for the purpose of reading the water meter, repairing or replacing existing facilities.
- D. The applicant/customer will install, at his own expense, a service line from water meter including a cutoff valve on the applicant/customer's side of the meter. The applicant/customer will be responsible for the maintenance and repair of this service line and will hold CRWC harmless from any claims/demands for damage to real or personal occurring beyond the point the applicant/customer connects to the water meter.
- E. If the applicant/customer's property does not have a designated easement, the applicant/customer agrees to grant CRWC an easement/right of way for the purpose of installing, maintaining and operating such pipe lines, meter valves and any other equipment which may be deemed necessary for the provision of the utility and service to that applicant/customer. CRWC will restore the applicant/customer's property as nearly as possible to its original condition after installations or repairs. The applicant/customer agrees not to interfere with CRWC's employees in the discharge of their duties. The applicant/customer agrees not to tamper with or interfere with any of the equipment installed on the applicant/customer's premises.
- F. Applicants for the water service where service has not been previously provided must submit a complete Customer Service Inspection certificate signed by a licensed inspector within 30 days after service is initiated to certify that there are no cross connections or other potential sources of contamination. Failure to submit the completed form is grounds for termination of service.
- G. The applicant/customer shall grant CRWC access to his property during regular business hours to check the applicant/customer's facilities for illegal connections, unsafe plumbing practices, or cross connections in compliance with the Chapter 290- Regulations of the TCEQ when there is reason to believe that cross connection or other potential contamination hazards exist, or after any alterations to the applicant/customer's plumbing system.
- H. If CRWC notifies a applicant/customer in writing of any cross-connection or potential contamination hazard; the customer shall immediately remove or adequately isolate any cross-connections or potential contamination hazards. If a applicant/customer chooses to isolate potential hazard, the customer/applicant shall, at his/her expense, properly install, test and maintain a back-flow prevention device required by CRWC. Copies of all required testing and maintenance records shall be provided to CRWC for TCEQ review.
- I. No application, agreement, or contract for service may be assigned or transferred without the written consent of CRWC. J. Enforcement: If the applicant/customer fails to comply with terms of this Service Agreement, CRWC may terminate service in accordance with the Chapter 291 TCEQ Rules. If the customer violates the "RESTRICTIONS" below or if there are potential cross connections or other potential contamination hazards that the customer refuse to immediately remove or adequately isolate, CRWC at its option, may terminate service or install, test and maintain a back-flow prevention device at the service connection. Any cost with the installation, testing or maintenance of a back-flow device must be paid by the applicant/customer.
- K. All water will be measured and billed by meters, furnished, installed, owned and maintained by CRWC. The meter and/or connection are for the sole use of the applicant/customer t serve water to one swelling, business or property. The applicant/customer shall not share, resell, or sub-meter water to another dwelling business, property, etc without specific written authorization of CRWC and in compliance with applicable laws and regulations. All meters and water lines and other equipment furnished by CRWC (excepting the applicant/customer's individual service line from the point of connection to the applicant/customer's point of ultimate use) are and shall remain the sole property of CRWC. All Tap charges are for the privilege of receiving retail service from CRWC, not purchase of meters or lines.



RESTRICTIONS: The following unacceptable practices are prohibited by CRWC and Chapter 290, TCEQ regulations.

A. No direct connection between the public-drinking water supply and a potential source of contamination is permitted.

Potential sources of contamination shall be isolated from the public water system by air-gap or an appropriate back-flow

prevention device.

B. No cross connection between the public-drinking water supply and a private water system is permitted. These potential threats to the public drinking water supply shall be eliminated at the service connection of an air-gap or a reduced pressure-zone back-flow prevention device.

C. No connection which allows water to be returned to the public-drinking water supply, is permitted.

D. No pipe or pipe-fitting which contains more than 0.25% lead may be used for the installation or repair of plumbing connection, which provides water for human use.


E. No solder or flux which contains more than 0.2% lead can be used for the installation or repair of plumbing at any connection, which provides water for human use.

LIMITATION OF PRODUCT /SERVICE LIABILITY: Public water utilities are required deliver water to the customer's side of the meter or service connection which meets potability and pressure standards of TCEQ. CRWC will not be damaged by disruption of or fluctuations in water service whatever the cause. CRWC will not accept liability for injuries or damages persons or property due to disruption of water service caused by(1) acts of god(2) acts of third parties not subject to the control of the Utility if the Utility has undertaken such preventive measures as are required by TCEQ rules,(3) electrical. power failures, or(4) termination of water service pursuant to its tariff and TCEQ rules.


FIRE PROTECTION: CRWC is not required by law and does not provide fire protection or firefighting services and does not accept liability for fire-related injuries or damages to persons or properties caused or aggravated by the availability (or lack thereof) of water or water pressure(or lack thereof) during fire emergencies. CRWC may(but is not required to) contract with individual applicants to provide water services capacities to their properties in excess of TCEQ's domestic water system regulations so that such water volumes and additional water service capacities shall be provided only in response to and according to plans and specifications prepared by the applicant's registered professional engineer. CRWC does not profess, state, warrant, guarantee, or imply that such additional water service capability is complaint with any state or local fire code or is adequate or sufficient for firefighting.

The applicant has been shown a copy of the Utility's T.E.C.Q. 's approved tariff and agrees to pay the rates in the tariff and abide by the requirements in this application including Drought Contingency Plan.

		,4
,		
Applicant's Signature	7	Date.



Tom Green		COUN	TY(IES), TEXA
Dear Customer: Alexand	der Construction Company	Date Notice Mailed ,	
Name of Applicant Co	oncho Rural Water Corporal	tion has filed an appl	ication for a
		361 ,	
decertify a portion(s)	of N/A		with the
, , , , , , , , , , , , , , , , , , , ,		e of Decertified Utility)	-
Public Utility commission	on of Texas to prov	vide water .	
rable demay commission	i i i i caus to pro	(specify 1) water or 2) sew	er or 3) water & sewer
utility service in Tom	Green	ja Š	County(ies)
2	•		र 🕏
The proposed utility se	ervice area is locate	ed approximately 9. miles	west
* [direction] of downtow	∩ San Angelo	[City or Town]	Texas.
Number): 8174 US Highw		is available at (Utility Address and 6901 (325) 658-2961	d Phone
Number): 8174 US Highw	ay 87 N, San Angelo, TX 76	6901 (325) 658-2961	}
Number): 8174 US Highw	ay 87 N, San Angelo, TX 76		2011
Number): 8174 US Highw The current utility rate	ay 87 N, San Angelo, TX 76 * s which were first 6	6901 (325) 658-2961	}
Number): 8174 US Highw The current utility rate	ay 87 N, San Angelo, TX 76	effective on <u>October 1</u>	}
Number): 8174 US Highw The current utility rate y Flat Rate of \$ -OR- y Base Rate Including per	ay 87 N, San Angelo, TX 76 * s which were first 6 Per connection	effective on October 1 Miscellaneous Fees Regulatory Assessment Tap Fee (Average Actual Cost)	2011
Number): 8174 US Highw The current utility rate y Flat Rate of \$ OR- y Base Rate Including per 6 tion for:	ay 87 N, San Angelo, TX 76 * s which were first 6 Per connection gallons	effective on October 1 Miscellaneous Fees Regulatory Assessment Tap Fee (Average Actual Cost) Reconnecting fee:	2011 1% \$750.00\$
Number): 8174 US Highw The current utility rate y Flat Rate of \$ -OR- y Base Rate Including per 9 tion for: 5/8" mete	s which were first of Per connection gallons er \$30.00	effective on October 1 Miscellaneous Fees Regulatory Assessment Tap Fee (Average Actual Cost) Reconnecting fee: - Non Payment (\$25.00 max)	2011 1% \$750.00* \$ \$25.00
Number): 8174 US Highw The current utility rate y Flat Rate of \$ -OR- y Base Rate Including per cition for: 5/8" mete 1" mete	ay 87 N, San Angelo, TX 76 * s which were first 6 Per connection gallons er \$30.00 \$42.41	effective on October 1 Miscellaneous Fees Regulatory Assessment Tap Fee (Average Actual Cost) Reconnecting fee: - Non Payment (\$25.00 max) - Transfer	2011 1% \$750.00 \$ 25.00 \$ 25.00
Number): 8174 US Highw The current utility rate y Flat Rate of \$ -OR- y Base Rate Including per Cition for: 5/8" mete 1" mete 1 1/2" mete	ay 87 N, San Angelo, TX 76 * s which were first 6 Per connection gallons er \$30.00 er \$42.41 er \$80.59	effective on October 1 Miscellaneous Fees Regulatory Assessment Tap Fee (Average Actual Cost) Reconnecting fee: - Non Payment (\$25.00 max) - Transfer - Customer's request	2011 1% \$750.00 _ 4 \$ \$25.00 \$ 25.00 \$ 35.00
Number): 8174 US Highw The current utility rate y Flat Rate of \$ -OR- y Base Rate Including per 9 tion for: 5/8" mete 1" mete 2" mete	ay 87 N, San Angelo, TX 76 * s which were first 6 Per connection gallons er \$30.00 \$42.41	effective on October 1 Miscellaneous Fees Regulatory Assessment Tap Fee (Average Actual Cost) Reconnecting fee: - Non Payment (\$25.00 max) - Transfer - Customer's request Late fee	2011 1% \$750.00_* \$ \$25.00 \$25.00 \$35.00 \$5.00 or 109
Number): 8174 US Highw The current utility rate y Flat Rate of \$ -OR- y Base Rate Including per Cition for: 5/8" mete 1" mete 1 1/2" mete	ay 87 N, San Angelo, TX 76 * s which were first 6 Per connection gallons er \$30.00 er \$42.41 er \$80.59	effective on October 1 Miscellaneous Fees Regulatory Assessment Tap Fee (Average Actual Cost) Reconnecting fee: - Non Payment (\$25.00 max) - Transfer - Customer's request Late fee Returned Check charge	2011 1% \$750.00 \$ \$25.00 \$25.00 \$35.00 \$5.00 or 10% \$20.00
Number): 8174 US Highw The current utility rate y Flat Rate of \$ -OR- y Base Rate Including per _0 tion for: 5/8" mete 1" mete 2" mete 2" mete	s which were first e Per connection gallons er \$30.00 er \$42.41 er \$80.59 er \$126.59	effective on October 1 Miscellaneous Fees Regulatory Assessment Tap Fee (Average Actual Cost) Reconnecting fee: - Non Payment (\$25.00 max) - Transfer - Customer's request Late fee Returned Check charge Customer Deposit (\$50.00 max)	2011 1% \$750.00+ \$ \$25.00 \$25.00 \$35.00 \$5.00 or 109
Number): 8174 US Highw The current utility rate y Flat Rate of \$ -OR- y Base Rate Including per 9 tion for: 5/8" mete 1" mete 2" mete	ay 87 N, San Angelo, TX 76 * s which were first 6 Per connection gallons er \$30.00 er \$42.41 er \$80.59 er \$126.59 Per 1,000	effective on October 1 Miscellaneous Fees Regulatory Assessment Tap Fee (Average Actual Cost) Reconnecting fee: - Non Payment (\$25.00 max) - Transfer - Customer's request Late fee Returned Check charge	2011 1% \$ 750.00



Persons who wish to intervene or comment should write the:

Filing Clerk
Public Utility Commission of Texas
1701 North Congress Avenue
P.O. Box 13326
Austin, Texas 78711-3326

within thirty (30) days from the date of this publication or notice. A public hearing will be held only if a legally sufficient hearing request is received or if the commission on its own motion requests a hearing. Only those individuals who submit a written hearing request or a written request to be notified if a hearing is set will receive notice if a hearing is scheduled.

If a public hearing is requested, the Commission will not issue the CCN and will forward the application to the State Office of Administrative Hearings (SOAH) for a hearing. If no settlement is reached and an evidentiary hearing is held, the SOAH will submit a recommendation to the commission for final decision. If an evidentiary hearing is held, it will be a legal proceeding similar to a civil trial in state district court.


IF A HEARING IS HELD, it is important that you or your representative attend to present your concerns. Your request serves only to cause a hearing to be held and is not used during the hearing.

If you are a landowner with a tract of land at least 25 acres or more, and is partially or wholly located within the proposed area, you may request to be excluded from the proposed area (or "opt out") by providing written notice to the commission within (30) days from the date that notice was provided by the applicant. All requests to opt out of the requested service area must include a scaled, general location map and a metes and bounds description of the tract of land.


Persons who meet the requirements to opt out, and wish to request this option should file the required documents with the:

Filing Clerk
Public Utility Commission of Texas
1701 North Congress Avenue
P.O. Box 13326
Austin, Texas 78711-3326

A copy of the request to opt out of the proposed area must also be sent to the applicant. Staff may request additional information regarding your request.



Tom Green	COUN	TY(IES), TEXAS
Dear Customer: Tony E. Cain	Date Notice Mailed	20
Name of Applicant Concho Rural Water Corporation	on , has filed an appli	ication for a
CCN to obtain or amend CCN No. (s) 113		
decertify a portion(s) of N/A	b 3	with the
	of Decertified Utility)	
Public Utility commission of Texas to provi	ide water .	. 1
utility service in Tom Green	(specify 1) water or 2) sew	er or 3) water & sewer) County(ies).
The proposed utility service area is located	d approximately 9 miles	west
	[City or Town]	
Tan cation of dominating the angelo		
	,,,,,,,,,,,,,,,,,,,,,,,,,,,,,,,,,,,,,,,	r CAGO!
A copy of the proposed service area map i Number): 8174 US Highway 87 N, San Angelo, TX 769	is available at (Utility Address and	
A copy of the proposed service area map i	is available at (Utility Address and	
A copy of the proposed service area map i	is available at (Utility Address and 901 (325) 658-2961	
A copy of the proposed service area map in Number): 8174 US Highway 87 N, San Angelo, TX 769 The current utility rates which were first expressions are supplied to the suppl	is available at (Utility Address and 901 (325) 658-2961 ffective on <u>October 1</u>	i Phone
A copy of the proposed service area map in Number): 8174 US Highway 87 N, San Angelo, TX 769 The current utility rates which were first expression of \$ Per connection	is available at (Utility Address and 901 (325) 658-2961 ffective on October 1 Miscellaneous Fees	i Phone , , , , , , , , , , , , , , , , , , ,
A copy of the proposed service area map in Number): 8174 US Highway 87 N, San Angelo, TX 769 The current utility rates which were first expression and the service area map in Number): Per connection -OR-	is available at (Utility Address and 901 (325) 658-2961 ffective on October 1 Miscellaneous Fees Regulatory Assessment	i Phone 20 11
A copy of the proposed service area map in Number): 8174 US Highway 87 N, San Angelo, TX 769 The current utility rates which were first end of the connection of the connection of the current utility rates which were first end of the current utility rates which were first end of the current utility rates which were first end of the current utility rates which were first end of the current utility rates which were first end of the current utility rates which were first end of the current utility rates which were first end of the current utility rates which were first end of the current utility rates which were first end of the current utility rates which were first end of the current utility rates which were first end of the current utility rates which were first end of the current utility rates which were first end of the current utility rates which were first end of the current utility rates which were first end of the current utility rates which were first end of the current utility rates which were first end of the current utility rates which were first end of the current utility rates which were first end of the current utility rates which were first end of the current utility rates which were first end of the current utility rates and the current utility rates which were first end of the current utility rates and the current utility rates are current utility rates.	is available at (Utility Address and 901 (325) 658-2961 ffective on October 1 Miscellaneous Fees Regulatory Assessment Tap Fee (Average Actual Cost)	20 11 1% \$750.00
A copy of the proposed service area map in Number): 8174 US Highway 87 N, San Angelo, TX 768 The current utility rates which were first end of the connection of the current utility rates which were first end of the current utility rates which were first end of the current utility rates which were first end of the current utility rates which were first end of the current utility rates which were first end of the current utility rates which were first end of the current utility rates which were first end of the current utility rates which were first end of the current utility rates which were first end of the current utility rates which were first end of the current utility rates which were first end of the current utility rates which were first end of the current utility rates which were first end of the current utility rates which were first end of the current utility rates which were first end of the current utility rates which were first end of the current utility rates which were first end of the current utility rates which were first end of the current utility rates which were first end of the current utility rates which were first end of the current utility rates which were first end of the current utility rates which were first end of the current utility rates which were first end of the current utility rates which were first end of the current utility rates which were first end of the current utility rates which were first end of the current utility rates which were first end of the current utility rates which were first end of the current utility rates which were first end of the current utility rates which were first end of the current utility rates which were first end of the current utility rates which were first end of the current utility rates which were first end of the current utility rates which were first end of the current utility rates which were first end of the current utility rates which were first end of the current utility rates which were first end of the current utility rates which we	is available at (Utility Address and 901 (325) 658-2961 ffective on October 1 Miscellaneous Fees Regulatory Assessment Tap Fee (Average Actual Cost) Reconnecting fee:	20 11 1% \$750.00 \$
A copy of the proposed service area map in Number): 8174 US Highway 87 N, San Angelo, TX 769 The current utility rates which were first experience of the connection of the current utility rates which were first experience of the current utility rates which were first experience of the current utility rates which were first experience of the current utility rates which were first experience of the current utility rates which were first experience of the current utility rates which were first experience of the current utility rates which were first experience of the current utility rates which were first experience of the current utility rates which were first experience of the current utility rates which were first experience of the current utility rates which were first experience of the current utility rates which were first experience of the current utility rates which were first experience of the current utility rates which were first experience of the current utility rates which were first experience of the current utility rates which were first experience of the current utility rates which were first experience of the current utility rates which were first experience of the current utility rates and the current utility rates are current utility rates.	is available at (Utility Address and 901 (325) 658-2961 ffective on October 1 Miscellaneous Fees Regulatory Assessment Tap Fee (Average Actual Cost) Reconnecting fee: - Non Payment (\$25.00 max)	1 Phone 20 11 1% \$750.00 \$ \$25.00
A copy of the proposed service area map in Number): 8174 US Highway 87 N, San Angelo, TX 769 The current utility rates which were first end of the current utility rates which were first end of the current utility rates which were first end of the current utility rates which were first end of the current utility rates which were first end of the current utility rates which were first end of the current utility rates which were first end of the current utility rates which were first end of the current utility rates which were first end of the current utility rates which were first end of the current utility rates which were first end of the current utility rates which were first end of the current utility rates which were first end of the current utility rates which were first end of the current utility rates which were first end of the current utility rates which were first end of the current utility rates which were first end of the current utility rates which were first end of the current utility rates which were first end of the current utility rates which were first end of the current utility rates which were first end of the current utility rates which were first end of the current utility rates which were first end of the current utility rates and the current utility rates which were first end of the current utility rates which were first end of the current utility rates and the current utility rates are current utility rates.	is available at (Utility Address and 901 (325) 658-2961 ffective on October 1 Miscellaneous Fees Regulatory Assessment Tap Fee (Average Actual Cost) Reconnecting fee: - Non Payment (\$25.00 max) - Transfer	20 11 1% \$750.00 \$ \$25.00 \$25.00
A copy of the proposed service area map in Number): 8174 US Highway 87 N, San Angelo, TX 768 The current utility rates which were first end of the current utility rates which were first end of the current utility rates which were first end of the current utility rates which were first end of the current utility rates which were first end of the current utility rates which were first end of the current utility rates which were first end of the current utility rates which were first end of the current utility rates which were first end of the current utility rates which were first end of the current utility rates which were first end of the current utility rates which were first end of the current utility rates which were first end of the current utility rates which were first end of the current utility rates which were first end of the current utility rates which were first end of the current utility rates which were first end of the current utility rates which were first end of the current utility rates which were first end of the current utility rates which were first end of the current utility rates which were first end of the current utility rates which were first end of the current utility rates which were first end of the current utility rates which were first end of the current utility rates which were first end of the current utility rates which were first end of the current utility rates which were first end of the current utility rates which were first end of the current utility rates which were first end of the current utility rates which were first end of the current utility rates which were first end of the current utility rates which were first end of the current utility rates which were first end of the current utility rates which were first end of the current utility rates which were first end of the current utility rates which were first end of the current utility rates which were first end of the current utility rates and the current utility rates and the current utility rates and the current	is available at (Utility Address and 901 (325) 658-2961 ffective on October 1 Miscellaneous Fees Regulatory Assessment Tap Fee (Average Actual Cost) Reconnecting fee: - Non Payment (\$25.00 max)	20 11 1% \$750.00 \$ \$25.00 \$35.00
A copy of the proposed service area map in Number): 8174 US Highway 87 N, San Angelo, TX 768 The current utility rates which were first experience of the current utility rates which were first experience of the current utility rates which were first experience of the current utility rates which were first experience of the current utility rates which were first experience of the current utility rates which were first experience of the current utility rates which were first experience of the current utility rates which were first experience of the current utility rates which were first experience of the current utility rates which were first experience of the current utility rates which were first experience of the current utility rates which were first experience of the current utility rates which were first experience of the current utility rates which were first experience of the current utility rates which were first experience of the current utility rates which were first experience of the current utility rates which were first experience of the current utility rates which were first experience of the current utility rates which were first experience of the current utility rates which were first experience of the current utility rates which were first experience of the current utility rates which were first experience of the current utility rates which were first experience of the current utility rates which were first experience of the current utility rates which were first experience of the current utility rates which were first experience of the current utility rates which were first experience of the current utility rates and the current utility rates are current utility rates. 5/8" meter \$\frac{\frac{\frac{\frac{\frac{\frac{\frac{\frac{\frac{\frac{\frac{\frac{\frac{\frac{\frac{\frac{\frac{\frac{\frac{\frac{\frac{\frac{\frac{\frac{\frac{\frac{\frac{\frac{\frac{\frac{\frac{\frac{\frac{\frac{\frac{\frac{\frac{\frac{\frac{\frac{\frac{\frac{\frac{\frac{\frac{\frac{\frac{\frac{\frac{\frac{\frac{\frac	is available at (Utility Address and 901 (325) 658-2961 ffective on October 1 Miscellaneous Fees Regulatory Assessment Tap Fee (Average Actual Cost) Reconnecting fee: - Non Payment (\$25.00 max) - Transfer - Customer's request Late fee	20 11 1% \$750.00 \$ \$25.00 \$25.00
A copy of the proposed service area map in Number): 8174 US Highway 87 N, San Angelo, TX 768 The current utility rates which were first end of the current utility rates which were first end of the current utility rates which were first end of the current utility rates which were first end of the current utility rates which were first end of the current utility rates which were first end of the current utility rates which were first end of the current utility rates which were first end of the current utility rates which were first end of the current utility rates which were first end of the current utility rates which were first end of the current utility rates which were first end of the current utility rates which were first end of the current utility rates which were first end of the current utility rates which were first end of the current utility rates which were first end of the current utility rates which were first end of the current utility rates which were first end of the current utility rates which were first end of the current utility rates which were first end of the current utility rates which were first end of the current utility rates which were first end of the current utility rates which were first end of the current utility rates which were first end of the current utility rates which were first end of the current utility rates which were first end of the current utility rates which were first end of the current utility rates which were first end of the current utility rates which were first end of the current utility rates which were first end of the current utility rates which were first end of the current utility rates which were first end of the current utility rates which were first end of the current utility rates which were first end of the current utility rates which were first end of the current utility rates which were first end of the current utility rates which were first end of the current utility rates and the current utility rates and the current utility rates and the current	is available at (Utility Address and 901 (325) 658-2961 ffective on October 1 Miscellaneous Fees Regulatory Assessment Tap Fee (Average Actual Cost) Reconnecting fee: - Non Payment (\$25.00 max) - Transfer - Customer's request	20 11 1% \$750.00 \$ \$25.00 \$25.00 \$35.00 \$5.00 or 10%
A copy of the proposed service area map in Number): 8174 US Highway 87 N, San Angelo, TX 768 The current utility rates which were first experience of the current utility rates which were first experience of the current utility rates which were first experience of the current utility rates which were first experience of the current utility rates which were first experience of the current utility rates which were first experience of the current utility rates which were first experience of the current utility rates which were first experience of the current utility rates which were first experience of the current utility rates which were first experience of the current utility rates which were first experience of the current utility rates which were first experience of the current utility rates which were first experience of the current utility rates which were first experience of the current utility rates which were first experience of the current utility rates which were first experience of the current utility rates which were first experience of the current utility rates which were first experience of the current utility rates which were first experience of the current utility rates which were first experience of the current utility rates which were first experience of the current utility rates which were first experience of the current utility rates which were first experience of the current utility rates which were first experience of the current utility rates which were first experience of the current utility rates which were first experience of the current utility rates which were first experience of the current utility rates and the current utility rates are current utility rates. 5/8" meter \$\frac{\frac{\frac{\frac{\frac{\frac{\frac{\frac{\frac{\frac{\frac{\frac{\frac{\frac{\frac{\frac{\frac{\frac{\frac{\frac{\frac{\frac{\frac{\frac{\frac{\frac{\frac{\frac{\frac{\frac{\frac{\frac{\frac{\frac{\frac{\frac{\frac{\frac{\frac{\frac{\frac{\frac{\frac{\frac{\frac{\frac{\frac{\frac{\frac{\frac{\frac{\frac	is available at (Utility Address and 901 (325) 658-2961 ffective on October 1 Miscellaneous Fees Regulatory Assessment Tap Fee (Average Actual Cost) Reconnecting fee: - Non Payment (\$25.00 max) - Transfer - Customer's request Late fee Returned Check charge	20 11 1% \$750.00 \$ \$25.00 \$35.00 \$55.00 or 10% \$20.00
A copy of the proposed service area map in Number): 8174 US Highway 87 N, San Angelo, TX 769 The current utility rates which were first experience of the current utility rates which were first experience of the current utility rates which were first experience of the current utility rates which were first experience of the current utility rates which were first experience of the current utility rates which were first experience of the current utility rates which were first experience of the current utility rates which were first experience of the current utility rates which were first experience of the current utility rates which were first experience of the current utility rates which were first experience of the current utility rates which were first experience of the current utility rates which were first experience of the current utility rates which were first experience of the current utility rates which were first experience of the current utility rates which were first experience of the current utility rates which were first experience of the current utility rates which were first experience of the current utility rates which were first experience of the current utility rates which were first experience of the current utility rates which were first experience of the current utility rates which were first experience of the current utility rates which were first experience of the current utility rates and the current utility rates which were first experience of the current utility rates and the current utility rates which were first experience of the current utility rates and the current utility rates are current utility rates and the current utility rates are current utility rates. 5/8" meter \$\frac{\frac{\frac{\frac{\frac{\frac{\frac{\frac{\frac{\frac{\frac{\frac{\frac{\frac{\frac{\frac{\frac{\frac{\frac{\frac{\frac{\frac{\frac{\frac{\frac{\frac{\frac{\frac{\frac{\frac{\frac{\frac{\frac{\frac{\frac{\frac{\frac{\frac{\frac{\frac{\frac{\frac{\frac{\frac{\frac{\frac{\frac{\frac{\frac{\frac{\frac{\f	is available at (Utility Address and 901 (325) 658-2961 ffective on October 1 Miscellaneous Fees Regulatory Assessment Tap Fee (Average Actual Cost) Reconnecting fee: - Non Payment (\$25.00 max) - Transfer - Customer's request Late fee Returned Check charge Customer Deposit (\$50.00 max)	20 11 1% \$750.00 \$ \$25.00 \$35.00 \$5.00 or 10% \$20.00 \$50.00



Persons who wish to intervene or comment should write the:

Filing Clerk
Public Utility Commission of Texas
1701 North Congress Avenue
P.O. Box 13326
Austin, Texas 78711-3326

within thirty (30) days from the date of this publication or notice. A public hearing will be held only if a legally sufficient hearing request is received or if the commission on its own motion requests a hearing. Only those individuals who submit a written hearing request or a written request to be notified if a hearing is set will receive notice if a hearing is scheduled.

If a public hearing is requested, the Commission will not issue the CCN and will forward the application to the State Office of Administrative Hearings (SOAH) for a hearing. If no settlement is reached and an evidentiary hearing is held, the SOAH will submit a recommendation to the commission for final decision. If an evidentiary hearing is held, it will be a legal proceeding similar to a civil trial in state district court.


IF A HEARING IS HELD, it is important that you or your representative attend to present your concerns. Your request serves only to cause a hearing to be held and is not used during the hearing.

If you are a landowner with a tract of land at least 25 acres or more, and is partially or wholly located within the proposed area, you may request to be excluded from the proposed area (or "opt out") by providing written notice to the commission within (30) days from the date that notice was provided by the applicant. All requests to opt out of the requested service area must include a scaled, general location map and a metes and bounds description of the tract of land.


Persons who meet the requirements to opt out, and wish to request this option should file the required documents with the:

Filing Clerk
Public Utility Commission of Texas
1701 North Congress Avenue
P.O. Box 13326
Austin, Texas 78711-3326

A copy of the request to opt out of the proposed area must also be sent to the applicant. Staff may request additional information regarding your request.



Tom Green	COUNT	ry(IES), TEX
Dear Customer: Todd A. & Cora J. Compton	Date Notice Mailed	20
Name of Applicant Concho Rural Water Corpora	tion has filed an appli	cation for a
CCN to obtain or amend CCN No. (s) 11	361.	and to ,
decertify a portion(s) of N/A	: .	with the
(Name	e of Decertified Utility)	
	·	·*·
Public Utility commission of Texas to prov	vide water	
whilther nameles in True Course	(specify 1) water or 2) sewe	
utility service in Tom Green	*	County(ie:
The proposed utility service area is least	d approximately 0 miles	weet
The proposed utility service area is locate		
[direction] of downtown San Angelo	,[City or Town]	rexas.
A copy of the proposed service area map Number): 8174 US Highway 87 N, San Angelo, TX 70		Phone
		Phone
	6901 (325) 658-2961 	.3
Number): 8174 US Highway 87 N, San Angelo, TX 70 The current utility rates which were first of	6901 (325) 658-2961 	20 11
Number): 8174 US Highway 87 N, San Angelo, TX 70	effective on October 1	.3
Number): 8174 US Highway 87 N, San Angelo, TX 76 The current utility rates which were first only Flat Rate of \$ -OR- The properties of the current utility rates which were first only Flat Rate of \$ -OR- The properties of the current utility rates which were first only Flat Rate of \$ -OR- The properties of the current utility rates which were first only Flat Rate of \$ -OR- The properties of the current utility rates which were first only Flat Rate of \$ -OR- The properties of the current utility rates which were first only Flat Rate of \$ -OR- The properties of the current utility rates which were first only Flat Rate of \$ -OR- The properties of the current utility rates which were first only Flat Rate of \$ -OR- The properties of the current utility rates which were first only Flat Rate of \$ -OR- The properties of the current utility rates which were first only Flat Rate of \$ -OR- The properties of the current utility rates which were first only Flat Rate of \$ -OR- The properties of the current utility rates which were first only Flat Rate of \$ -OR- The properties of the current utility rates which were first only Flat Rate of \$ -OR- The properties of the current utility rates which were first only Flat Rate of the current utility rates which were first only Flat Rate of the current utility rates which were first only Flat Rate of the current utility rates which were first only Flat Rate of the current utility rates which were first only Flat Rate of the current utility rates which were first only Flat Rate of the current utility rates which were first only Flat Rate of the current utility rates which were first only Flat Rate of the current utility rates which were first only Flat Rate of the current utility rates which were first only Flat Rate of the current utility rates which were first only Flat Rate of the current utility rates which were first only Flat Rate of the current utility rates which were first only Flat Rate of the current utility rates which were first only Flat Rate o	effective on October 1 Miscellaneous Fees	20 11
Number): 8174 US Highway 87 N, San Angelo, TX 76 The current utility rates which were first only Flat Rate of \$ Per connection Per connection Per connection per gallons ection for:	effective on October 1 Miscellaneous Fees Regulatory Assessment Tap Fee (Average Actual Cost) Reconnecting fee:	20 11 1% \$750.00 \$
Number): 8174 US Highway 87 N, San Angelo, TX 70 The current utility rates which were first only Flat Rate of \$ OR- OR- OR- ORS gallons of the current utility rates which were first only Flat Rate of \$ OR- OR- OR- OR- OR- OR- System of the current utility rates which were first only Flat Rate of \$ OR- OR- OR- OR- OR- OR- System of the current utility rates which were first only Flat Rate of \$ OR- OR- OR- OR- OR- OR- OR- OR	effective on October 1 Miscellaneous Fees Regulatory Assessment Tap Fee (Average Actual Cost) Reconnecting fee: - Non Payment (\$25.00 max)	20 11 1% \$750.00 \$ \$25.00
Number): 8174 US Highway 87 N, San Angelo, TX 70 The current utility rates which were first only Flat Rate of \$ -OR- Per connection -OR- Ty Base Rate Including per 0 gallons on the grade of the gallons of the ga	effective on October 1 Miscellaneous Fees Regulatory Assessment Tap Fee (Average Actual Cost) Reconnecting fee: - Non Payment (\$25.00 max) - Transfer	20 11 1% \$750.00 \$ \$25.00 \$25.00
Number): 8174 US Highway 87 N, San Angelo, TX 76 The current utility rates which were first only Flat Rate of \$ -OR- Per connection -OR- Rate Including per 0 gallons on the gallons of the gallons	effective on October 1 Miscellaneous Fees Regulatory Assessment Tap Fee (Average Actual Cost) Reconnecting fee: - Non Payment (\$25.00 max) - Transfer - Customer's request	20 11 1% \$750.00 \$ \$25.00 \$25.00 \$35.00
Number): 8174 US Highway 87 N, San Angelo, TX 76 The current utility rates which were first only Flat Rate of \$ -OR- Per connection -OR- System of the state of \$ 1" meter \$30.00 1" meter \$42.41 1 1/2" meter \$80.59 \(\) 2" meter \$126.59	Miscellaneous Fees Regulatory Assessment Tap Fee (Average Actual Cost) Reconnecting fee: - Non Payment (\$25.00 max) - Transfer - Customer's request Late fee	20 11 1% \$750.00 \$ \$25.00 \$25.00 \$35.00 \$5.00 or 10
Number): 8174 US Highway 87 N, San Angelo, TX 76 The current utility rates which were first only Flat Rate of \$ -OR- Per connection -OR- Rate Including per 0 gallons on the gallons of the gallons	Miscellaneous Fees Regulatory Assessment Tap Fee (Average Actual Cost) Reconnecting fee: - Non Payment (\$25.00 max) - Transfer - Customer's request Late fee Returned Check charge	20 11 1% \$750.00 \$ \$25.00 \$25.00 \$35.00 \$5.00 or 10 \$20.00
Number): 8174 US Highway 87 N, San Angelo, TX 76 The current utility rates which were first only Flat Rate of \$ Per connection	effective on October 1 Miscellaneous Fees Regulatory Assessment Tap Fee (Average Actual Cost) Reconnecting fee: - Non Payment (\$25.00 max) - Transfer - Customer's request Late fee Returned Check charge Customer Deposit (\$50.00 max)	20 11 1% \$750.00 \$ \$25.00 \$25.00 \$35.00 \$5.00 or 10
Number): 8174 US Highway 87 N, San Angelo, TX 76 The current utility rates which were first only Flat Rate of \$ Per connection -OR- Ty Base Rate Including per 0 gallons on the section for: 5/8" meter \$30.00 1" meter \$42.41 1 1/2" meter \$80.59 2" meter \$126.59 er\$ Per 1,000	Miscellaneous Fees Regulatory Assessment Tap Fee (Average Actual Cost) Reconnecting fee: - Non Payment (\$25.00 max) - Transfer - Customer's request Late fee Returned Check charge Customer Deposit (\$50.00 max) Meter test fee	20 11 1% \$ 750.00 \$ \$ 25.00 \$ 25.00 \$ 35.00 \$ 50.00 \$ 50.00
Number): 8174 US Highway 87 N, San Angelo, TX 76 The current utility rates which were first only Flat Rate of \$ Per connection	effective on October 1 Miscellaneous Fees Regulatory Assessment Tap Fee (Average Actual Cost) Reconnecting fee: - Non Payment (\$25.00 max) - Transfer - Customer's request Late fee Returned Check charge Customer Deposit (\$50.00 max)	20 11 1% \$ 750.00 \$ \$ 25.00 \$ 25.00 \$ 35.00 \$ 50.00 \$ 50.00



Persons who wish to intervene or comment should write the:

Filing Clerk
Public Utility Commission of Texas
1701 North Congress Avenue
P.O. Box 13326
Austin, Texas 78711-3326

within thirty (30) days from the date of this publication or notice. A public hearing will be held only if a legally sufficient hearing request is received or if the commission on its own motion requests a hearing. Only those individuals who submit a written hearing request or a written request to be notified if a hearing is set will receive notice if a hearing is scheduled.

If a public hearing is requested, the Commission will not issue the CCN and will forward the application to the State Office of Administrative Hearings (SOAH) for a hearing. If no settlement is reached and an evidentiary hearing is held, the SOAH will submit a recommendation to the commission for final decision. If an evidentiary hearing is held, it will be a legal proceeding similar to a civil trial in state district court.


IF A HEARING IS HELD, it is important that you or your representative attend to present your concerns. Your request serves only to cause a hearing to be held and is not used during the hearing.

If you are a landowner with a tract of land at least 25 acres or more, and is partially or wholly located within the proposed area, you may request to be excluded from the proposed area (or "opt out") by providing written notice to the commission within (30) days from the date that notice was provided by the applicant. All requests to opt out of the requested service area must include a scaled, general location map and a metes and bounds description of the tract of land.

Persons who meet the requirements to opt out, and wish to request this option should file the required documents with the:

Filing Clerk
Public Utility Commission of Texas
1701 North Congress Avenue
P.O. Box 13326
Austin, Texas 78711-3326

A copy of the request to opt out of the proposed area must also be sent to the applicant. Staff may request additional information regarding your request.



· —	om Green	COUNT	Y(IES), TEXAS
			\ \
·\$ [Dear Customer: Doralex Energy Inc.	Date Notice Mailed	
٠ ١	Name of Applicant Concho Rural Water Corpor	ration has filed an applic	cation for a
* (CCN to obtain or amend CCN No. (s) 1		and to
	lecertify a portion(s) of N/A		with the
		ne of Decertified Utility)	
	, , , , , , , , , , , , , , , , , , , ,	ia di Padaramaa dameyy	
P	Public Utility commission of Texas to pro	ovide water	
•	i	(specify 1) water or 2) sewer	r or 3) water & sewer)
u	itility service in Tom Green	λ	County(ies).
		,	
· T	he proposed utility service; area is local	ted approximately 9 miles v	west
	direction of downtown San Angelo	[City or Town]	Texas. '
	- ¿	7	
	copy of the proposed service area ma lumber): 8174 US Highway 87 N, San Angelo, TX		Phone
	•	· ·	
, т	he current utility rates which were first	effective on October 1	~ 20 11
Т	he current utility rates which were first	effective on October 1	20 11
	•		20 11
	the current utility rates which were first at Rate of \$ Per connection	Miscellaneous Fees	*
onthly Fla	et Rate of \$ Per connection	Miscellaneous Fees Regulatory Assessment	20 11
onthly Fla	et Rate of \$ Per connection se Rate Including per 0 gallons	Miscellaneous Fees	1%
onthly Fla	et Rate of \$ Per connection se Rate Including per 0 gallons	Miscellaneous Fees Regulatory Assessment Tap Fee (Average Actual Cost)	1%
onthly Fla	ret Rate of \$ Per connection -OR- se Rate Including per 0 gallons for:	Miscellaneous Fees Regulatory Assessment Tap Fee (Average Actual Cost) Reconnecting fee:	1% \$750.00 \$
onthly Fla	et Rate of \$ OR- se Rate Including per 0 gallons for: 5/8" meter \$30.00	Miscellaneous Fees Regulatory Assessment Tap Fee (Average Actual Cost) Reconnecting fee: - Non Payment (\$25.00 max)	1% \$750.00 \$ \$25.00
onthly Fla	Per connection OR- se Rate Including per 0 gallons for: 5/8" meter \$30.00 1" meter \$42.41	Miscellaneous Fees Regulatory Assessment Tap Fee (Average Actual Cost) Reconnecting fee: - Non Payment (\$25.00 max) - Transfer	1% \$750.00 \$ \$25.00 \$25.00
onthly Fla	Per connection OR- se Rate Including per 0 gallons for: 5/8" meter \$30.00 1" meter \$42.41 1 1/2" meter \$80.59	Miscellaneous Fees Regulatory Assessment Tap Fee (Average Actual Cost) Reconnecting fee: - Non Payment (\$25.00 max) - Transfer - Customer's request	1% \$750.00 \$ \$25.00 \$25.00 \$35.00
onthly Fla onthly Ba onnection	Per connection OR- se Rate Including per 0 gallons for: 5/8" meter \$30.00 1" meter \$42.41 1 1/2" meter \$80.59	Miscellaneous Fees Regulatory Assessment Tap Fee (Average Actual Cost) Reconnecting fee: - Non Payment (\$25.00 max) - Transfer - Customer's request Late fee.	1% \$750.00 \$ \$25.00 \$25.00 \$35.00 \$5.00 or 10%
onthly Fla conthly Ba connection Other\$	Per connection OR- se Rate Including per 0 gallons for: 5/8" meter \$30.00 1" meter \$42.41 1 1/2" meter \$80.59	Miscellaneous Fees Regulatory Assessment Tap Fee (Average Actual Cost) Reconnecting fee: - Non Payment (\$25.00 max) - Transfer - Customer's request Late fee. Returned Check charge	1% \$750.00 \$ \$25.00 \$25.00 \$35.00 \$5.00 or 10% \$20.00
lonthly Fla lonthly Ba onnection Other\$	Per connection OR- se Rate Including per 0 gallons for: 5/8" meter \$30.00 1" meter \$42.41 1 1/2" meter \$80.59 2" meter \$126.59	Miscellaneous Fees Regulatory Assessment Tap Fee (Average Actual Cost) Reconnecting fee: - Non Payment (\$25.00 max) - Transfer - Customer's request Late fee. Returned Check charge Customer Deposit (\$50.00 max)	1% \$750.00 \$ \$25.00 \$25.00 \$35.00 \$5.00 or 10% \$20.00

Persons who wish to intervene or comment should write the:

Filing Clerk
Public Utility Commission of Texas
1701 North Congress Avenue
P.O. Box 13326
Austin, Texas 78711-3326

within thirty (30) days from the date of this publication or notice. A public hearing will be held only if a legally sufficient hearing request is received or if the commission on its own motion requests a hearing. Only those individuals who submit a written hearing request or a written request to be notified if a hearing is set will receive notice if a hearing is scheduled.

If a public hearing is requested, the Commission will not issue the CCN and will forward the application to the State Office of Administrative Hearings (SOAH) for a hearing. If no settlement is reached and an evidentiary hearing is held, the SOAH will submit a recommendation to the commission for final decision. If an evidentiary hearing is held, it will be a legal proceeding similar to a civil trial in state district court.


IF A HEARING IS HELD, it is important that you or your representative attend to present your concerns. Your request serves only to cause a hearing to be held and is not used during the hearing.

If you are a landowner with a tract of land at least 25 acres or more, and is partially or wholly located within the proposed area, you may request to be excluded from the proposed area (or "opt out") by providing written notice to the commission within (30) days from the date that notice was provided by the applicant. All requests to opt out of the requested service area must include a scaled, general location map and a metes and bounds description of the tract of land.


Persons who meet the requirements to opt out, and wish to request this option should file the required documents with the:

Filing Clerk
Public Utility Commission of Texas
1701 North Congress Avenue
P.O. Box 13326
Austin, Texas 78711-3326

A copy of the request to opt out of the proposed area must also be sent to the applicant. Staff may request additional information regarding your request.



	£ 5	*	COUNTY(IES), TEXAS
Dear Customer: <u>J</u>	onn Goodman Jr. & Marital Trùst	Date Notice Mailed	20!
Name of Applicant	Concho Rural Water Corporation	on has filed a	an application for a
	mend CCN No. (s) 1136		and to
decertify a portion			with the
		of Decertified Utility)	*
Public Utility comm	nission of Texas to provi	de water '	
Public Office Collin	iission or rexas to provi	(specify 1) water	r or 2) sewer or 3) water & sewer)
utility service in	Tom Green *	((() () () () ()	County(ies).
• •			м
The proposed utilit	y service area is located	d approximately9	miles west
[direction] of dowr			Town] Texas.
	1	, 4	· .
		s available at (Utility Addr	ess and Phone
Number): 8174 US I	Highway 87 N, San Angelo, TX 769	901 (325) 658-2961 · ·	
* -			*
**		*	***************************************
**		•	20 11
**	rates which were first e	•	20 11
The current utility		ffective on October 1 Miscellaneous Fees	
The current utility of \$	rates which were first e	ffective on October 1 Miscellaneous Fees Regulatory Assessment	.1%
The current utility thly Flat Rate of \$ -OR- thly Base Rate Including p	rates which were first e	ffective on <u>October 1</u> Miscellaneous Fees Regulatory Assessment Tap Fee (Average Actual Co	. 1% ost) \$750.00
The current utility of	rates which were first enter the properties of t	ffective on October 1 Miscellaneous Fees Regulatory Assessment Tap Fee (Average Actual Co	05t) \$750.00 \$
The current utility of the current	rates which were first enter Per connection per 0 gallons	ffective on October 1 Miscellaneous Fees Regulatory Assessment Tap Fee (Average Actual Connecting fee: - Non Payment (\$25.0	0 max) \$25.00
The current utility othly Flat Rate of \$ -OR- othly Base Rate Including procession for: 5/8"	rates which were first engage of the per connection gallons meter \$30.00 meter \$42.41	ffective on October 1 Miscellaneous Fees Regulatory Assessment Tap Fee (Average Actual Connecting fee: - Non Payment (\$25.0) - Transfer	0 max) \$ 25.00 \$25.00
The current utility of the current utility of the current utility -ORORORORORORORO	rates which were first engage of the per connection gallons meter \$30.00 meter \$42.41 meter \$80.59	ffective on October 1 Miscellaneous Fees Regulatory Assessment Tap Fee (Average Actual Connecting fee: - Non Payment (\$25.0) - Transfer - Customer's request	1% ost) \$750.00 \$ 0 max) \$25.00 \$25.00 \$35.00
The current utility of the current utility of the current utility -OR- of	rates which were first engage of the per connection gallons meter \$30.00 meter \$42.41 meter \$80.59 meter \$126.59	Miscellaneous Fees Regulatory Assessment Tap Fee (Average Actual Control Reconnecting fee: - Non Payment (\$25.0) - Transfer - Customer's request	1% (5750.00) (5) (10 max) (525.00) (525.00) (535.00) (55.00 or 10%
The current utility of the current utility of the current utility -OR- of	rates which were first engage of the per connection gallons meter \$30.00 meter \$42.41 meter \$80.59	Miscellaneous Fees Regulatory Assessment Tap Fee (Average Actual Control Reconnecting fee: - Non Payment (\$25.0) - Transfer - Customer's request Late fee Returned Check charge	1% (5750.00) (5750.00) (5750.00) (5750.00) (5750.00) (5750.00) (5750.00) (5750.00) (5750.00) (5750.00) (5750.00) (5750.00) (5750.00) (5750.00) (5750.00) (5750.00) (5750.00) (5750.00) (5750.00) (5750.00) (5750.00) (5750.00) (5750.00) (5750.00) (5750.00) (5750.00) (5750.00) (5750.00) (5750.00) (5750.00) (5750.00) (5750.00) (5750.00) (5750.00) (5750.00) (5750.00) (5750.00) (5750.00) (5750.00) (5750.00) (5750.00) (5750.00) (5750.00) (5750.00) (5750.00) (5750.00) (5750.00) (5750.00) (5750.00) (5750.00) (5750.00) (5750.00) (5750.00) (5750.00) (5750.00) (5750.00) (5750.00) (5750.00) (5750.00) (5750.00) (5750.00) (5750.00) (5750.00) (5750.00) (5750.00) (5750.00) (5750.00) (5750.00) (5750.00) (5750.00) (5750.00) (5750.00) (5750.00) (5750.00) (5750.00) (5750.00) (5750.00) (5750.00) (5750.00) (5750.00) (5750.00) (5750.00) (5750.00) (5750.00) (5750.00) (5750.00) (5750.00) (5750.00) (5750.00) (5750.00) (5750.00) (5750.00) (5750.00) (5750.00) (5750.00) (5750.00) (5750.00) (5750.00) (5750.00) (5750.00) (5750.00) (5750.00) (5750.00) (5750.00) (5750.00) (5750.00) (5750.00) (5750.00) (5750.00) (5750.00) (5750.00) (5750.00) (5750.00) (5750.00) (5750.00) (5750.00) (5750.00) (5750.00) (5750.00) (5750.00) (5750.00) (5750.00) (5750.00) (5750.00) (5750.00) (5750.00) (5750.00) (5750.00) (5750.00) (5750.00) (5750.00) (5750.00) (5750.00) (5750.00) (5750.00) (5750.00) (5750.00) (5750.00) (5750.00) (5750.00) (5750.00) (5750.00) (5750.00) (5750.00) (5750.00) (5750.00) (5750.00) (5750.00) (5750.00) (5750.00) (5750.00) (5750.00) (5750.00) (5750.00) (5750.00) (5750.00) (5750.00) (5750.00) (5750.00) (5750.00) (5750.00) (5750.00) (5750.00) (5750.00) (5750.00) (5750.00) (5750.00) (5750.00) (5750.00) (5750.00) (5750.00) (5750.00) (5750.00) (5750.00) (5750.00) (5750.00) (5750.00) (5750.00) (5750.00) (5750.00) (5750.00) (5750.00) (5750.00) (5750.00) (5750.00) (5750.00) (5750.00) (5750.00) (5750.00) (5750.00) (5750.00) (5750.00) (5750.00) (5750.00) (5750.00) (5750.00) (5750.00) (5750.00) (5750.00) (5750.00) (5750.00) (5750.00) (5750.00) (5750.00) (57
The current utility of the current utility of the current utility The current utility OR- OR- OR- OR- OR- OR- OR- OR	rates which were first engage of the per connection gallons meter \$30.00 meter \$42.41 meter \$80.59 meter \$126.59	Miscellaneous Fees Regulatory Assessment Tap Fee (Average Actual Control Reconnecting fee: - Non Payment (\$25.0) - Transfer - Customer's request Late fee Returned Check charge Customer Deposit (\$50.00)	1% (5750.00 (5750.00 (5750.00 (5750.00 (5750.00 (5750.00 (5750.00 (5750.00 (5750.00 (5750.00 (5750.00 (5750.00 (5750.00 (5750.00 (5750.00 (5750.00 (5750.00 (5750.00 (5750.00 (5750.00 (5750.00 (5750.00 (5750.00 (5750.00 (5750.00 (5750.00 (5750.00 (5750.00 (5750.00 (5750.00 (5750.00 (5750.00 (5750.00 (5750.00 (5750.00 (5750.00 (5750.00 (5750.00 (5750.00 (5750.00 (5750.00 (5750.00 (5750.00 (5750.00 (5750.00 (5750.00 (5750.00 (5750.00 (5750.00 (5750.00 (5750.00 (5750.00 (5750.00 (5750.00 (5750.00 (5750.00 (5750.00 (5750.00 (5750.00 (5750.00 (5750.00 (5750.00 (5750.00 (5750.00 (5750.00 (5750.00 (5750.00 (5750.00 (5750.00 (5750.00 (5750.00 (5750.00 (5750.00 (5750.00 (5750.00 (5750.00 (5750.00 (5750.00 (5750.00 (5750.00 (5750.00 (5750.00 (5750.00 (5750.00 (5750.00 (5750.00 (5750.00 (5750.00 (5750.00 (5750.00 (5750.00 (5750.00 (5750.00 (5750.00 (5750.00 (5750.00 (5750.00 (5750.00 (5750.00 (5750.00 (5750.00 (5750.00 (5750.00 (5750.00 (5750.00 (5750.00 (5750.00 (5750.00 (5750.00 (5750.00 (5750.00 (5750.00 (5750.00 (5750.00 (5750.00 (5750.00 (5750.00 (5750.00 (5750.00 (5750.00 (5750.00 (5750.00 (5750.00 (5750.00 (5750.00 (5750.00 (5750.00 (5750.00 (5750.00 (5750.00 (5750.00 (5750.00 (5750.00 (5750.00 (5750.00 (5750.00 (5750.00 (5750.00 (5750.00 (5750.00 (5750.00 (5750.00 (5750.00 (5750.00 (5750.00 (5750.00 (5750.00 (5750.00 (5750.00 (5750.00 (5750.00 (5750.00 (5750.00 (5750.00 (5750.00 (5750.00 (5750.00 (5750.00 (5750.00 (5750.00 (5750.00 (5750.00 (5750.00 (5750.00 (5750.00 (5750.00 (5750.00 (5750.00 (5750.00 (5750.00 (5750.00 (5750.00 (5750.00 (5750.00 (5750.00 (5750.00 (5750.00 (5750.00 (5750.00 (5750.00 (5750.00 (5750.00 (5750.00 (5750.00 (5750.00 (5750.00 (5750.00 (5750.00 (5750.00 (5750.00 (5750.00 (5750.00 (5750.00 (5750.00 (5750.00 (5750.00 (5750.00 (5750.00 (5750.00 (5750.00 (5750.00 (5750.00 (5750.00 (5750.00 (5750.00 (5750.00 (5750.00 (5750.00 (5750.00 (5750.00 (5750.00 (5750.00 (5750.00 (5750.00 (5750.00 (5750.00 (5750.00 (5750.00 (5750.00 (5750.00 (5750.00 (5750.00 (5750.00 (5750.00 (5750.00 (5750.00 (5750.00
The current utility Ithly Flat Rate of \$ -OR- Ithly Base Rate Including procession for: 5/8" 1" 1 1/2" 2" Ither\$	rates which were first engage of the per connection gallons meter \$30.00 meter \$42.41 meter \$80.59 meter \$126.59 Per 1,000	Miscellaneous Fees Regulatory Assessment Tap Fee (Average Actual Control Reconnecting fee: - Non Payment (\$25.0) - Transfer - Customer's request Late fee Returned Check charge Customer Deposit (\$50.00) Meter test fee	1% (5750.00) (5750.00) (5750.00) (5750.00) (5750.00) (5750.00) (5750.00) (5750.00) (5750.00) (5750.00) (5750.00)
The current utility onthly Flat Rate of \$ -OR- onthly Base Rate Including procession for: 5/8" 1" 1 1/2"	rates which were first engage of the per connection gallons meter \$30.00 meter \$42.41 meter \$80.59 meter \$126.59 Per 1,000	Miscellaneous Fees Regulatory Assessment Tap Fee (Average Actual Control Reconnecting fee: - Non Payment (\$25.0) - Transfer - Customer's request Late fee Returned Check charge Customer Deposit (\$50.00)	0 max) \$750.00 \$ \$750.00 \$ \$25.00 \$25.00 \$35.00 \$5.00 or 10% \$20.00 \$50.00



Persons who wish to intervene or comment should write the:

Filing Clerk
Public Utility Commission of Texas
1701 North Congress Avenue
P.O. Box 13326
Austin, Texas 78711-3326

within thirty (30) days from the date of this publication or notice. A public hearing will be held only if a legally sufficient hearing request is received or if the commission on its own motion requests a hearing. Only those individuals who submit a written hearing request or a written request to be notified if a hearing is set will receive notice if a hearing is scheduled.

If a public hearing is requested, the Commission will not issue the CCN and will forward the application to the State Office of Administrative Hearings (SOAH) for a hearing. If no settlement is reached and an evidentiary hearing is held, the SOAH will submit a recommendation to the commission for final decision. If an evidentiary hearing is held, it will be a legal proceeding similar to a civil trial in state district court.


IF A HEARING IS HELD, it is important that you or your representative attend to present your concerns. Your request serves only to cause a hearing to be held and is not used during the hearing.

If you are a landowner with a tract of land at least 25 acres or more, and is partially or wholly located within the proposed area, you may request to be excluded from the proposed area (or "opt out") by providing written notice to the commission within (30) days from the date that notice was provided by the applicant. All requests to opt out of the requested service area must include a scaled, general location map and a metes and bounds description of the tract of land.


Persons who meet the requirements to opt out, and wish to request this option should file the required documents with the:

Filing Clerk
Public Utility Commission of Texas
1701 North Congress Avenue
P.O. Box 13326
Austin, Texas 78711-3326

A copy of the request to opt out of the proposed area must also be sent to the applicant. Staff may request additional information regarding your request.



Tom Green .		* *7			UNTY(IES), TEXA
Dear Custor	mer: John Good	lman Jr.	Date No	tice Mailed	20
		no Řural Water Corpora		has filed an a	pplication for a
		CCN No. (s) 11	1361 *	.^ .	and to
decertify a	portion(s) of		The state of the s		with the
**		(Name	e of Decertified	Utility)	
Public Utility	.commission	of Texas to pro	vide	water	at va
utility corrie	in Tom Cro			(specify 1) water or 2)	sewer or 3) water & sewe
utility service	e in Tom Gre	en , ,	· · ·	3	County(ies)
The propose	ed utility servi	ice area is locate	ed approximatel	y 9 mile	es west
		San Angelo			
		***************************************	*		,
*	•		-		- ,
	ie proposed s	ervice area map	is available at ((Utility Address	- ,
	ie proposed s		is available at ((Utility Address	- ,
	ie proposed s	ervice area map	is available at ((Utility Address	- ,
Number): §	ne proposed so B174 US Highway B	ervice area map	is available at (6901 (325) 658-296	(Utility Address a	- ,
Number): §	ne proposed so 8174 US Highway B utility rates v	ervice area map 37 N, San Angelo, TX 7 which were first	effective on Oc	(Utility Address a	and Phone
Number): §	ne proposed so 8174 US Highway B utility rates v	ervice area map 37 N, San Angelo, TX 7	effective on Oc	(Utility Address a 1 ctober 1 s Fees	and Phone
Number): § The current nthly Flat Rate of \$ nthly Base Rate Incl	utility rates v	ervice area map 37 N, San Angelo, TX 7 which were first Per connection	effective on Ocumentary Association (1990)	(Utility Address a 1 ctober 1 s Fees	and Phone
Number): § The current nthly Flat Rate of \$	utility rates v	ervice area map 37 N, San Angelo, TX 7 which were first Per connection 	effective on Ocean Regulatory Astropology	(Utility Address a ctober 1 s Fees ssessment age Actual Cost)	20 11
Number): § The current onthly Flat Rate of \$ onthly Base Rate Incl	utility rates v	ervice area map 37 N, San Angelo, TX 7 which were first Per connection	effective on Och Miscellaneous Regulatory As Tap Fee (Aver Reconnecting - Non Pay	Ctober 1 S Fees SSESSMENT age Actual Cost) of fee: coment (\$25.00 mage)	20 11 1% \$750.00 \$ \$25.00
Number): § The current of the state of \$ The current state stat	utility rates v OR- uding per 0 5/8" meter 1" meter	ervice area map 37 N, San Angelo, TX 7 which were first Per connection	effective on Oce Miscellaneous Regulatory As Tap Fee (Aver Reconnecting - Non Pay - Transfer	Ctober 1 S Fees Ssessment age Actual Cost) I fee: I ment (\$25.00 mars)	20 11 20 11 1% \$750.00 \$ \$25.00 \$25.00
Number): § The current onthly Flat Rate of \$ onthly Base Rate Incl	utility rates v OR- uding per 0 5/8" meter 1" meter 1 1/2" meter	ervice area map 37 N, San Angelo, TX 7 which were first Per connection	effective on Oce Miscellaneous Regulatory As Tap Fee (Aver Reconnecting - Non Pay - Transfer - Custom	Ctober 1 S Fees SSESSMENT age Actual Cost) of fee: coment (\$25.00 mage)	20 11 20 11 1% \$750.00 \$ \$25.00 \$25.00 \$35.00
Number): 5 The current othly Flat Rate of \$ othly Base Rate Included in the current in the cu	utility rates v OR- uding per 0 5/8" meter 1" meter	ervice area map 37 N, San Angelo, TX 7 which were first Per connection	effective on Oce Miscellaneous Regulatory As Tap Fee (Aver Reconnecting - Non Pay - Transfel - Custom Late fee	(Utility Address of a ctober 1	20 11 1% \$750.00 \$ \$25.00 \$35.00 \$5.00 or 100
Number): 5 The current nthly Flat Rate of \$ nthly Base Rate Inclinection for:	utility rates v OR- uding per 0 5/8" meter 1" meter 1 1/2" meter	ervice area map 37 N, San Angelo, TX 7 which were first Per connection	effective on Ocean Regulatory Astronomy Transfer Custom Late fee Returned Che	(Utility Address of a ctober 1	20 11 1% \$750.00 \$ \$25.00 \$35.00 \$5.00 or 100 \$20.00
The current of the cu	utility rates v OR- uding per 0 5/8" meter 1" meter 1 1/2" meter 2" meter	ervice area map 37 N, San Angelo, TX 7 which were first Per connection	effective on Oce Miscellaneous Regulatory As Tap Fee (Aver Reconnecting - Non Pay - Transfer - Custom Late fee Returned Che Customer Der Meter test fee	ctober 1 s Fees ssessment age Actual Cost) fee: ment (\$25.00 mar er's request sck charge posit (\$50.00 mar	20 11 1% \$750.00 \$ \$25.00 \$25.00 \$5.00 or 100 \$20.00 \$\$20.00 \$\$20.00
Number): § The current onthly Flat Rate of \$ onthly Base Rate Incl	utility rates v OR- uding per 0 5/8" meter 1" meter 1 1/2" meter 2" meter	ervice area map 37 N, San Angelo, TX 7 which were first Per connection	effective on Oce Miscellaneous Regulatory As Tap Fee (Aver Reconnecting - Non Pay - Transfer - Custom Late fee Returned Che Customer Der Meter test fee	ctober 1 s Fees ssessment age Actual Cost) fee: /ment (\$25.00 mar er's request eck charge posit (\$50.00 ma	20 11 1% \$750.00 \$ \$25.00 \$25.00 \$5.00 or 10 \$20.00 \$\$



Persons who wish to intervene or comment should write the:

Filing Clerk
Public Utility Commission of Texas
1701 North Congress Avenue
P.O. Box 13326
Austin, Texas 78711-3326

within thirty (30) days from the date of this publication or notice. A public hearing will be held only if a legally sufficient hearing request is received or if the commission on its own motion requests a hearing. Only those individuals who submit a written hearing request or a written request to be notified if a hearing is set will receive notice if a hearing is scheduled.

If a public hearing is requested, the Commission will not issue the CCN and will forward the application to the State Office of Administrative Hearings (SOAH) for a hearing. If no settlement is reached and an evidentiary hearing is held, the SOAH will submit a recommendation to the commission for final decision. If an evidentiary hearing is held, it will be a legal proceeding similar to a civil trial in state district court.

IF A HEARING IS HELD, it is important that you or your representative attend to present your concerns. Your request serves only to cause a hearing to be held and is not used during the hearing.

If you are a landowner with a tract of land at least 25 acres or more, and is partially or wholly located within the proposed area, you may request to be excluded from the proposed area (or "opt out") by providing written notice to the commission within (30) days from the date that notice was provided by the applicant. All requests to opt out of the requested service area must include a scaled, general location map and a metes and bounds description of the tract of land.

Persons who meet the requirements to opt out, and wish to request this option should file the required documents with the:

Filing Clerk
Public Utility Commission of Texas
1701 North Congress Avenue
P.O. Box 13326
Austin, Texas 78711-3326

A copy of the request to opt out of the proposed area must also be sent to the applicant. Staff may request additional information regarding your request.

Si desea informacion en Espanol, puede llamar al 1-888-782-8477

÷.

