
If you are a landowner with a tract of land at least 25 acres or more, that is partially or wholly located within the proposed area, you may request to exclude the tract from the proposed area (or "opt out") by providing written notice to the Commission within (30) days from the date that notice was provided by the applicant. All request to opt out of the requested service area must include a scaled, general location map and a metes and bounds description of the tract of land.

Persons who meet the requirements to opt out, and wish to request this option should file the required documents with the:

Public Utility Commission of Texas Central Records 1701 N. Congress, P. O. Box 13326 Austin, TX 78711-3326

A copy of the request to opt out of the proposed area must also be sent to the applicant. Staff may request additional information regarding your request.

Wildman, Paul B. et al		May 15, 2015
Wildman, Ruby & Strub, Loretta & Rutter, Peggy		May 15, 2015
OATH		
I,	John C. Kessel	,being duly sworn, file this form as
City Manager of the City of Schertz (indicate relationship to applicant, that is,		
representati and verify su application, application a	ve of applicant); that in such c ich form, am personally famili and have complied with all no	cer of corporation, or other authorized apacity, I am qualified and authorized to file ar with the notices given with this tice requirements in the application and such statements made and matters set for
Applicant's Authorized Representative		
If the applicant	ant to this form is any person o t, or its' attorney, a properly ve	other than the sole owner, partner, officer of erified Power of Attorney must be enclosed.
me this	and sworn to before  Ath  witness my hand and seal of o	day of

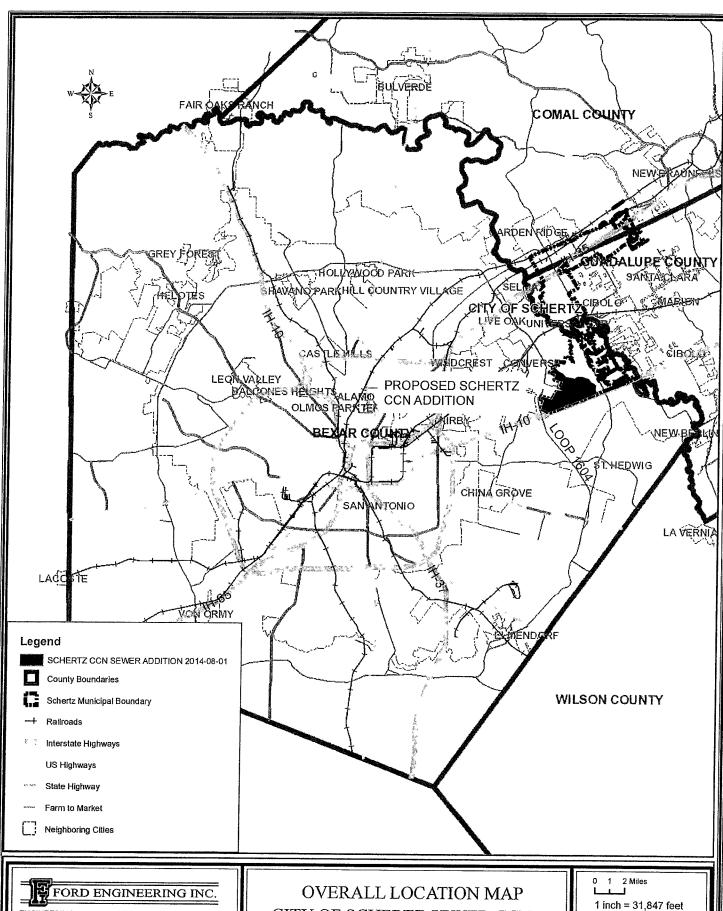


Notary Public in and for the State of Pexas

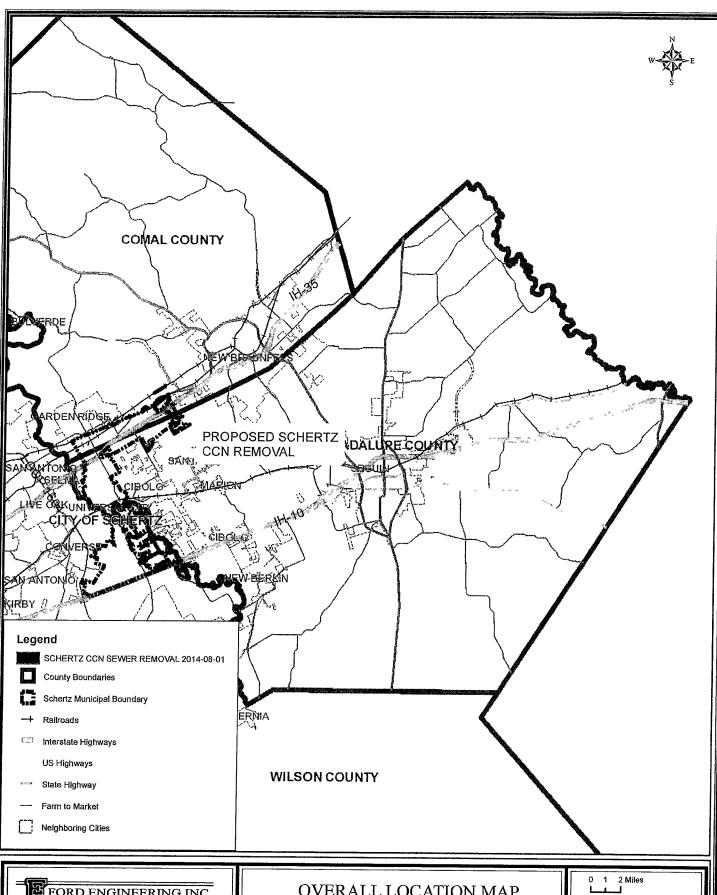
Sarah E. GONZalez Print or Type Name of Notary Public

Commission Expires

10/31/2016



ENGINEERING \* SURVEYING \* PLANNING 10927 WYE DRIVE, SUITE 104, SAN ANTONIO, TEXAS 78217 PHONE: (210) 590-4777 www.fordenglneering.com FACSIMILE: (210) 590-4940 TBPE No. F-1162 OVERALL LOCATION MAP CITY OF SCHERTZ SEWER CCN AMMENDED 1 inch = 31,847 feet FEI PROJ. 1122.3804 AUG 1, 2014



# FORD ENGINEERING INC.

ENGINEERING SURVEYING PLANNING
10927 WYE DRIVE, SUITE 104, SAN ANTONIO, TEXAS 78217
PHONE: (210) 590-4777 FACSIMILE: (210) 590-4940
www.fordengineering.com TBPE No. F-1162

OVERALL LOCATION MAP CITY OF SCHERTZ SEWER CCN **AMMENDED** 

1 inch = 31,847 feet FEI PROJ. 1122.3804 AUG 1, 2014

NOTICE OF APPLICATION TO AMEND SEWER CERTIFICATE OF CONVENIENCE AND NECESSITY (CCN) TO PROVIDE SEWER UTILITY SERVICE IN BEXAR AND GUADALUPE COUNTIES, TEXAS

To: 1518 Land Investments, LP 14185 Dallas Pkwy, Ste. 1150 Dallas, Texas 75254-4309

Date Notice Mailed: May 15, 2015

The City of Schertz filed an application with the Public Utility Commission of Texas to amend/decertify a portion of its sewer Certificate of Convenience and Necessity No. 20271 and to obtain dual certification with a portion of San Antonio River Authority CCN No. 20852 in Bexar and Guadalupe Counties.

The area of dual certification with San Antonio River Authority is approximately <u>3192</u> acres in Bexar County and is bounded on the north by Lower Seguin Rd.; on the east by FM 1518; on the south by IH-10 East; and on the west by TX-1604 Loop.

The area to be decertified by the City of Schertz is approximately <u>312</u> acres in Guadalupe County and is bounded on the north by IH-35; on the east by Nor-Tex Dr.; on the south by CR 380; and on the west by CR 377.

#### See enclosed map of proposed area.

The proposed amendment includes the following zip code: 78154.

A copy of the proposed service area map is available at:

<u>City of Schertz Public Works, 10 Commercial Place, Bldg. 2, Schertz, TX. 78154; Hours 8am – 5pm Monday – Friday; Phone: (210) 619-1800</u>

A request for a public hearing must be in writing. You must state (1) your name, mailing address, and daytime telephone number; (2) the applicant's name, application number or another recognizable reference to this application; (3) the statement, "I/we request a public hearing"; (4) a brief description of how you or the persons you represent, would be adversely affected by the granting of the application for a CCN; and (5) your proposed adjustment to the application or CCN which would satisfy your concerns and cause you to withdraw your request for a hearing.

Persons who wish to intervene or comment should write the:

Public Utility Commission of Texas Central Records 1701 N. Congress, P. O. Box 13326 Austin, TX 78711-3326

If you are a landowner with a tract of land at least 25 acres or more, that is partially or wholly located within the proposed area, you may request to exclude the tract from the proposed area (or "opt out") by providing written notice to the Commission within (30) days from the date that notice was provided by the applicant. All request to opt out of the requested service area must include a scaled, general location map and a metes and bounds description of the tract of land.

Persons who meet the requirements to opt out, and wish to request this option should file the required documents with the:

Public Utility Commission of Texas Central Records 1701 N. Congress, P. O. Box 13326 Austin, TX 78711-3326

A copy of the request to opt out of the proposed area must also be sent to the applicant. Staff may request additional information regarding your request.

Date Notice Mailed: May 15, 2015

# Notice to Neighboring Systems, Landowners and Cities

NOTICE OF APPLICATION TO AMEND SEWER CERTIFICATE OF CONVENIENCE AND NECESSITY (CCN) TO PROVIDE SEWER UTILITY SERVICE IN BEXAR AND GUADALUPE COUNTIES, TEXAS

To: 3GG Properties, LLC

8510 Greaves Ln. Schertz, Texas 78154

in Bexar and Guadalupe Counties.

The City of Schertz filed an application with the Public Utility Commission of Texas to amend/decertify a portion of its sewer Certificate of Convenience and Necessity No. 20271 and to obtain dual certification with a portion of San Antonio River Authority CCN No. 20852

The area of dual certification with San Antonio River Authority is approximately <u>3192</u> acres in Bexar County and is bounded on the north by Lower Seguin Rd.; on the east by FM 1518; on the south by IH-10 East; and on the west by TX-1604 Loop.

The area to be decertified by the City of Schertz is approximately <u>312</u> acres in Guadalupe County and is bounded on the north by IH-35; on the east by Nor-Tex Dr.; on the south by CR 380; and on the west by CR 377.

#### See enclosed map of proposed area.

The proposed amendment includes the following zip code: 78154.

A copy of the proposed service area map is available at:

<u>City of Schertz Public Works, 10 Commercial Place, Bldg. 2, Schertz, TX. 78154; Hours 8am – 5pm Monday – Friday; Phone: (210) 619-1800</u>

A request for a public hearing must be in writing. You must state (1) your name, mailing address, and daytime telephone number; (2) the applicant's name, application number or another recognizable reference to this application; (3) the statement, "I/we request a public hearing"; (4) a brief description of how you or the persons you represent, would be adversely affected by the granting of the application for a CCN; and (5) your proposed adjustment to the application or CCN which would satisfy your concerns and cause you to withdraw your request for a hearing.

Persons who wish to intervene or comment should write the:

Public Utility Commission of Texas Central Records 1701 N. Congress, P. O. Box 13326 Austin, TX 78711-3326

If you are a landowner with a tract of land at least 25 acres or more, that is partially or wholly located within the proposed area, you may request to exclude the tract from the proposed area (or "opt out") by providing written notice to the Commission within (30) days from the date that notice was provided by the applicant. All request to opt out of the requested service area must include a scaled, general location map and a metes and bounds description of the tract of land.

Persons who meet the requirements to opt out, and wish to request this option should file the required documents with the:

Public Utility Commission of Texas Central Records 1701 N. Congress, P. O. Box 13326 Austin, TX 78711-3326

A copy of the request to opt out of the proposed area must also be sent to the applicant. Staff may request additional information regarding your request.

NOTICE OF APPLICATION TO AMEND SEWER CERTIFICATE OF CONVENIENCE AND NECESSITY (CCN) TO PROVIDE SEWER UTILITY SERVICE IN BEXAR AND GUADALUPE COUNTIES, TEXAS

To: Glenn H. & Janet K. Barnett 10650 Boenig Dr. Schertz, Texas 78154 Date Notice Mailed: May 15, 2015

The City of Schertz filed an application with the Public Utility Commission of Texas to amend/decertify a portion of its sewer Certificate of Convenience and Necessity No. 20271 and to obtain dual certification with a portion of San Antonio River Authority CCN No. 20852 in Bexar and Guadalupe Counties.

The area of dual certification with San Antonio River Authority is approximately <u>3192</u> acres in Bexar County and is bounded on the north by Lower Seguin Rd.; on the east by FM 1518; on the south by IH-10 East; and on the west by TX-1604 Loop.

The area to be decertified by the City of Schertz is approximately <u>312</u> acres in Guadalupe County and is bounded on the north by IH-35; on the east by Nor-Tex Dr.; on the south by CR 380; and on the west by CR 377.

#### See enclosed map of proposed area.

The proposed amendment includes the following zip code: 78154.

A copy of the proposed service area map is available at:

<u>City of Schertz Public Works, 10 Commercial Place, Bldg. 2, Schertz, TX. 78154; Hours 8am – 5pm Monday – Friday; Phone: (210) 619-1800</u>

A request for a public hearing must be in writing. You must state (1) your name, mailing address, and daytime telephone number; (2) the applicant's name, application number or another recognizable reference to this application; (3) the statement, "I/we request a public hearing"; (4) a brief description of how you or the persons you represent, would be adversely affected by the granting of the application for a CCN; and (5) your proposed adjustment to the application or CCN which would satisfy your concerns and cause you to withdraw your request for a hearing.

Persons who wish to intervene or comment should write the:

Public Utility Commission of Texas Central Records 1701 N. Congress, P. O. Box 13326 Austin, TX 78711-3326

If you are a landowner with a tract of land at least 25 acres or more, that is partially or wholly located within the proposed area, you may request to exclude the tract from the proposed area (or "opt out") by providing written notice to the Commission within (30) days from the date that notice was provided by the applicant. All request to opt out of the requested service area must include a scaled, general location map and a metes and bounds description of the tract of land.

Persons who meet the requirements to opt out, and wish to request this option should file the required documents with the:

Public Utility Commission of Texas Central Records 1701 N. Congress, P. O. Box 13326 Austin, TX 78711-3326

A copy of the request to opt out of the proposed area must also be sent to the applicant. Staff may request additional information regarding your request.

NOTICE OF APPLICATION TO AMEND SEWER CERTIFICATE OF CONVENIENCE AND NECESSITY (CCN) TO PROVIDE SEWER UTILITY SERVICE IN BEXAR AND GUADALUPE COUNTIES, TEXAS

To: Boeck Farm Company, Ltd. 4703 Scenic Lake Dr. Schertz, Texas 78154 Date Notice Mailed: May 15, 2015

The City of Schertz filed an application with the Public Utility Commission of Texas to amend/decertify a portion of its sewer Certificate of Convenience and Necessity No. 20271 and to obtain dual certification with a portion of San Antonio River Authority CCN No. 20852 in Bexar and Guadalupe Counties.

The area of dual certification with San Antonio River Authority is approximately <u>3192</u> acres in Bexar County and is bounded on the north by Lower Seguin Rd.; on the east by FM 1518; on the south by IH-10 East; and on the west by TX-1604 Loop.

The area to be decertified by the City of Schertz is approximately 312 acres in Guadalupe County and is bounded on the north by IH-35; on the east by Nor-Tex Dr.; on the south by CR 380; and on the west by CR 377.

#### See enclosed map of proposed area.

The proposed amendment includes the following zip code: 78154.

A copy of the proposed service area map is available at:

<u>City of Schertz Public Works, 10 Commercial Place, Bldg. 2, Schertz, TX. 78154; Hours 8am – 5pm Monday – Friday; Phone: (210) 619-1800</u>

A request for a public hearing must be in writing. You must state (1) your name, mailing address, and daytime telephone number; (2) the applicant's name, application number or another recognizable reference to this application; (3) the statement, "I/we request a public hearing"; (4) a brief description of how you or the persons you represent, would be adversely affected by the granting of the application for a CCN; and (5) your proposed adjustment to the application or CCN which would satisfy your concerns and cause you to withdraw your request for a hearing.

Persons who wish to intervene or comment should write the:

Public Utility Commission of Texas Central Records 1701 N. Congress, P. O. Box 13326 Austin, TX 78711-3326

If you are a landowner with a tract of land at least 25 acres or more, that is partially or wholly located within the proposed area, you may request to exclude the tract from the proposed area (or "opt out") by providing written notice to the Commission within (30) days from the date that notice was provided by the applicant. All request to opt out of the requested service area must include a scaled, general location map and a metes and bounds description of the tract of land.

Persons who meet the requirements to opt out, and wish to request this option should file the required documents with the:

Public Utility Commission of Texas Central Records 1701 N. Congress, P. O. Box 13326 Austin, TX 78711-3326

A copy of the request to opt out of the proposed area must also be sent to the applicant. Staff may request additional information regarding your request.

NOTICE OF APPLICATION TO AMEND SEWER CERTIFICATE OF CONVENIENCE AND NECESSITY (CCN) TO PROVIDE SEWER UTILITY SERVICE IN BEXAR AND GUADALUPE COUNTIES, TEXAS

To: Betty Brice & Betty Rae Sewell

Date Notice Mailed: May 15, 2015

6580 Pfeil Road Schertz, Texas 78154

The City of Schertz filed an application with the Public Utility Commission of Texas to amend/decertify a portion of its sewer Certificate of Convenience and Necessity No. 20271 and to obtain dual certification with a portion of San Antonio River Authority CCN No. 20852 in Bexar and Guadalupe Counties.

The area of dual certification with San Antonio River Authority is approximately <u>3192</u> acres in Bexar County and is bounded on the north by Lower Seguin Rd.; on the east by FM 1518; on the south by IH-10 East; and on the west by TX-1604 Loop.

The area to be decertified by the City of Schertz is approximately <u>312</u> acres in Guadalupe County and is bounded on the north by IH-35; on the east by Nor-Tex Dr.; on the south by CR 380; and on the west by CR 377.

#### See enclosed map of proposed area.

The proposed amendment includes the following zip code: 78154.

A copy of the proposed service area map is available at:

<u>City of Schertz Public Works, 10 Commercial Place, Bldg. 2, Schertz, TX. 78154; Hours 8am – 5pm Monday – Friday; Phone: (210) 619-1800</u>

A request for a public hearing must be in writing. You must state (1) your name, mailing address, and daytime telephone number; (2) the applicant's name, application number or another recognizable reference to this application; (3) the statement, "I/we request a public hearing"; (4) a brief description of how you or the persons you represent, would be adversely affected by the granting of the application for a CCN; and (5) your proposed adjustment to the application or CCN which would satisfy your concerns and cause you to withdraw your request for a hearing.

Persons who wish to intervene or comment should write the:

Public Utility Commission of Texas Central Records 1701 N. Congress, P. O. Box 13326 Austin, TX 78711-3326

If you are a landowner with a tract of land at least 25 acres or more, that is partially or wholly located within the proposed area, you may request to exclude the tract from the proposed area (or "opt out") by providing written notice to the Commission within (30) days from the date that notice was provided by the applicant. All request to opt out of the requested service area must include a scaled, general location map and a metes and bounds description of the tract of land.

Persons who meet the requirements to opt out, and wish to request this option should file the required documents with the:

Public Utility Commission of Texas Central Records 1701 N. Congress, P. O. Box 13326 Austin, TX 78711-3326

A copy of the request to opt out of the proposed area must also be sent to the applicant. Staff may request additional information regarding your request.

NOTICE OF APPLICATION TO AMEND SEWER CERTIFICATE OF CONVENIENCE AND NECESSITY (CCN) TO PROVIDE SEWER UTILITY SERVICE IN BEXAR AND GUADALUPE COUNTIES, TEXAS

To: Brycap Farm Properties, LLC 3001 Pescadero Cv

Austin, Texas 78746-1991

Date Notice Mailed: May 15, 2015

The City of Schertz filed an application with the Public Utility Commission of Texas to amend/decertify a portion of its sewer Certificate of Convenience and Necessity No. 20271 and to obtain dual certification with a portion of San Antonio River Authority CCN No. 20852 in Bexar and Guadalupe Counties.

The area of dual certification with San Antonio River Authority is approximately <u>3192</u> acres in Bexar County and is bounded on the north by Lower Seguin Rd.; on the east by FM 1518; on the south by IH-10 East; and on the west by TX-1604 Loop.

The area to be decertified by the City of Schertz is approximately <u>312</u> acres in Guadalupe County and is bounded on the north by IH-35; on the east by Nor-Tex Dr.; on the south by CR 380; and on the west by CR 377.

## See enclosed map of proposed area.

The proposed amendment includes the following zip code: 78154.

A copy of the proposed service area map is available at:

<u>City of Schertz Public Works, 10 Commercial Place, Bldg. 2, Schertz, TX. 78154; Hours 8am – 5pm Monday – Friday; Phone: (210) 619-1800</u>

A request for a public hearing must be in writing. You must state (1) your name, mailing address, and daytime telephone number; (2) the applicant's name, application number or another recognizable reference to this application; (3) the statement, "I/we request a public hearing"; (4) a brief description of how you or the persons you represent, would be adversely affected by the granting of the application for a CCN; and (5) your proposed adjustment to the application or CCN which would satisfy your concerns and cause you to withdraw your request for a hearing.

Persons who wish to intervene or comment should write the:

Public Utility Commission of Texas Central Records 1701 N. Congress, P. O. Box 13326 Austin, TX 78711-3326

If you are a landowner with a tract of land at least 25 acres or more, that is partially or wholly located within the proposed area, you may request to exclude the tract from the proposed area (or "opt out") by providing written notice to the Commission within (30) days from the date that notice was provided by the applicant. All request to opt out of the requested service area must include a scaled, general location map and a metes and bounds description of the tract of land.

Persons who meet the requirements to opt out, and wish to request this option should file the required documents with the:

Public Utility Commission of Texas Central Records 1701 N. Congress, P. O. Box 13326 Austin, TX 78711-3326

A copy of the request to opt out of the proposed area must also be sent to the applicant. Staff may request additional information regarding your request.

NOTICE OF APPLICATION TO AMEND SEWER CERTIFICATE OF CONVENIENCE AND NECESSITY (CCN) TO PROVIDE SEWER UTILITY SERVICE IN BEXAR AND GUADALUPE COUNTIES, TEXAS

To: Ella Prinz Buchholtz
713 Meadowbrook Dr
Corpus Christi, Texas 78412-3020

Date Notice Mailed: May 15, 2015

The City of Schertz filed an application with the Public Utility Commission of Texas to amend/decertify a portion of its sewer Certificate of Convenience and Necessity No. 20271 and to obtain dual certification with a portion of San Antonio River Authority CCN No. 20852 in Bexar and Guadalupe Counties.

The area of dual certification with San Antonio River Authority is approximately <u>3192</u> acres in Bexar County and is bounded on the north by Lower Seguin Rd.; on the east by FM 1518; on the south by IH-10 East; and on the west by TX-1604 Loop.

The area to be decertified by the City of Schertz is approximately <u>312</u> acres in Guadalupe County and is bounded on the north by IH-35; on the east by Nor-Tex Dr.; on the south by CR 380; and on the west by CR 377.

#### See enclosed map of proposed area.

The proposed amendment includes the following zip code: 78154.

A copy of the proposed service area map is available at:

<u>City of Schertz Public Works, 10 Commercial Place, Bldg. 2, Schertz, TX. 78154; Hours 8am – 5pm Monday – Friday; Phone: (210) 619-1800</u>

A request for a public hearing must be in writing. You must state (1) your name, mailing address, and daytime telephone number; (2) the applicant's name, application number or another recognizable reference to this application; (3) the statement, "I/we request a public hearing"; (4) a brief description of how you or the persons you represent, would be adversely affected by the granting of the application for a CCN; and (5) your proposed adjustment to the application or CCN which would satisfy your concerns and cause you to withdraw your request for a hearing.

Persons who wish to intervene or comment should write the:

Public Utility Commission of Texas Central Records 1701 N. Congress, P. O. Box 13326 Austin, TX 78711-3326

If you are a landowner with a tract of land at least 25 acres or more, that is partially or wholly located within the proposed area, you may request to exclude the tract from the proposed area (or "opt out") by providing written notice to the Commission within (30) days from the date that notice was provided by the applicant. All request to opt out of the requested service area must include a scaled, general location map and a metes and bounds description of the tract of land.

Persons who meet the requirements to opt out, and wish to request this option should file the required documents with the:

Public Utility Commission of Texas Central Records 1701 N. Congress, P. O. Box 13326 Austin, TX 78711-3326

A copy of the request to opt out of the proposed area must also be sent to the applicant. Staff may request additional information regarding your request.

NOTICE OF APPLICATION TO AMEND SEWER CERTIFICATE OF CONVENIENCE AND NECESSITY (CCN) TO PROVIDE SEWER UTILITY SERVICE IN BEXAR AND GUADALUPE COUNTIES, TEXAS

To: Mary A. Buchholtz
713 Meadowbrook Dr
Corpus Christi, Texas 78412-3020

Date Notice Mailed: May 15, 2015

The City of Schertz filed an application with the Public Utility Commission of Texas to amend/decertify a portion of its sewer Certificate of Convenience and Necessity No. 20271 and to obtain dual certification with a portion of San Antonio River Authority CCN No. 20852 in Bexar and Guadalupe Counties.

The area of dual certification with San Antonio River Authority is approximately <u>3192</u> acres in Bexar County and is bounded on the north by Lower Seguin Rd.; on the east by FM 1518; on the south by IH-10 East; and on the west by TX-1604 Loop.

The area to be decertified by the City of Schertz is approximately <u>312</u> acres in Guadalupe County and is bounded on the north by IH-35; on the east by Nor-Tex Dr.; on the south by CR 380; and on the west by CR 377.

# See enclosed map of proposed area.

The proposed amendment includes the following zip code: 78154.

A copy of the proposed service area map is available at:

<u>City of Schertz Public Works, 10 Commercial Place, Bldg. 2, Schertz, TX. 78154; Hours 8am – 5pm Monday – Friday; Phone: (210) 619-1800</u>

A request for a public hearing must be in writing. You must state (1) your name, mailing address, and daytime telephone number; (2) the applicant's name, application number or another recognizable reference to this application; (3) the statement, "I/we request a public hearing"; (4) a brief description of how you or the persons you represent, would be adversely affected by the granting of the application for a CCN; and (5) your proposed adjustment to the application or CCN which would satisfy your concerns and cause you to withdraw your request for a hearing.

Persons who wish to intervene or comment should write the:

Public Utility Commission of Texas Central Records 1701 N. Congress, P. O. Box 13326 Austin, TX 78711-3326

If you are a landowner with a tract of land at least 25 acres or more, that is partially or wholly located within the proposed area, you may request to exclude the tract from the proposed area (or "opt out") by providing written notice to the Commission within (30) days from the date that notice was provided by the applicant. All request to opt out of the requested service area must include a scaled, general location map and a metes and bounds description of the tract of land.

Persons who meet the requirements to opt out, and wish to request this option should file the required documents with the:

Public Utility Commission of Texas Central Records 1701 N. Congress, P. O. Box 13326 Austin, TX 78711-3326

A copy of the request to opt out of the proposed area must also be sent to the applicant. Staff may request additional information regarding your request.

NOTICE OF APPLICATION TO AMEND SEWER CERTIFICATE OF CONVENIENCE AND NECESSITY (CCN) TO PROVIDE SEWER UTILITY SERVICE IN BEXAR AND GUADALUPE COUNTIES, TEXAS

To: Robert J. & Imelda Cantu 2512 Jane Addams Dr. Schertz, Texas 78154

Date Notice Mailed: May 15, 2015

The City of Schertz filed an application with the Public Utility Commission of Texas to amend/decertify a portion of its sewer Certificate of Convenience and Necessity No. 20271 and to obtain dual certification with a portion of San Antonio River Authority CCN No. 20852 in Bexar and Guadalupe Counties.

The area of dual certification with San Antonio River Authority is approximately <u>3192</u> acres in Bexar County and is bounded on the north by Lower Seguin Rd.; on the east by FM 1518; on the south by IH-10 East; and on the west by TX-1604 Loop.

The area to be decertified by the City of Schertz is approximately 312 acres in Guadalupe County and is bounded on the north by IH-35; on the east by Nor-Tex Dr.; on the south by CR 380; and on the west by CR 377.

## See enclosed map of proposed area.

The proposed amendment includes the following zip code: 78154.

A copy of the proposed service area map is available at:

<u>City of Schertz Public Works, 10 Commercial Place, Bldg. 2, Schertz, TX. 78154; Hours 8am – 5pm Monday – Friday; Phone: (210) 619-1800</u>

A request for a public hearing must be in writing. You must state (1) your name, mailing address, and daytime telephone number; (2) the applicant's name, application number or another recognizable reference to this application; (3) the statement, "I/we request a public hearing"; (4) a brief description of how you or the persons you represent, would be adversely affected by the granting of the application for a CCN; and (5) your proposed adjustment to the application or CCN which would satisfy your concerns and cause you to withdraw your request for a hearing.

Persons who wish to intervene or comment should write the:

Public Utility Commission of Texas Central Records 1701 N. Congress, P. O. Box 13326 Austin, TX 78711-3326

If you are a landowner with a tract of land at least 25 acres or more, that is partially or wholly located within the proposed area, you may request to exclude the tract from the proposed area (or "opt out") by providing written notice to the Commission within (30) days from the date that notice was provided by the applicant. All request to opt out of the requested service area must include a scaled, general location map and a metes and bounds description of the tract of land.

Persons who meet the requirements to opt out, and wish to request this option should file the required documents with the:

Public Utility Commission of Texas Central Records 1701 N. Congress, P. O. Box 13326 Austin, TX 78711-3326

A copy of the request to opt out of the proposed area must also be sent to the applicant. Staff may request additional information regarding your request.

Date Notice Mailed: May 15, 2015

## Notice to Neighboring Systems, Landowners and Cities

NOTICE OF APPLICATION TO AMEND SEWER CERTIFICATE OF CONVENIENCE AND NECESSITY (CCN) TO PROVIDE SEWER UTILITY SERVICE IN BEXAR AND GUADALUPE COUNTIES, TEXAS

To: Mathew T. Cosgrove

9330 Corporate Dr. Ste. 101

Selma, Texas 78154

The City of Schertz filed an application with the Public Utility Commission of Texas to amend/decertify a portion of its sewer Certificate of Convenience and Necessity No. 20271 and to obtain dual certification with a portion of San Antonio River Authority CCN No. 20852 in Bexar and Guadalupe Counties.

The area of dual certification with San Antonio River Authority is approximately <u>3192</u> acres in Bexar County and is bounded on the north by Lower Seguin Rd.; on the east by FM 1518; on the south by IH-10 East; and on the west by TX-1604 Loop.

The area to be decertified by the City of Schertz is approximately 312 acres in Guadalupe County and is bounded on the north by IH-35; on the east by Nor-Tex Dr.; on the south by CR 380; and on the west by CR 377.

#### See enclosed map of proposed area.

The proposed amendment includes the following zip code: 78154.

A copy of the proposed service area map is available at:

<u>City of Schertz Public Works, 10 Commercial Place, Bldg. 2, Schertz, TX. 78154; Hours 8am – 5pm Monday – Friday; Phone: (210) 619-1800</u>

A request for a public hearing must be in writing. You must state (1) your name, mailing address, and daytime telephone number; (2) the applicant's name, application number or another recognizable reference to this application; (3) the statement, "I/we request a public hearing"; (4) a brief description of how you or the persons you represent, would be adversely affected by the granting of the application for a CCN; and (5) your proposed adjustment to the application or CCN which would satisfy your concerns and cause you to withdraw your request for a hearing.

Persons who wish to intervene or comment should write the:

Public Utility Commission of Texas Central Records 1701 N. Congress, P. O. Box 13326 Austin, TX 78711-3326

If you are a landowner with a tract of land at least 25 acres or more, that is partially or wholly located within the proposed area, you may request to exclude the tract from the proposed area (or "opt out") by providing written notice to the Commission within (30) days from the date that notice was provided by the applicant. All request to opt out of the requested service area must include a scaled, general location map and a metes and bounds description of the tract of land.

Persons who meet the requirements to opt out, and wish to request this option should file the required documents with the:

Public Utility Commission of Texas Central Records 1701 N. Congress, P. O. Box 13326 Austin, TX 78711-3326

A copy of the request to opt out of the proposed area must also be sent to the applicant. Staff may request additional information regarding your request.

NOTICE OF APPLICATION TO AMEND SEWER CERTIFICATE OF CONVENIENCE AND NECESSITY (CCN) TO PROVIDE SEWER UTILITY SERVICE IN BEXAR AND GUADALUPE COUNTIES, TEXAS

To: Larry L. & Viola S. Dittfurth, Rev. Tr. 11965 Ware Seguin Rd. Schertz, Texas 78154

Date Notice Mailed: May 15, 2015

The City of Schertz filed an application with the Public Utility Commission of Texas to amend/decertify a portion of its sewer Certificate of Convenience and Necessity No. 20271 and to obtain dual certification with a portion of San Antonio River Authority CCN No. 20852 in Bexar and Guadalupe Counties.

The area of dual certification with San Antonio River Authority is approximately <u>3192</u> acres in Bexar County and is bounded on the north by Lower Seguin Rd.; on the east by FM 1518; on the south by IH-10 East; and on the west by TX-1604 Loop.

The area to be decertified by the City of Schertz is approximately 312 acres in Guadalupe County and is bounded on the north by IH-35; on the east by Nor-Tex Dr.; on the south by CR 380; and on the west by CR 377.

## See enclosed map of proposed area.

The proposed amendment includes the following zip code: 78154.

A copy of the proposed service area map is available at:

<u>City of Schertz Public Works, 10 Commercial Place, Bldg. 2, Schertz, TX. 78154; Hours 8am – 5pm Monday – Friday; Phone: (210) 619-1800</u>

A request for a public hearing must be in writing. You must state (1) your name, mailing address, and daytime telephone number; (2) the applicant's name, application number or another recognizable reference to this application; (3) the statement, "I/we request a public hearing"; (4) a brief description of how you or the persons you represent, would be adversely affected by the granting of the application for a CCN; and (5) your proposed adjustment to the application or CCN which would satisfy your concerns and cause you to withdraw your request for a hearing.

Persons who wish to intervene or comment should write the:

Public Utility Commission of Texas Central Records 1701 N. Congress, P. O. Box 13326 Austin, TX 78711-3326

If you are a landowner with a tract of land at least 25 acres or more, that is partially or wholly located within the proposed area, you may request to exclude the tract from the proposed area (or "opt out") by providing written notice to the Commission within (30) days from the date that notice was provided by the applicant. All request to opt out of the requested service area must include a scaled, general location map and a metes and bounds description of the tract of land.

Persons who meet the requirements to opt out, and wish to request this option should file the required documents with the:

Public Utility Commission of Texas Central Records 1701 N. Congress, P. O. Box 13326 Austin, TX 78711-3326

A copy of the request to opt out of the proposed area must also be sent to the applicant. Staff may request additional information regarding your request.

NOTICE OF APPLICATION TO AMEND SEWER CERTIFICATE OF CONVENIENCE AND NECESSITY (CCN) TO PROVIDE SEWER UTILITY SERVICE IN BEXAR AND GUADALUPE COUNTIES, TEXAS

To: Flotex Developers, LLC 4140 FM 1516 N. Converse, Texas 78109

Date Notice Mailed: May 15, 2015

The City of Schertz filed an application with the Public Utility Commission of Texas to amend/decertify a portion of its sewer Certificate of Convenience and Necessity No. 20271 and to obtain dual certification with a portion of San Antonio River Authority CCN No. 20852 in Bexar and Guadalupe Counties.

The area of dual certification with San Antonio River Authority is approximately <u>3192</u> acres in Bexar County and is bounded on the north by Lower Seguin Rd.; on the east by FM 1518; on the south by IH-10 East; and on the west by TX-1604 Loop.

The area to be decertified by the City of Schertz is approximately 312 acres in Guadalupe County and is bounded on the north by IH-35; on the east by Nor-Tex Dr.; on the south by CR 380; and on the west by CR 377.

#### See enclosed map of proposed area.

The proposed amendment includes the following zip code: 78154.

A copy of the proposed service area map is available at: <u>City of Schertz Public Works, 10 Commercial Place, Bldg. 2, Schertz, TX. 78154; Hours 8am – 5pm Monday – Friday; Phone: (210) 619-1800</u>

A request for a public hearing must be in writing. You must state (1) your name, mailing address, and daytime telephone number; (2) the applicant's name, application number or another recognizable reference to this application; (3) the statement, "I/we request a public hearing"; (4) a brief description of how you or the persons you represent, would be adversely affected by the granting of the application for a CCN; and (5) your proposed adjustment to the application or CCN which would satisfy your concerns and cause you to withdraw your request for a hearing.

Persons who wish to intervene or comment should write the:

Public Utility Commission of Texas Central Records 1701 N. Congress, P. O. Box 13326 Austin, TX 78711-3326

If you are a landowner with a tract of land at least 25 acres or more, that is partially or wholly located within the proposed area, you may request to exclude the tract from the proposed area (or "opt out") by providing written notice to the Commission within (30) days from the date that notice was provided by the applicant. All request to opt out of the requested service area must include a scaled, general location map and a metes and bounds description of the tract of land.

Persons who meet the requirements to opt out, and wish to request this option should file the required documents with the:

Public Utility Commission of Texas Central Records 1701 N. Congress, P. O. Box 13326 Austin, TX 78711-3326

A copy of the request to opt out of the proposed area must also be sent to the applicant. Staff may request additional information regarding your request.

NOTICE OF APPLICATION TO AMEND SEWER CERTIFICATE OF CONVENIENCE AND NECESSITY (CCN) TO PROVIDE SEWER UTILITY SERVICE IN BEXAR AND GUADALUPE COUNTIES, TEXAS

To: Thomas J. Hammond, Rev. Tr. 36400 Woodward Ave. Ste. 222 Bloomfield, MI 48304-0913

Date Notice Mailed: May 15, 2015

The City of Schertz filed an application with the Public Utility Commission of Texas to amend/decertify a portion of its sewer Certificate of Convenience and Necessity No. 20271 and to obtain dual certification with a portion of San Antonio River Authority CCN No. 20852 in Bexar and Guadalupe Counties.

The area of dual certification with San Antonio River Authority is approximately <u>3192</u> acres in Bexar County and is bounded on the north by Lower Seguin Rd.; on the east by FM 1518; on the south by IH-10 East; and on the west by TX-1604 Loop.

The area to be decertified by the City of Schertz is approximately 312 acres in Guadalupe County and is bounded on the north by IH-35; on the east by Nor-Tex Dr.; on the south by CR 380; and on the west by CR 377.

#### See enclosed map of proposed area.

The proposed amendment includes the following zip code: 78154.

A copy of the proposed service area map is available at:

<u>City of Schertz Public Works, 10 Commercial Place, Bldg. 2, Schertz, TX. 78154; Hours 8am – 5pm Monday – Friday; Phone: (210) 619-1800</u>

A request for a public hearing must be in writing. You must state (1) your name, mailing address, and daytime telephone number; (2) the applicant's name, application number or another recognizable reference to this application; (3) the statement, "I/we request a public hearing"; (4) a brief description of how you or the persons you represent, would be adversely affected by the granting of the application for a CCN; and (5) your proposed adjustment to the application or CCN which would satisfy your concerns and cause you to withdraw your request for a hearing.

Persons who wish to intervene or comment should write the:

Public Utility Commission of Texas Central Records 1701 N. Congress, P. O. Box 13326 Austin, TX 78711-3326

If you are a landowner with a tract of land at least 25 acres or more, that is partially or wholly located within the proposed area, you may request to exclude the tract from the proposed area (or "opt out") by providing written notice to the Commission within (30) days from the date that notice was provided by the applicant. All request to opt out of the requested service area must include a scaled, general location map and a metes and bounds description of the tract of land.

Persons who meet the requirements to opt out, and wish to request this option should file the required documents with the:

Public Utility Commission of Texas Central Records 1701 N. Congress, P. O. Box 13326 Austin, TX 78711-3326

A copy of the request to opt out of the proposed area must also be sent to the applicant. Staff may request additional information regarding your request.

NOTICE OF APPLICATION TO AMEND SEWER CERTIFICATE OF CONVENIENCE AND NECESSITY (CCN) TO PROVIDE SEWER UTILITY SERVICE IN BEXAR AND GUADALUPE COUNTIES, TEXAS

To: Don H. & Vernell S. Handley 10980 Ware Seguin Rd. Schertz, Texas 78154 Date Notice Mailed: May 15, 2015

The City of Schertz filed an application with the Public Utility Commission of Texas to amend/decertify a portion of its sewer Certificate of Convenience and Necessity No. 20271 and to obtain dual certification with a portion of San Antonio River Authority CCN No. 20852 in Bexar and Guadalupe Counties.

The area of dual certification with San Antonio River Authority is approximately 3192 acres in Bexar County and is bounded on the north by Lower Seguin Rd.; on the east by FM 1518; on the south by IH-10 East; and on the west by TX-1604 Loop.

The area to be decertified by the City of Schertz is approximately 312 acres in Guadalupe County and is bounded on the north by IH-35; on the east by Nor-Tex Dr.; on the south by CR 380; and on the west by CR 377.

#### See enclosed map of proposed area.

The proposed amendment includes the following zip code: 78154.

A copy of the proposed service area map is available at:

<u>City of Schertz Public Works, 10 Commercial Place, Bldg. 2, Schertz, TX. 78154; Hours 8am – 5pm Monday – Friday; Phone: (210) 619-1800</u>

A request for a public hearing must be in writing. You must state (1) your name, mailing address, and daytime telephone number; (2) the applicant's name, application number or another recognizable reference to this application; (3) the statement, "I/we request a public hearing"; (4) a brief description of how you or the persons you represent, would be adversely affected by the granting of the application for a CCN; and (5) your proposed adjustment to the application or CCN which would satisfy your concerns and cause you to withdraw your request for a hearing.

Persons who wish to intervene or comment should write the:

Public Utility Commission of Texas Central Records 1701 N. Congress, P. O. Box 13326 Austin, TX 78711-3326

If you are a landowner with a tract of land at least 25 acres or more, that is partially or wholly located within the proposed area, you may request to exclude the tract from the proposed area (or "opt out") by providing written notice to the Commission within (30) days from the date that notice was provided by the applicant. All request to opt out of the requested service area must include a scaled, general location map and a metes and bounds description of the tract of land.

Persons who meet the requirements to opt out, and wish to request this option should file the required documents with the:

Public Utility Commission of Texas Central Records 1701 N. Congress, P. O. Box 13326 Austin, TX 78711-3326

A copy of the request to opt out of the proposed area must also be sent to the applicant. Staff may request additional information regarding your request.

NOTICE OF APPLICATION TO AMEND SEWER CERTIFICATE OF CONVENIENCE AND NECESSITY (CCN) TO PROVIDE SEWER UTILITY SERVICE IN BEXAR AND GUADALUPE COUNTIES, TEXAS

To: Leanin Dipper Investments, Ltd. et al

PO Box 120217

San Antonio, Texas 78212-9417

Date Notice Mailed: May 15, 2015

The City of Schertz filed an application with the Public Utility Commission of Texas to amend/decertify a portion of its sewer Certificate of Convenience and Necessity No. 20271 and to obtain dual certification with a portion of San Antonio River Authority CCN No. 20852 in Bexar and Guadalupe Counties.

The area of dual certification with San Antonio River Authority is approximately <u>3192</u> acres in Bexar County and is bounded on the north by Lower Seguin Rd.; on the east by FM 1518; on the south by IH-10 East; and on the west by TX-1604 Loop.

The area to be decertified by the City of Schertz is approximately <u>312</u> acres in Guadalupe County and is bounded on the north by IH-35; on the east by Nor-Tex Dr.; on the south by CR 380; and on the west by CR 377.

#### See enclosed map of proposed area.

The proposed amendment includes the following zip code: 78154.

A copy of the proposed service area map is available at: <u>City of Schertz Public Works, 10 Commercial Place, Bldg. 2, Schertz, TX. 78154; Hours 8am – 5pm Monday – Friday; Phone: (210) 619-1800</u>

A request for a public hearing must be in writing. You must state (1) your name, mailing address, and daytime telephone number; (2) the applicant's name, application number or another recognizable reference to this application; (3) the statement, "I/we request a public hearing"; (4) a brief description of how you or the persons you represent, would be adversely affected by the granting of the application for a CCN; and (5) your proposed adjustment to the application or CCN which would satisfy your concerns and cause you to withdraw your request for a hearing.

Persons who wish to intervene or comment should write the:

Public Utility Commission of Texas Central Records 1701 N. Congress, P. O. Box 13326 Austin, TX 78711-3326

If you are a landowner with a tract of land at least 25 acres or more, that is partially or wholly located within the proposed area, you may request to exclude the tract from the proposed area (or "opt out") by providing written notice to the Commission within (30) days from the date that notice was provided by the applicant. All request to opt out of the requested service area must include a scaled, general location map and a metes and bounds description of the tract of land.

Persons who meet the requirements to opt out, and wish to request this option should file the required documents with the:

Public Utility Commission of Texas Central Records 1701 N. Congress, P. O. Box 13326 Austin, TX 78711-3326

A copy of the request to opt out of the proposed area must also be sent to the applicant. Staff may request additional information regarding your request.

NOTICE OF APPLICATION TO AMEND SEWER CERTIFICATE OF CONVENIENCE AND NECESSITY (CCN) TO PROVIDE SEWER UTILITY SERVICE IN BEXAR AND GUADALUPE COUNTIES, TEXAS

To: Eric L. & Margaret R. Moore 11278 Lower Seguin Road Schertz, Texas 78154 Date Notice Mailed: May 15, 2015

The City of Schertz filed an application with the Public Utility Commission of Texas to amend/decertify a portion of its sewer Certificate of Convenience and Necessity No. 20271 and to obtain dual certification with a portion of San Antonio River Authority CCN No. 20852 in Bexar and Guadalupe Counties.

The area of dual certification with San Antonio River Authority is approximately <u>3192</u> acres in Bexar County and is bounded on the north by Lower Seguin Rd.; on the east by FM 1518; on the south by IH-10 East; and on the west by TX-1604 Loop.

The area to be decertified by the City of Schertz is approximately <u>312</u> acres in Guadalupe County and is bounded on the north by IH-35; on the east by Nor-Tex Dr.; on the south by CR 380; and on the west by CR 377.

## See enclosed map of proposed area.

The proposed amendment includes the following zip code: 78154.

A copy of the proposed service area map is available at:

<u>City of Schertz Public Works, 10 Commercial Place, Bldg. 2, Schertz, TX. 78154; Hours 8am – 5pm Monday – Friday; Phone: (210) 619-1800</u>

A request for a public hearing must be in writing. You must state (1) your name, mailing address, and daytime telephone number; (2) the applicant's name, application number or another recognizable reference to this application; (3) the statement, "I/we request a public hearing"; (4) a brief description of how you or the persons you represent, would be adversely affected by the granting of the application for a CCN; and (5) your proposed adjustment to the application or CCN which would satisfy your concerns and cause you to withdraw your request for a hearing.

Persons who wish to intervene or comment should write the:

Public Utility Commission of Texas Central Records 1701 N. Congress, P. O. Box 13326 Austin, TX 78711-3326

If you are a landowner with a tract of land at least 25 acres or more, that is partially or wholly located within the proposed area, you may request to exclude the tract from the proposed area (or "opt out") by providing written notice to the Commission within (30) days from the date that notice was provided by the applicant. All request to opt out of the requested service area must include a scaled, general location map and a metes and bounds description of the tract of land.

Persons who meet the requirements to opt out, and wish to request this option should file the required documents with the:

Public Utility Commission of Texas Central Records 1701 N. Congress, P. O. Box 13326 Austin, TX 78711-3326

A copy of the request to opt out of the proposed area must also be sent to the applicant. Staff may request additional information regarding your request.

NOTICE OF APPLICATION TO AMEND SEWER CERTIFICATE OF CONVENIENCE AND NECESSITY (CCN) TO PROVIDE SEWER UTILITY SERVICE IN BEXAR AND GUADALUPE COUNTIES, TEXAS

To: Alan G. & Barbara K. Muzny 11403 Interstate 10 E Schertz, Texas 78154 Date Notice Mailed: May 15, 2015

The City of Schertz filed an application with the Public Utility Commission of Texas to amend/decertify a portion of its sewer Certificate of Convenience and Necessity No. 20271 and to obtain dual certification with a portion of San Antonio River Authority CCN No. 20852 in Bexar and Guadalupe Counties.

The area of dual certification with San Antonio River Authority is approximately <u>3192</u> acres in Bexar County and is bounded on the north by Lower Seguin Rd.; on the east by FM 1518; on the south by IH-10 East; and on the west by TX-1604 Loop.

The area to be decertified by the City of Schertz is approximately <u>312</u> acres in Guadalupe County and is bounded on the north by IH-35; on the east by Nor-Tex Dr.; on the south by CR 380; and on the west by CR 377.

### See enclosed map of proposed area.

The proposed amendment includes the following zip code: 78154.

A copy of the proposed service area map is available at:

<u>City of Schertz Public Works, 10 Commercial Place, Bldg. 2, Schertz, TX. 78154; Hours 8am – 5pm Monday – Friday; Phone: (210) 619-1800</u>

A request for a public hearing must be in writing. You must state (1) your name, mailing address, and daytime telephone number; (2) the applicant's name, application number or another recognizable reference to this application; (3) the statement, "I/we request a public hearing"; (4) a brief description of how you or the persons you represent, would be adversely affected by the granting of the application for a CCN; and (5) your proposed adjustment to the application or CCN which would satisfy your concerns and cause you to withdraw your request for a hearing.

Persons who wish to intervene or comment should write the:

Public Utility Commission of Texas Central Records 1701 N. Congress, P. O. Box 13326 Austin, TX 78711-3326

If you are a landowner with a tract of land at least 25 acres or more, that is partially or wholly located within the proposed area, you may request to exclude the tract from the proposed area (or "opt out") by providing written notice to the Commission within (30) days from the date that notice was provided by the applicant. All request to opt out of the requested service area must include a scaled, general location map and a metes and bounds description of the tract of land.

Persons who meet the requirements to opt out, and wish to request this option should file the required documents with the:

Public Utility Commission of Texas Central Records 1701 N. Congress, P. O. Box 13326 Austin, TX 78711-3326

A copy of the request to opt out of the proposed area must also be sent to the applicant. Staff may request additional information regarding your request.

NOTICE OF APPLICATION TO AMEND SEWER CERTIFICATE OF CONVENIENCE AND NECESSITY (CCN) TO PROVIDE SEWER UTILITY SERVICE IN BEXAR AND GUADALUPE COUNTIES, TEXAS

To: Schertz 1518, Ltd.

Date Notice Mailed: May 15, 2015

314 E. Commerce St. Ste. 600 San Antonio, Texas 78205-2957

The City of Schertz filed an application with the Public Utility Commission of Texas to amend/decertify a portion of its sewer Certificate of Convenience and Necessity No. 20271 and to obtain dual certification with a portion of San Antonio River Authority CCN No. 20852 in Bexar and Guadalupe Counties.

The area of dual certification with San Antonio River Authority is approximately <u>3192</u> acres in Bexar County and is bounded on the north by Lower Seguin Rd.; on the east by FM 1518; on the south by IH-10 East; and on the west by TX-1604 Loop.

The area to be decertified by the City of Schertz is approximately <u>312</u> acres in Guadalupe County and is bounded on the north by IH-35; on the east by Nor-Tex Dr.; on the south by CR 380; and on the west by CR 377.

#### See enclosed map of proposed area.

The proposed amendment includes the following zip code: 78154.

A copy of the proposed service area map is available at:

<u>City of Schertz Public Works, 10 Commercial Place, Bldg. 2, Schertz, TX. 78154; Hours 8am – 5pm Monday – Friday; Phone: (210) 619-1800</u>

A request for a public hearing must be in writing. You must state (1) your name, mailing address, and daytime telephone number; (2) the applicant's name, application number or another recognizable reference to this application; (3) the statement, "I/we request a public hearing"; (4) a brief description of how you or the persons you represent, would be adversely affected by the granting of the application for a CCN; and (5) your proposed adjustment to the application or CCN which would satisfy your concerns and cause you to withdraw your request for a hearing.

Persons who wish to intervene or comment should write the:

Public Utility Commission of Texas Central Records 1701 N. Congress, P. O. Box 13326 Austin, TX 78711-3326

If you are a landowner with a tract of land at least 25 acres or more, that is partially or wholly located within the proposed area, you may request to exclude the tract from the proposed area (or "opt out") by providing written notice to the Commission within (30) days from the date that notice was provided by the applicant. All request to opt out of the requested service area must include a scaled, general location map and a metes and bounds description of the tract of land.

Persons who meet the requirements to opt out, and wish to request this option should file the required documents with the:

Public Utility Commission of Texas Central Records 1701 N. Congress, P. O. Box 13326 Austin, TX 78711-3326

A copy of the request to opt out of the proposed area must also be sent to the applicant. Staff may request additional information regarding your request.

NOTICE OF APPLICATION TO AMEND SEWER CERTIFICATE OF CONVENIENCE AND NECESSITY (CCN) TO PROVIDE SEWER UTILITY SERVICE IN BEXAR AND GUADALUPE COUNTIES, TEXAS

To: Ruby & Strub, Loretta & Rutter, Peggy Wildman 6265 Pfeil Road Schertz, Texas 78154 Date Notice Mailed: May 15, 2015

The City of Schertz filed an application with the Public Utility Commission of Texas to amend/decertify a portion of its sewer Certificate of Convenience and Necessity No. 20271 and to obtain dual certification with a portion of San Antonio River Authority CCN No. 20852 in Bexar and Guadalupe Counties.

The area of dual certification with San Antonio River Authority is approximately <u>3192</u> acres in Bexar County and is bounded on the north by Lower Seguin Rd.; on the east by FM 1518; on the south by IH-10 East; and on the west by TX-1604 Loop.

The area to be decertified by the City of Schertz is approximately <u>312</u> acres in Guadalupe County and is bounded on the north by IH-35; on the east by Nor-Tex Dr.; on the south by CR 380; and on the west by CR 377.

#### See enclosed map of proposed area.

The proposed amendment includes the following zip code: 78154.

A copy of the proposed service area map is available at:

<u>City of Schertz Public Works, 10 Commercial Place, Bldg. 2, Schertz, TX. 78154; Hours 8am – 5pm Monday – Friday; Phone: (210) 619-1800</u>

A request for a public hearing must be in writing. You must state (1) your name, mailing address, and daytime telephone number; (2) the applicant's name, application number or another recognizable reference to this application; (3) the statement, "I/we request a public hearing"; (4) a brief description of how you or the persons you represent, would be adversely affected by the granting of the application for a CCN; and (5) your proposed adjustment to the application or CCN which would satisfy your concerns and cause you to withdraw your request for a hearing.

Persons who wish to intervene or comment should write the:

Public Utility Commission of Texas Central Records 1701 N. Congress, P. O. Box 13326 Austin, TX 78711-3326

If you are a landowner with a tract of land at least 25 acres or more, that is partially or wholly located within the proposed area, you may request to exclude the tract from the proposed area (or "opt out") by providing written notice to the Commission within (30) days from the date that notice was provided by the applicant. All request to opt out of the requested service area must include a scaled, general location map and a metes and bounds description of the tract of land.

Persons who meet the requirements to opt out, and wish to request this option should file the required documents with the:

Public Utility Commission of Texas Central Records 1701 N. Congress, P. O. Box 13326 Austin, TX 78711-3326

A copy of the request to opt out of the proposed area must also be sent to the applicant. Staff may request additional information regarding your request.

NOTICE OF APPLICATION TO AMEND SEWER CERTIFICATE OF CONVENIENCE AND NECESSITY (CCN) TO PROVIDE SEWER UTILITY SERVICE IN BEXAR AND GUADALUPE COUNTIES, TEXAS

To: Paul B. Wildman, et al 8255 FM 1346 San Antonio, Texas 78263 Date Notice Mailed: May 15, 2015

The City of Schertz filed an application with the Public Utility Commission of Texas to amend/decertify a portion of its sewer Certificate of Convenience and Necessity No. 20271 and to obtain dual certification with a portion of San Antonio River Authority CCN No. 20852 in Bexar and Guadalupe Counties.

The area of dual certification with San Antonio River Authority is approximately <u>3192</u> acres in Bexar County and is bounded on the north by Lower Seguin Rd.; on the east by FM 1518; on the south by IH-10 East; and on the west by TX-1604 Loop.

The area to be decertified by the City of Schertz is approximately <u>312</u> acres in Guadalupe County and is bounded on the north by IH-35; on the east by Nor-Tex Dr.; on the south by CR 380; and on the west by CR 377.

### See enclosed map of proposed area.

The proposed amendment includes the following zip code: 78154.

A copy of the proposed service area map is available at:

<u>City of Schertz Public Works, 10 Commercial Place, Bldg. 2, Schertz, TX. 78154; Hours 8am – 5pm Monday – Friday; Phone: (210) 619-1800</u>

A request for a public hearing must be in writing. You must state (1) your name, mailing address, and daytime telephone number; (2) the applicant's name, application number or another recognizable reference to this application; (3) the statement, "I/we request a public hearing"; (4) a brief description of how you or the persons you represent, would be adversely affected by the granting of the application for a CCN; and (5) your proposed adjustment to the application or CCN which would satisfy your concerns and cause you to withdraw your request for a hearing.

Persons who wish to intervene or comment should write the:

Public Utility Commission of Texas Central Records 1701 N. Congress, P. O. Box 13326 Austin, TX 78711-3326

If you are a landowner with a tract of land at least 25 acres or more, that is partially or wholly located within the proposed area, you may request to exclude the tract from the proposed area (or "opt out") by providing written notice to the Commission within (30) days from the date that notice was provided by the applicant. All request to opt out of the requested service area must include a scaled, general location map and a metes and bounds description of the tract of land.

Persons who meet the requirements to opt out, and wish to request this option should file the required documents with the:

Public Utility Commission of Texas Central Records 1701 N. Congress, P. O. Box 13326 Austin, TX 78711-3326

A copy of the request to opt out of the proposed area must also be sent to the applicant. Staff may request additional information regarding your request.

NOTICE OF APPLICATION TO AMEND SEWER CERTIFICATE OF CONVENIENCE AND NECESSITY (CCN) TO PROVIDE SEWER UTILITY SERVICE IN BEXAR AND GUADALUPE COUNTIES, TEXAS

To: Arthur J. Schuchert, et. al Attn. Evelyn Schuchert 855 E. Basse Road Apt. 248 San Antonio, Texas 78209-1874 Date Notice Mailed: May 15, 2015

The City of Schertz filed an application with the Public Utility Commission of Texas to amend/decertify a portion of its sewer Certificate of Convenience and Necessity No. 20271 and to obtain dual certification with a portion of San Antonio River Authority CCN No. 20852 in Bexar and Guadalupe Counties.

The area of dual certification with San Antonio River Authority is approximately <u>3192</u> acres in Bexar County and is bounded on the north by Lower Seguin Rd.; on the east by FM 1518; on the south by IH-10 East; and on the west by TX-1604 Loop.

The area to be decertified by the City of Schertz is approximately <u>312</u> acres in Guadalupe County and is bounded on the north by IH-35; on the east by Nor-Tex Dr.; on the south by CR 380; and on the west by CR 377.

#### See enclosed map of proposed area.

The proposed amendment includes the following zip code: 78154.

A copy of the proposed service area map is available at:

<u>City of Schertz Public Works, 10 Commercial Place, Bldg. 2, Schertz, TX. 78154; Hours 8am – 5pm Monday – Friday; Phone: (210) 619-1800</u>

A request for a public hearing must be in writing. You must state (1) your name, mailing address, and daytime telephone number; (2) the applicant's name, application number or another recognizable reference to this application; (3) the statement, "I/we request a public hearing"; (4) a brief description of how you or the persons you represent, would be adversely affected by the granting of the application for a CCN; and (5) your proposed adjustment to the application or CCN which would satisfy your concerns and cause you to withdraw your request for a hearing.

Persons who wish to intervene or comment should write the:

Public Utility Commission of Texas Central Records 1701 N. Congress, P. O. Box 13326 Austin, TX 78711-3326

within thirty (30) days from the date of this publication or notice. A public hearing will be held only if a legally sufficient hearing request is received or if the Commission on its own motion requests a hearing. Only those individuals who submit a written hearing request or a

written request to be notified if a hearing is set will receive notice if a hearing is scheduled.

If a public hearing is requested, the Commission will not issue the CCN and will forward the application to the State Office of Administrative Hearings (SOAH) for a hearing. If no settlement is reached and an evidentiary hearing is held, the SOAH will submit a recommendation to the Commission for final decision. If an evidentiary hearing is held, it will be a legal proceeding similar to a civil trial in state district court.

If you are a landowner with a tract of land at least 25 acres or more, that is partially or wholly located within the proposed area, you may request to exclude the tract from the proposed area (or "opt out") by providing written notice to the Commission within (30) days from the date that notice was provided by the applicant. All request to opt out of the requested service area must include a scaled, general location map and a metes and bounds description of the tract of land.

Persons who meet the requirements to opt out, and wish to request this option should file the required documents with the:

Public Utility Commission of Texas Central Records 1701 N. Congress, P. O. Box 13326 Austin, TX 78711-3326

A copy of the request to opt out of the proposed area must also be sent to the applicant. Staff may request additional information regarding your request.

NOTICE OF APPLICATION TO AMEND SEWER CERTIFICATE OF CONVENIENCE AND NECESSITY (CCN) TO PROVIDE SEWER UTILITY SERVICE IN BEXAR AND GUADALUPE COUNTIES, TEXAS

To: Leroy & Martha Schwab, Rev. Tr. 11025 Ware Seguin Road Schertz, Texas 78154 Date Notice Mailed: May 15, 2015

The City of Schertz filed an application with the Public Utility Commission of Texas to amend/decertify a portion of its sewer Certificate of Convenience and Necessity No. 20271 and to obtain dual certification with a portion of San Antonio River Authority CCN No. 20852 in Bexar and Guadalupe Counties.

The area of dual certification with San Antonio River Authority is approximately 3192 acres in Bexar County and is bounded on the north by Lower Seguin Rd.; on the east by FM 1518; on the south by IH-10 East; and on the west by TX-1604 Loop.

The area to be decertified by the City of Schertz is approximately <u>312</u> acres in Guadalupe County and is bounded on the north by IH-35; on the east by Nor-Tex Dr.; on the south by CR 380; and on the west by CR 377.

#### See enclosed map of proposed area.

The proposed amendment includes the following zip code: 78154.

A copy of the proposed service area map is available at:

<u>City of Schertz Public Works, 10 Commercial Place, Bldg. 2, Schertz, TX. 78154; Hours 8am – 5pm Monday – Friday; Phone: (210) 619-1800</u>

A request for a public hearing must be in writing. You must state (1) your name, mailing address, and daytime telephone number; (2) the applicant's name, application number or another recognizable reference to this application; (3) the statement, "I/we request a public hearing"; (4) a brief description of how you or the persons you represent, would be adversely affected by the granting of the application for a CCN; and (5) your proposed adjustment to the application or CCN which would satisfy your concerns and cause you to withdraw your request for a hearing.

Persons who wish to intervene or comment should write the:

Public Utility Commission of Texas Central Records 1701 N. Congress, P. O. Box 13326 Austin, TX 78711-3326

If you are a landowner with a tract of land at least 25 acres or more, that is partially or wholly located within the proposed area, you may request to exclude the tract from the proposed area (or "opt out") by providing written notice to the Commission within (30) days from the date that notice was provided by the applicant. All request to opt out of the requested service area must include a scaled, general location map and a metes and bounds description of the tract of land.

Persons who meet the requirements to opt out, and wish to request this option should file the required documents with the:

Public Utility Commission of Texas Central Records 1701 N. Congress, P. O. Box 13326 Austin, TX 78711-3326

A copy of the request to opt out of the proposed area must also be sent to the applicant. Staff may request additional information regarding your request.

NOTICE OF APPLICATION TO AMEND SEWER CERTIFICATE OF CONVENIENCE AND NECESSITY (CCN) TO PROVIDE SEWER UTILITY SERVICE IN BEXAR AND GUADALUPE COUNTIES, TEXAS

To: Carlene E. H. Seiler, et al 8889 County Road 401 Floresville, Texas 78114 Date Notice Mailed: May 15, 2015

The City of Schertz filed an application with the Public Utility Commission of Texas to amend/decertify a portion of its sewer Certificate of Convenience and Necessity No. 20271 and to obtain dual certification with a portion of San Antonio River Authority CCN No. 20852 in Bexar and Guadalupe Counties.

The area of dual certification with San Antonio River Authority is approximately <u>3192</u> acres in Bexar County and is bounded on the north by Lower Seguin Rd.; on the east by FM 1518; on the south by IH-10 East; and on the west by TX-1604 Loop.

The area to be decertified by the City of Schertz is approximately <u>312</u> acres in Guadalupe County and is bounded on the north by IH-35; on the east by Nor-Tex Dr.; on the south by CR 380; and on the west by CR 377.

#### See enclosed map of proposed area.

The proposed amendment includes the following zip code: 78154.

A copy of the proposed service area map is available at:

<u>City of Schertz Public Works, 10 Commercial Place, Bldg. 2, Schertz, TX. 78154; Hours 8am – 5pm Monday – Friday; Phone: (210) 619-1800</u>

A request for a public hearing must be in writing. You must state (1) your name, mailing address, and daytime telephone number; (2) the applicant's name, application number or another recognizable reference to this application; (3) the statement, "I/we request a public hearing"; (4) a brief description of how you or the persons you represent, would be adversely affected by the granting of the application for a CCN; and (5) your proposed adjustment to the application or CCN which would satisfy your concerns and cause you to withdraw your request for a hearing.

Persons who wish to intervene or comment should write the:

Public Utility Commission of Texas Central Records 1701 N. Congress, P. O. Box 13326 Austin, TX 78711-3326

If you are a landowner with a tract of land at least 25 acres or more, that is partially or wholly located within the proposed area, you may request to exclude the tract from the proposed area (or "opt out") by providing written notice to the Commission within (30) days from the date that notice was provided by the applicant. All request to opt out of the requested service area must include a scaled, general location map and a metes and bounds description of the tract of land.

Persons who meet the requirements to opt out, and wish to request this option should file the required documents with the:

Public Utility Commission of Texas Central Records 1701 N. Congress, P. O. Box 13326 Austin, TX 78711-3326

A copy of the request to opt out of the proposed area must also be sent to the applicant. Staff may request additional information regarding your request.