

Control Number: 43114



Item Number: 5

Addendum StartPage: 0

House Bill (HB) 1600 and Senate Bill (SB) 567 83rd Legislature, Regular Session, transferred the functions relating to the economic regulation of water and sewer utilities from the TCEQ to the PUC effective September 1, 2014. Buddy Garcia, Chairman Larry R. Soward, Commissioner Bryan W. Shaw, Ph.D., Commissioner Mark R. Vickery, P.G., Executive Director



RECEIVED

2014 SEP 24 AM 11: 34 TEXAS COMMISSION ON ENVIRONMENTAL QUALITY COMMISSION

Protecting Texas by Reducing and Preventing Pollution

November 7, 2008

CERTIFIED MAIL

Mr. David A. Miller, Attorney Miller Mentzer, P.C. P.O. Box 130 Palmer, Texas 75152

NOTICE OF DEFICIENCY

Application from Mountain Peak Special Utility District (SUD), Certificate of Convenience Re: and Necessity (CCN) No. 10908, to Transfer a Portion of CCN No. 11706 from the City of Midlothian and to Decertify a Portion of CCN No. 10908, in Ellis County; Application No. 36233-S

CN: 602721979; RN: 104424601 (transferee/Mountain Peak SUD) CN: 600488373; RN: 101403350 (transferor/City of Midlothian)

Dear Mr. Miller:

Your Sale, Transfer or Merger application for Mountain Peak SUD, received on October 30, 2008, has been assigned Application No. 36233-S, but has not been accepted for filing. Please refer to the application number in future correspondence.

Processing for the above referenced application cannot proceed and notices cannot be published or mailed until we receive maps meeting mapping requirements.

If the intent of the application is to transfer a portion of a CCN and to decertify a portion of a CCN, please, submit four (4) copies of the following map information.

- General location maps delineating the proposed service area with enough detail to A. accurately locate the proposed service area within the county.
- Maps showing only the proposed service area by: Β.
 - metes and bounds survey certified by a licensed state land surveyor or a (1)registered professional land surveyor; or
 - projectable digital data with metadata (proposed areas should be in a single (2)record and clearly labeled for each utility), or

Mr. David A. Miller, Attorney Page 2 November 7, 2008

(3) following verifiable natural and man-made landmarks; or

(4) copies of recorded plat map with metes and bounds.



Written descriptions of the proposed service area.

These items must be completed and returned to our office by **December 8, 2008**. If we do not receive the requested information by this date, your application will be returned for failure to prosecute.

If you have any questions, please contact me at 512/239-6932, or if by correspondence, include Mail Code 153 in the letterhead address.

Sincerely,

ndike

Utilities & Districts Section Water Supply Division Texas Commission on Environmental Quality

KLB/as

cc: Mr. Mike Adams, P.E., Executive Director of Engineering & Utilities, City of Midlothian

To: Administrative Reviewer Da

Date: November 3, 2008

From: Cartographer-Utilities & Districts Section

Subject: Overlap & Notice Check for Administrative Review No. <u>A-156-8 / 36233-S</u> Mountain Peak SUD(10908) to acquire a portion of City of Midlothian(11706) in Ellis county,

- 1. No new overlap of service areas exists.
- 2. An overlap:
- 3. Dual certification:
- 4. An overlap exists with the city limits of:
- 5. If this is a Sale, Transfer, or Merger, is additional area being requested?
- 7. Map submitted is digital request digital data.
- 9. Utility notice was sufficient.
- 10. Utility notice was insufficient. In addition to those systems listed in the application, they will also need to notify:

TWO MILES:


X 11. Notice: **<u>DO NOT NOTICE</u>**

X 12. Other comments: <u>Maps do not meet requirements. Please submit original and</u> <u>copies of the following. (if transferring a portion of a CCN please meet the</u> <u>following, (CCN boundaries are not features</u>) <u>digital data is available for these</u> <u>CCNs</u>)

- A. A general location map delineating the proposed service area with enough detail to accurately locate the proposed area within the county.
- B. A map showing only the proposed area by:
 - (1) Metes and bounds survey certified by a licensed state or register professional land surveyor ; or
 - (2) Projectable digital data with metadata (proposed areas should be in a single record and clearly labeled for each utility); or
 - (3) Following verifiable natural and man-made landmarks, or
 - (4) Copy of recorded plat map with metes and bounds

C. A written description of the proposed service area.

Kent Steelman



Review Number: $A - 156 - 8$
Date Application Received: 10-30-2008
Date Application Sent to Program Area: <u>11-3-20</u> 08

»--°

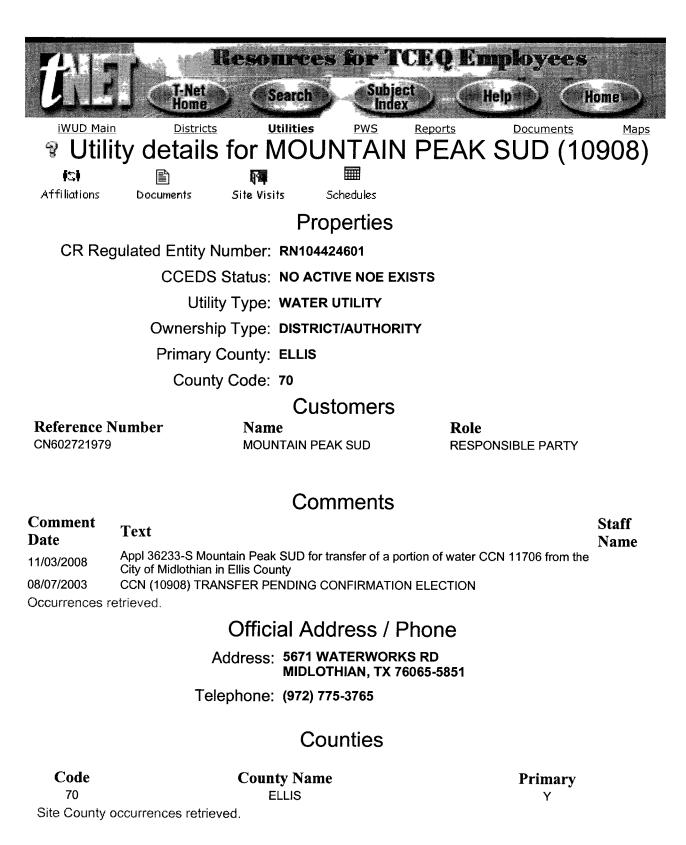
STM

Name of Utility Being Sold: City of Midlothian				
CCN Number(s): Water 1706 Sewer				
Name in WUD: City of Midlotlikan				
<u>ф</u>				
Name of Purchaser: Mountain Peak SUD				
CCN Number(s): Water 10908 Sewer				
Registration Number(s) for Purchaser: Water <u>A</u> Sewer <u>A</u>				
_				

STM Checklist

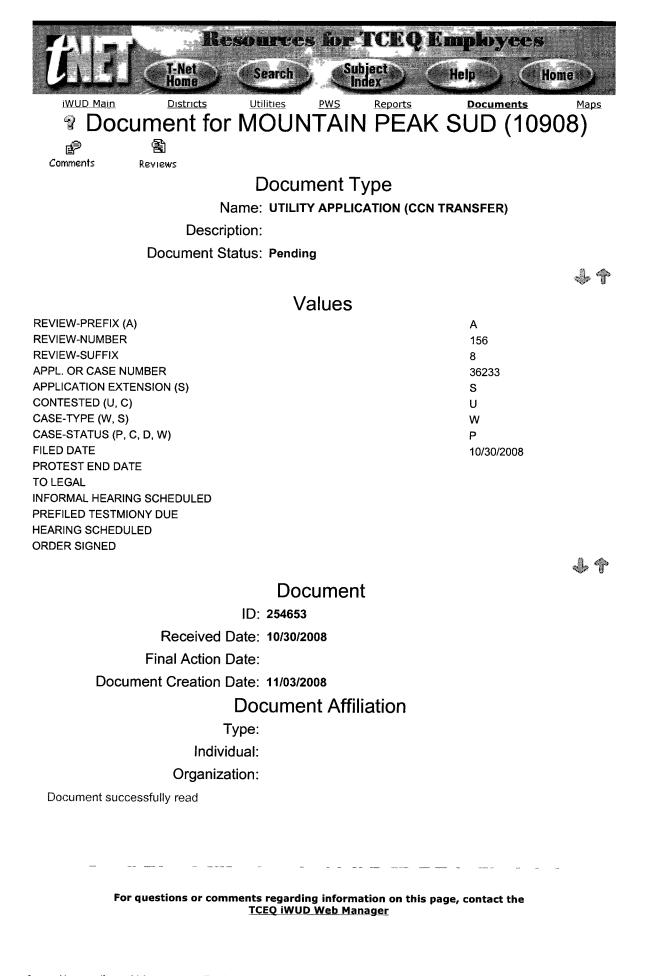
Review Number: <u>A-</u> 156- 8 Fees due (does not include Regulatory Assessment Fees) CN: 602721979/600488373 RN 104424601/101403350 Not on file in Central Registry. Needs Core Data Form. TT/ Original and three copies of completed application and all required attachments, maps and exhibits. (Item 1 on page 1 of General Information and Instructions) Proposed action and CCN numbers involved. Number of Connections: (W) М (S) >100 connections - \$50 100-200 connections - \$100 201-500 connections - \$200 <500 connections - \$500 Additional Filing Fee of \$100 if system being sold or acquired does NOT have a CCN. (Item 6 on page 2 of General Information and Instructions) (ity ot Seller/Purchaser name on application: Maintain Peak Special Utility Dist Seller/Purchase name in WUD:



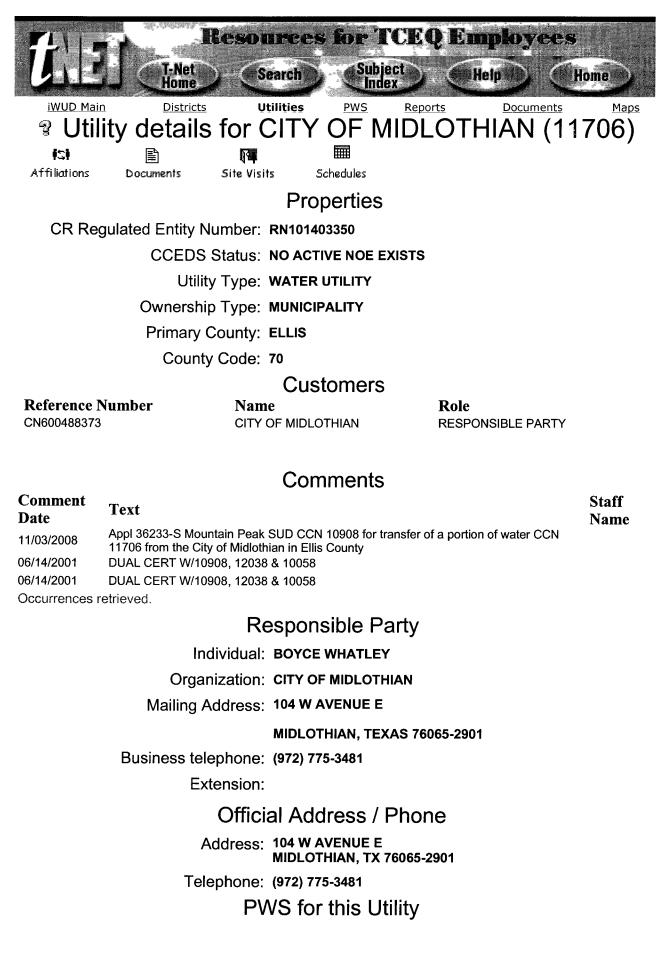


Activity

Activity Status: ACTIVE Activity Date: 10/30/2008







http://agmt/iwud/util/index.cfm?fuseaction=DetailUtility&ID=15538

PWS Name	PWS ID	Status	District(Number)
CITY OF MIDLOTHIAN	0700005	A	
Water System occurrences retrieved.			

Counties

Code	County Name	Primary
57	DALLAS	N
70	ELLIS	Y
126	JOHNSON	Ν
Site County occur	rences retrieved.	

Activity

Activity Status: ACTIVE End Date: 12/31/9999

> Run Utility Cases Report Run Utility Summary Report

Utility successfully retrieved.

For questions or comments regarding information on this page, contact the TCEQ iWUD Web Manager