

Control Number: 42958



Item Number: 28

Addendum StartPage: 0

PUC DOCKET NO. 42958

APPLICATION OF AQUA UTILITIES, INC. AND AQUA TEXAS, INC. FOR SALE, TRANSFER, OR MERGER OF FACILITIES AND TO AMEND CERTIFICATES OF CONVENIENCE AND NECESSITY IN CHAMBERS, JEFFERSON AND LIBERTY COUNTIES (GRAY UTILITY SERVICE WATER SYSTEM: 37043 S)	<i>\$</i>	PUBLIC UTILITY COMMISSION I PUBLIC UTILITY COMMISSION OF TEXASIG CLERK
SERVICE WATER SYSTEM; 37943-S)	§	

AQUA TEXAS' SUPPLEMENTAL RESPONSE TO ORDER NO. 11

TO THE HONORABLE ADMINISTRATIVE LAW JUDGE:

COME NOW, Aqua Utilities, Inc. and Aqua Texas, Inc. d/b/a Aqua Texas ("Aqua Texas" or "Applicants") and file this Supplemental Response to Order No. 11 Fourth Notice Finding Application Incomplete and Deficient. In support thereof, Aqua Texas would show the following.

I. BACKGROUND

On June 4, 2014, Aqua Texas filed a Sale, Transfer, or Merger ("STM") application with the Texas Commission on Environmental Quality ("TCEQ") to transfer certain certificated water service areas and assets from Aqua Utilities, Inc. to Aqua Texas, Inc. as part of a reorganization effort. Aqua Texas used maps prepared by TCEQ with its application submission with the permission of TCEQ Staff. Since the September 1, 2014 transfer of CCN jurisdiction to the Commission, Aqua Texas has been working with Commission Staff to provide acceptable maps and service area descriptions for the Application. The latest effort was in response to Order No. 11 in which Aqua Texas was instructed to cure certain deficiencies identified by Commission Staff on July 17, 2015. On July 23, 2015, Aqua Texas filed its response to Order No. 11. However, on August 11, 2015, Aqua Texas was informed Staff identified additional deficiencies. In an effort to finally achieve a Staff recommendation for acceptance by Staff's next deadline, Aqua Texas hereby files this supplemental response with supplemental application information to cure the newly identified deficiencies.

II. SUPPLEMENTAL APPLICATION INFORMATION PROVIDED

In response to Commission Staff's last filed recommendation, Aqua Texas created revised maps which were attached to its Response to Order No. 11. Those maps have been further revised

to conform to directions received during an August 11, 2015 teleconference with Commission Staff in which certain additional minor map deficiencies were identified. The requested revisions include labeling each tract on certain maps with CCN numbers, and adjusting one of the maps to have all certificated areas for Aqua Texas' Gray Utility Service Water System wholly on one map. Maps incorporating Staff's requested additional revisions are attached hereto as **Exhibit A**.

III. CONCLUSION

Aqua Texas respectfully requests, upon confirmation by Commission Staff, that the ALJ issue an order finding the application administratively complete and directing Commission Staff to continue application processing. If for any reason Commission Staff does not view the attachments as sufficient for application acceptance, Aqua Texas respectfully requests that it be notified immediately and provided an opportunity to cure any remaining deficiencies that are identified.

Respectfully submitted,

THE TERRILL FIRM, P.C.

Paul M. Terrill III

State Bar No. 00785094

Geoffrey P. Kirshbaum

State Bar No. 24029665

810 West 10th Street

Austin, Texas 78701 Tel: (512) 474-9100

Fax: (512) 474-9888

ATTORNEYS FOR AQUA UTILITIES, INC. AND AQUA TEXAS, INC. D/B/A AQUA TEXAS

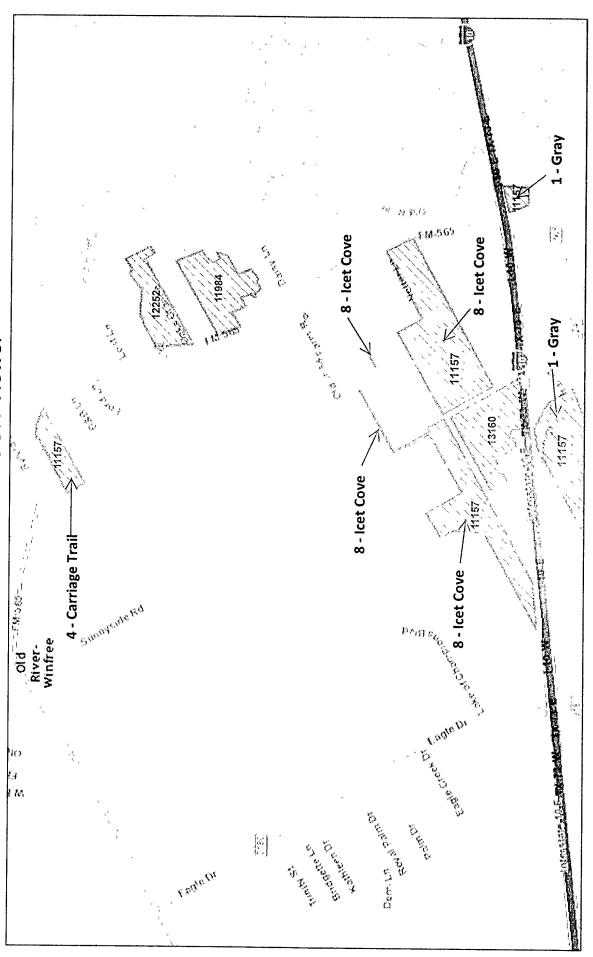
I Kerohham

CERTIFICATE OF SERVICE

I certify that a copy of this document will be served on all parties of record on August 12, 2015 in accordance with P.U.C. Procedural Rule 22.74.


Geoffrey P. Kirshbaum

Water and Sewer CCN Viewer PUC Docket No. 42958

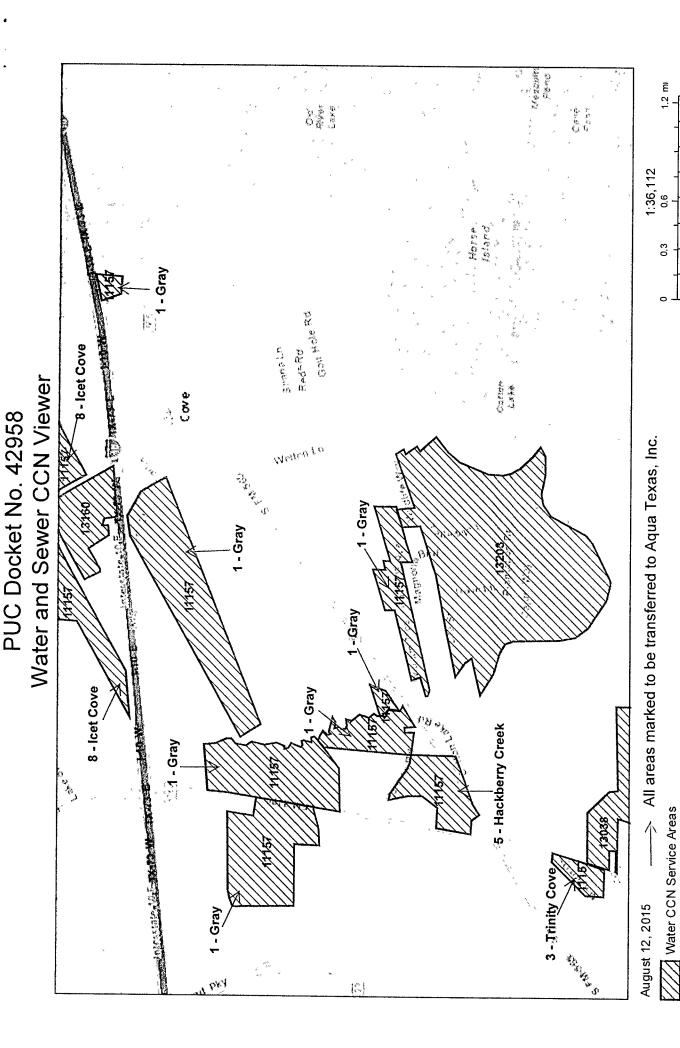


→ All areas marked to be transferred to Aqua Texas, Inc. Water CCN Service Areas August 12, 2015

Proposed Water Service Area in Liberty and Chambers Counties - Transfer from 11157 to 13203



Sources Esri, HERE, DeLorme, USGS, Intermap, increment P Corp., NRCAN, Esri Japan, METI, Esri Chna (Hong Kong), Esri (Thailand),



Proposed Water Service Area in Liberty and Chambers Counties -

Sources Esri, HERE, DeLorma, USGS, Intermap, increment P Corp NRCAN, Esri Japan, METI, Esri Chna (Hong Kong), Esri (Thailand),

Froposed water Service Area in Liberty and Transfer from 11157 to 13203

OVERSIZED DOCUMENTS

MAPS

TO VIEW OVERSIZED DOCUMENTS PLEASE GO TO CENTRAL RECORDS

512-936-7180